A compendium of California's threatened and endangered species for sustainable groundwater management

August 2019













Cover Page Photo Credits

Desert tortoise: [©]California Department of Fish and Wildlife Amargosa vole: [©]Don Preisler, University of California Davis Chinook salmon: [©]Jeffrey Rich, The Nature Conservancy

Bald eagle: © Jack Mills, The Nature Conservancy

Recommended Citation

Rohde MM, Seapy B, Rogers R, Castañeda X, editors. 2019. Critical Species LookBook: A compendium of California's threatened and endangered species for sustainable groundwater management. The Nature Conservancy, San Francisco, California.

Main Authors

Xerónimo Castañeda Audubon

Rick Rogers NOAA's National Marine Fisheries Service

Melissa M. Rohde The Nature Conservancy

Briana Seapy California Department of Fish and Wildlife

Contributing Authors

Scott Butterfield The Nature Conservancy

Jennifer Carah The Nature Conservancy

Laura Cockrell California Department of Fish and Wildlife

Sarah Farnsworth
University of California, Davis
Sasha Gennet
The Nature Conservancy
Rene Gonzalez
University of California, Davis
Kelsey Haydon
University of California, Davis

Kassidy Heckman University of California, Davis Chi-Hai Kalita University of California, Davis

Kirk Klausmeyer The Nature Conservancy

Sophie Parker The Nature Conservancy

Reviewers

Daniel Applebee California Department of Fish and Wildlife

Christina Babbitt Environmental Defense Fund
Carie Battistone California Department of Fish and Wildlife

Keith Babcock Dudek

Laureen Barthman-Thompson California Department of Fish and Wildlife

Dan Blankenship California Department of Fish and Wildlife

Christian Braudrick Stillwater Sciences

Shawnlei Breeding Audubon

Nick Buckmaster California Department of Fish and Wildlife

Stephanie Castle

Kendra Chan

U.S. Fish and Wildlife Service

Lena Chang

U.S. Fish and Wildlife Service

U.S. Fish and Wildlife Service

U.S. Fish and Wildlife Service

Deana Clifford California Department of Fish and Wildlife

Neil Clipperton California Department of Fish and Wildlife

Janene Colby California Department of Fish and Wildlife

Courtney Conway University of Idaho

Chris Dellith U.S. Fish and Wildlife Service

Paul Divine California Department of Fish and Wildlife
Katherine Dlubac State Water Resources Control Board
Ben Ewing California Department of Fish and Wildlife

Danielle Fagre U.S. Fish and Wildlife Service

Kim Fitts BioConsultant

Janet Foley University of California, Davis
Joanna Gibson California Department of Fish and Wildlife

Jeanette K. Howard

Andrea Jones

Michelle Gilroy California Department of Fish and Wildlife

Greg Golet The Nature Conservancy
Rick Golightly Humboldt State University
Colleen Grant U.S. Fish and Wildlife Service

Marcia Grefsrud California Department of Fish and Wildlife Dave Hacker California Department of Fish and Wildlife

Robert Hawkins California Department of Fish and Wildlife Rachel Henry U.S. Fish and Wildlife Service

Tim Hovey California Department of Fish and Wildlife

The Nature Conservancy

Adam Hutchins California Department of Fish and Wildlife

Audubon

Rebecca Jones California Department of Fish and Wildlife

Terris Kasteen California Department of Fish and Wildlife

Sharon Keeney California Department of Fish and Wildlife

AJ Keith Stillwater Sciences

Charles Land California Department of Fish and Wildlife Dave Lentz California Department of Fish and Wildlife

Sally Liu The Nature Conservancy

Jenny Marek
Jacob Martin
U.S. Fish and Wildlife Service
U.S. Fish and Wildlife Service
U.S. Fish and Wildlife Service
The Nature Conservancy
U.S. Fish and Wildlife Service

Eric Morrissette U.S. Fish and Wildlife Service

John O'Brien California Department of Fish and Wildlife

Reagen O'Leary California Department of Fish and Wildlife

Bruce Orr Stillwater Sciences

Scott Osborn California Department of Fish and Wildlife

Laura Patterson California Department of Fish and Wildlife

Steve Parmenter California Department of Fish and Wildlife Heather Pert California Department of Fish and Wildlife

Sierra Ryan Santa Cruz Mid-County GSA

Mark Schwartz University of California, Davis

Karen Sinclair U.S. Fish and Wildlife Service

Steven Slater California Department of Fish and Wildlife
Bob Stafford California Department of Fish and Wildlife
Thomas Stephenson California Department of Fish and Wildlife

Chris Stermer California Department of Fish and Wildlife Khara Strum Audubon

Vashti Supplee Audubon

Natalie Stork State Water Resources Control Board Erin Tennant California Department of Fish and Wildlife

Nathan Van Schmidt University of California, Santa Cruz

Debra Shier San Diego Zoo

William Somer California Department of Fish and Wildlife David Vigil California Department of Fish and Wildlife

Raphaela Ware U.S. Fish and Wildlife Service

Emily Wells

U.S. Fish and Wildlife Service

Dou Yang

U.S. Fish and Wildlife Service

Richard Zembal Orange County Water District

Table of Contents

| Abbreviations and Acronyms | | |
|---|----|--|
| Units of Measurement | 9 | |
| Overview | 11 | |
| Objectives and Approach | 13 | |
| SGMA and the Environment | 17 | |
| Species Selection | 19 | |
| How to Use This Compendium Under SGMA | 22 | |
| Use and Limitations | | |
| References | 26 | |
| The LookBook | 27 | |
| Amphibians & Reptiles | 28 | |
| A-1 Alameda Whipsnake | 29 | |
| A-2 Arroyo Toad | 31 | |
| A-3 Barefoot Gecko | 33 | |
| A-4 Black Toad | 35 | |
| A-5 Blunt-Nosed Leopard Lizard | | |
| A-6 California Red-Legged Frog | 39 | |
| A-7 California Tiger Salamander | 41 | |
| A-8 Coachella Valley Fringe-Toed Lizard | | |
| A-9 Desert Tortoise | | |
| A-10 Giant Garter Snake | | |
| A-11 Kern Canyon Slender Salamander | | |
| A-12 San Francisco Garter Snake | | |
| A-13 Santa Cruz Long-Toed Salamander | | |
| A-14 Sierra Nevada Yellow-Legged Frog | | |
| A-15 Southern Mountain Yellow-Legged Frog | | |
| A-16 Southern Rubber Boa | | |
| A-17 Tehachapi Slender Salamander | | |
| A-18 Yosemite Toad | 63 | |
| Birds | | |
| B-1 Arizona Bell's Vireo | | |
| B-2 Bald Eagle | | |
| B-3 Bank Swallow | 70 | |

| | B-4 Belding's Savannah Sparrow | 72 |
|-----|---|-----|
| | B-5 California Black Rail | 74 |
| | B-6 California Condor | 76 |
| | B-7 California Least Tern | 78 |
| | B-8 California Ridgway's Rail | 80 |
| | B-9 Coastal California Gnatcatcher | 82 |
| | B-10 Elf Owl | 84 |
| | B-11 Gila Woodpecker | 86 |
| | B-12 Gilded Flicker | 88 |
| | B-13 Great Gray Owl | 90 |
| | B-14 Greater Sandhill Crane | 92 |
| | B-15 Least Bell's Vireo | 94 |
| | B-16 Light-Footed Ridgway's Rail | 96 |
| | B-17 Marbled Murrelet | 98 |
| | B-18 Southwestern Willow Flycatcher | 100 |
| | B-19 Swainson's Hawk | 102 |
| | B-20 Tricolored Blackbird | 104 |
| | B-21 Western Snowy Plover | 106 |
| | B-22 Western Yellow-Billed Cuckoo | 108 |
| | B-23 Yuma Ridgway's Rail | 110 |
| | | |
| ish | h | 112 |
| | F-1 Chinook Salmon | 113 |
| | F-2 Clear Lake Hitch | |
| | F-3 Coho Salmon | |
| | F-4 Colorado Pikeminnow | |
| | F-5 Cottonball Marsh Pupfish | |
| | F-6 Delta Smelt | |
| | F-7 Desert Pupfish | |
| | F-8 Eulachon | |
| | F-9 Green Sturgeon | |
| | F-10 Lahontan Cutthroat Trout | |
| | F-11 Longfin Smelt | |
| | F-12 Lost River Sucker | |
| | F-13 Modoc Sucker | |
| | F-14 Mohave Tui Chub | |
| | F-15 Owens Pupfish | |
| | F-16 Owens Tui Chub | |
| | F-17 Paiute Cutthroat Trout | |
| | F-18 Razorback Sucker | |
| | F-19 Rough Sculpin | |
| | F-20 Santa Ana Sucker | |
| | F-21 Shortnose Sucker | |
| | F-22 Steelhead | |
| | F-23 Tidewater Goby | |
| | F-24 Unarmored Threespine Stickleback | |

| Mammals | 162 |
|---|-----|
| M-1 Amargosa Vole | 163 |
| M-2 Buena Vista Lake Ornate Shrew | 165 |
| M-3 Fresno Kangaroo Rat | 167 |
| M-4 Giant Kangaroo Rat | 169 |
| M-5 Mohave Ground Squirrel | 171 |
| M-6 Morro Bay Kangaroo Rat | 173 |
| M-7 Nelson's Antelope Squirrel | 175 |
| M-8 Pacific Pocket Mouse | 177 |
| M-9 Peninsular Bighorn Sheep | 179 |
| M-10 Point Arena Mountain Beaver | 181 |
| M-11 Riparian (San Joaquin Valley) Woodrat | 183 |
| M-12 Riparian Brush Rabbit | 185 |
| M-13 Saltmarsh Harvest Mouse | 187 |
| M-14 San Bernardino Kangaroo Rat | 189 |
| M-15 San Joaquin Kit Fox | 191 |
| M-16 Sierra Nevada Bighorn Sheep | 193 |
| M-17 Sierra Nevada Red Fox | 195 |
| M-18 Stephens' Kangaroo Rat | 197 |
| M-19 Tipton Kangaroo Rat | 199 |
| Appendix I. Other Threatened or Endangered Species Relevant to SGMA | 201 |
| Annendix II. Species of Special Concern | 209 |

Abbreviations and Acronyms

CNDDB California Natural Diversity Database
CCR California Code of Regulations

CESA California Endangered Species Act of 1970

DFW California Department of Fish and Wildlife (formerly, California Department of Fish

and Game)

DO dissolved oxygen

DPR California Department of Pesticide Regulation
DWR California Department of Water Resources
ESA United States Endangered Species Act of 1973

ESU Evolutionarily Significant Unit
GDE Groundwater Dependent Ecosystem
GSA Groundwater Sustainability Agency
GSP Groundwater Sustainability Plan

NC Dataset Natural Communities Commonly Associated with Groundwater Dataset

NDVI Normalized Difference Vegetation Index

NGO Non-Governmental Organization

NMFS National Marine Fisheries Service (NOAA Fisheries)
NOAA National Oceanic and Atmospheric Administration

NPS National Park Service

SGMA Sustainable Groundwater Management Act

sp. species (singular)spp. species (plural)ssp. subspecies

TNC The Nature Conservancy

USBR United States Bureau of Reclamation
USDA United States Department of Agriculture
USEPA United States Environmental Protection Agency

USFS United States Forest Service
USFWS United States Fish and Wildlife Service

var. variety

Units of Measurement

°C degrees Celsius cubic feet per second

cm centimeter

°F degrees Fahrenheit fps feet per second

ft feet
ha hectare
in inches
m meters

m² square meters m/sec meters per second mg/L milligrams per liter

mi mile(s)

NTU nephelometric turbidity units

ppm parts per million

| ppt | parts per thousand | |
|-------|----------------------|--|
| μg/L | micrograms per liter | |
| μS/cm | microSiemens | |

Overview

California is considered one of the world's top 25 biodiversity hotspots (Myers et al. 2000), containing more species of plants and animals than the rest of the United States and Canada combined (Calsbeek et al. 2003). For more than 200 years, California's natural ecosystems have been converted to other land uses, largely agricultural and urban. This landscape modification, in combination with massive hydrologic alterations (e.g., dams, surface water diversions, and groundwater pumping), has resulted in a ~95 percent reduction in the historical extent of California's aquatic and wetland habitats (Warner & Hendrix 1984; Moyle & Williams 1990; Moyle & Leidy 1992; Seavy et al. 2009).

Subsequently, >90 percent of all native freshwater species—particularly fish, amphibians, reptiles, and mollusks—endemic to California are vulnerable to extinction (Moyle et al. 2011; Moyle et al. 2013; Howard et al. 2015) within the next 100 years. To prevent this from happening, resource management must be adapted to address these landscape-scale changes and the negative effects of climate change.



Habitats ranging from mountains to deserts rely on groundwater resources, especially during the dry summer months.

Groundwater is critical for California's natural ecosystems, from plants and animals found in mountain and desert springs to those living in coastal wetlands. During dry summers and droughts, groundwater sustains streams, springs, and seeps and provides plant roots with a reliable water source when surface water is limited or inaccessible. These groundwater dependent ecosystems (GDEs) — which include species and ecological communities that rely on groundwater for some or all of their water requirements — are important beneficial users¹ of groundwater within California's 517 alluvial basins. If the connection between these ecosystems and groundwater is lost as a result of drought or unsustainable pumping practices, then streams, wetlands, and springs can be depleted. Vulnerable species that lose access to groundwater are put at great risk and may even become extinct.

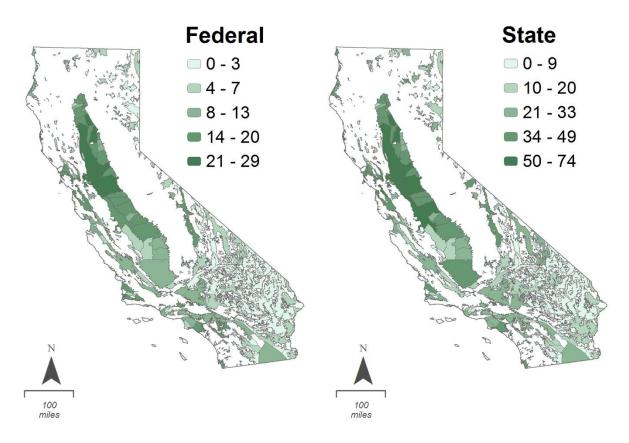


Figure 1. Number of threatened or endangered species in each of California's groundwater basins that are federally and state listed²

¹ GDEs are widely considered to be "beneficial uses" of groundwater. The GSP Regulations Definitions (23 CCR §351) adopt, by reference, the definitions of Bulletin 118, 2003. Bulletin 118, 2003, definitions are contained in the Glossary on page 215 and "beneficial use" is specifically defined as "one of many ways that water can be used either directly by people or for their overall benefit. The State Water Resources Control Board recognizes 23 types of beneficial use with water quality criteria for those uses established by the Regional Water Quality Control Boards." There are 23 beneficial use designations specified in Appendix E of Bulletin 118, 2003, on pages 239–240, including nine designations that fall within the GSP Regulations definition of GDEs.


² Data Source: California Freshwater Species Database

Objectives and Approach

This Critical Species LookBook is a compendium of 84 state and federally listed species that are likely to be affected by groundwater management and merit consideration by Groundwater Sustainability Agencies (GSAs) under the Sustainable Groundwater Management Act (SGMA). The main goal of this document is to synthesize the best available groundwater-relevant information for each species to ensure that their water needs are adequately considered when developing Groundwater Sustainability Plans (GSPs).

Under SGMA, conservation biologists and water resource managers will need to overcome professional knowledge barriers to sustainably manage California's water. This document is intended to help facilitate two-way communication by:

- 1) providing information about listed species found in groundwater basins for GSAs and their consultants to consider when developing GSPs, and
- 2) motivating academic researchers, non-governmental organizations (NGOs), and government resource agencies to expand research and monitoring of groundwater-reliant listed species.



Coast redwood forests are an example of groundwater-dependent vegetation type that provides important habitat for critical species such as California condors and marbled murrelets.

This document was developed with expert opinion and review from more than 90 professionals at federal and state agencies, academia, technical consultancy firms, NGOs, and local water agencies with either an expertise in a particular species or in water management.

Each critical species featured within this compendium contains an entry with the following fields:

Protected Status

Indicates whether the species has either threatened or endangered status under

- the federal Endangered Species Act of 1973
 [ESA; 16 U.S.C. §1531 et seq.] (An up-to-date species list can be found here:
 (https://www.fws.gov/endangered), or
- the California Endangered Species Act of 1970 [CESA; Fish and Game Code § 2050 et seq.] (An up-to-date species list can be found here:

(https://www.dfg.ca.gov/wildlife/nongame/t e spp).

Reliance on Groundwater

Specifies whether the species has a direct or indirect reliance on groundwater (for more details see page 12), along with a one- to two-sentence description on how it is potentially reliant on this resource. Where the reliance on groundwater is poorly understood, it will state "This species has no known reliance on groundwater."

Distribution in California

A short description of which geographies the species inhabit.

Habitat

A short description of the species' habitat requirements.

Associated Vegetation

A list of plant species that provide food or habitat for the species.

Groundwater-Related Threats

A short description of how groundwater management could have a negative impact on the species (e.g., reduced instream flow and water quality due to surface water depletions in spawning areas during the late-summer months).

Hydrologic Indicators

A table with quantitative hydrologic targets is available for some species that are directly reliant on groundwater. The values in the table are likely to vary by location and are intended to serve as starting points. It is best if they are confirmed by a biological expert with local knowledge. A table with quantitative targets is not available for species that are indirectly reliant on groundwater. Instead, a short description of the hydrological indicators best suited for monitoring potential negative groundwater-related impacts on these species is included. For example, willow flycatchers, which are dependent upon Salix spp. (willow) trees for habitat, could be protected against indirect groundwater impacts by monitoring

changes in willow habitat extent/growth, and groundwater level thresholds could be set based on the those that support willow trees.


Groundwater Reliance

Plant and animal species can rely on groundwater directly or indirectly for water, nutrients, and stable temperatures. Groundwater reliance can be continuous, seasonal, or occasional (e.g., a few months out of a year), and becomes most apparent when a species loses access to groundwater long enough to display a negative response (e.g., reduced growth or reproduction, mortality).

Some species, such as those that rely on springs, may respond dramatically because springs are completely dependent upon groundwater. For other species, groundwater reliance can be more difficult to discern because a combination of water sources (e.g., groundwater, surface water, precipitation, irrigation return flow, stormwater runoff) are used simultaneously or in different seasons or life stages.

For example, when anadromous fish such as salmon return from the sea to spawn in rivers, their direct reliance on groundwater varies as they go through different life stages. At the mouth of the river, where salmon migration primarily occurs, groundwater baseflow is less critical compared to the upper reaches of the river, where juvenile rearing depends on the cool water temperatures provided by groundwater baseflow.

Because a species' water needs can be very site-specific, determining groundwater reliance locally is advised. In cases where there is no known reliance on groundwater due to data gaps, a conservative approach is advised.



Direct: Some species rely directly on groundwater for some or all of their water needs. Examples include: species inhabiting spring ecosystems (e.g., black toad), phreatophytes that rely on groundwater uptake through their roots during the dry season (e.g., willows, oaks), and anadromous fish that rely on groundwater baseflow into streams for juvenile rearing and spawning (e.g., Chinook salmon, steelhead).

Indirect: Some species rely indirectly on groundwater to support their habitat and forage requirements. Examples include riparian birds (e.g., willow flycatcher) that depend on specific groundwater-dependent vegetation (e.g., willow, cottonwood).

SGMA and the Environment

SGMA was one of the largest water reforms in California's history, empowering new local agencies, known as GSAs, to sustainably manage groundwater resources for current and future social, economic, and environmental benefits. To balance these multiple priorities, SGMA requires that all beneficial groundwater uses and users—including environmental users—be considered in the development and implementation of GSPs (Water Code § 10723.2).

The GSP Regulations³ include specific requirements to identify and consider impacts to beneficial uses and users of *groundwater*, including GDEs⁴, as well as to beneficial uses and users of *surface water*, including environmental uses of interconnected surface water⁵. GSAs must evaluate whether groundwater conditions may have adverse impacts on these beneficial uses and users, with potentially undesirable results. Under SGMA, undesirable results occur when effects of groundwater conditions throughout the basin are deemed by locals to be "significant and unreasonable."

Because sustainable groundwater management is defined under SGMA as the absence of undesirable results, avoiding significant and unreasonable effects is critical. To protect against these undesirable results, GSAs must develop sustainable management criteria, including minimum thresholds⁶ and measurable objectives⁷.

Avoiding adverse impacts to the environment and preventing undesirable results are especially important where the conservation of species and habitats within GDEs and interconnected surface waters are required by other federal and state laws⁸ (Table 1). Complying with these laws is likely to extend beyond the purview of GSAs and will require coordination with other agencies to ensure SGMA implementation does not preempt these existing laws.

³ All references to GSP Regulations relate to Title 23 of the California Code of Regulations (CCR), Division 2, Chapter 1.5, and Subchapter 2 (23 CCR § 350 et seq.), available from https://water.ca.gov/Programs/Groundwater-Management/SGMA-Groundwater-Management/Groundwater-Sustainability-Plans.

⁴ Groundwater dependent ecosystems are defined under SGMA as "ecological communities or species that depend on groundwater emerging from aquifers or on groundwater occurring near the ground surface" —23 CCR §351(m).

⁵ Interconnected surface water is defined under SGMA as "surface water that is hydraulically connected at any point by a continuous saturated zone to the underlying aquifer and the overlying surface water is not completely depleted" —23 CCR §351(o).

⁶ Minimum threshold is defined under SGMA as "a numeric value for each sustainability indicator that is used to define undesirable results" —23 CCR §351(t).

⁷ Measurable objectives are defined under SGMA as "specific, quantifiable goals for the maintenance or improvement of specified groundwater conditions that have been included in an adopted Plan to achieve the sustainability goal for the basin" — 23 CCR §351(s).

⁸ Preemption of SGMA is referenced in Water Code § 10720.3(d) and Water Code § 10720.5(b).

Table 1. Environmental Laws Relevant to SGMA⁹

| Federal | State | Local |
|--|--|--|
| The Clean Water Act | Public Trust Doctrine | |
| The Rivers and Harbors Act of 1899 | Porter-Cologne Water Quality Act | |
| The Endangered Species Act | Fish and Game Code | County and other local groundwater |
| The Comprehensive Environmental Response, Compensation and Liability Act | Surface Mining and Reclamation Act of 1975 | regulation ordinances (e.g., basin management plans, general waste discharge requirements) |
| The Fish and Wildlife Coordination Act | California Endangered Species Act | |
| The National Environmental Policy Act | California Environmental Quality Act | |



Mesquite is type of groundwater-dependent vegetation that supports a number of the critical species in California's more arid environments.

⁹ For more details, refer to the GDE Guidance Document (Rohde et al. 2018)

Species Selection

The 84 species featured in this Critical Species LookBook are species protected under federal or state law that are potentially groundwater-dependent. The final list of species was derived using a geographic information system (ArcGIS) to identify critical species (California Natural Diversity Database; CNDDB) found in ecosystems commonly associated with groundwater (Natural Communities Commonly Associated with Groundwater Dataset; NC Dataset) and freshwater species (California Freshwater Species Database) found in surface water features that may or may not be interconnected with groundwater. This document assumes that surface water systems are fed by groundwater unless otherwise known; however, the connection between groundwater and surface water needs to be determined locally.

Threatened and endangered species were selected from the combined dataset¹⁰. For simplicity, only descriptions of amphibians and reptiles, birds, fish, and mammals were included in this compendium. Appendix I provides a list of additional types of listed species that were omitted: crustaceans (Table A1), insects (Table A2), and plants (Table A3).

In addition, there may be other critical species (e.g., Species of Special Concern¹¹) that should be considered, particularly those that wholly depend on groundwater for their existence but were not included in this compendium (see Appendix II for a list). Lastly, any species that have been extirpated or are no longer threatened or endangered in California were also removed from the final list.

Data used to identify potentially groundwater-dependent protected species are described below. Since a species' reliance on groundwater can vary temporally or spatially across California's basins, groundwater reliance needs to be locally confirmed.

California Freshwater Species Database

https://www.scienceforconservation.org/products/california-freshwater-species-database

This freshwater species database of 3906 freshwater-dependent taxa historically found in California is derived from ~400 data sources that include locality observations or distribution information of mammals (n=6), fish (n=130), birds (n=105), herpetofauna (n=62), invertebrates (n=2777), and vascular plants (n=826). These are species that depend on freshwater for at least one stage of their life history. For more details on the methods used to compile the California Freshwater Species Database, refer to Howard et al. 2015.

California Natural Diversity Database (CNDDB)

https://www.wildlife.ca.gov/data/cnddb

¹⁰ All duplicates were removed. Most duplications occurred because the California Freshwater Species Database included data from the CNDDB.

¹¹ The DFW maintains a list and account for Species of Special Concern online. Available from https://www.wildlife.ca.gov/Conservation/SSC.

The CNDDB is an inventory of the status and locations of rare plants and animals in California. Species data used in this LookBook are from the January 2018 CNDDB database. Subscribers

can download CNDDB spatial data as a shapefile or access it via the BIOS Data Viewer at https://www.wildlife.ca.gov/Data/CNDDB/Maps-and-Data.

Natural Communities Commonly Associated with Groundwater Dataset (NC Dataset)

https://gis.water.ca.gov/app/NCDatasetViewer/

The NC Dataset is a compilation of 48 publicly available state and federal agency datasets that map 98,275 vegetation, wetlands, springs, and seeps commonly associated with groundwater in California's basins¹².

Groundwater Basins (2016)

https://sgma.water.ca.gov/webgis/?appid=SGMADataViewer

California's 517 groundwater basins are delineated for alluvial aquifers and are officially described in Bulletin 118¹³.



¹² For more details on the mapping methods, refer to Klausmeyer K, Howard J, Keeler-Wolf T, Davis-Fadtke K, Hull R, Lyons A. 2018. Mapping indicators of groundwater dependent ecosystems in California: Methods report. San Francisco, California. Available from https://groundwaterresourcehub.org/public/uploads/pdfs/iGDE_data_paper_20180423.pdf.

August 2019 20

_

¹³ Bulletin 118 is available from https://water.ca.gov/Programs/Groundwater-Management/Bulletin-118.

Both adult spawners as well as juvenile Chinook salmon rely on groundwater-fed streams to provide the water quality, temperature, and volume they need to survive and breed.

How to Use This Compendium Under SGMA

Avoiding significant and unreasonable adverse effects on environmental beneficial users of groundwater and surface water under SGMA, especially those protected under other federal and state laws, depends on the following:

- Identifying and mapping areas within a basin where groundwater supports interconnected surface waters;
- Identifying and mapping species and habitat areas that are environmental beneficial users of groundwater or interconnected surface water in the basin;
- Determining what groundwater conditions are necessary to prevent adverse effects on environmental beneficial users of groundwater or interconnected surface water in the basin;
- Determining how historical, current, and future groundwater conditions differ from the groundwater conditions environmental beneficial users of groundwater or surface water require; and
- Identifying which indicators can be incorporated into monitoring networks to track whether environmental beneficial users are experiencing adverse effects due to groundwater conditions.

Consistent with SGMA's emphasis on local control, this document is designed to inform local planning and decision-making. The following couple steps, and the information contained within this compendium, provide the best available information on how GSAs can meet SGMA requirements, or even go beyond the actions required by SGMA to sustain and improve groundwater conditions for legally protected species.

Step 1. Determine which freshwater species in the California Freshwater Species Database are in your basin.

Visit The Nature Conservancy's website www.GroundwaterResourceHub.org to find a list of freshwater species for each groundwater basin that are reliant on either surface water, groundwater, or both. Determine which of those species are legally protected and included in this compendium. Find the locations of those listed species within the basin by accessing or downloading CNDDB spatial data via the BIOS Data Viewer: https://apps.wildlife.ca.gov/bios/.

Step 2. Incorporate listed species information into GSPs.

Table 2 provides specific information on how to consider listed species in GSPs. Other tools and datasets that may be useful in considering legally protected species include:

- NC Dataset: https://gis.water.ca.gov/app/NCDatasetViewer/
 Some of the vegetation associated with a critical species may be dependent on groundwater and mapped in the NC dataset. Refer to this dataset to evaluate where associated vegetation overlaps with critical species locations.
- Plant Rooting Depth Database: https://groundwaterresourcehub.org/gde-tools/gde-rooting-depths-database-for-gdes/

Rooting-depth information for most groundwater-dependent vegetation species can be found on TNC's Rooting Depth Database. This information can provide a preliminary indication of the groundwater levels that may be necessary to protect vegetation associated with a listed species' habitat, but needs to be used with care, since rooting-depth data are site-specific.

GDE Pulse: https://gde.codefornature.org/

GDE Pulse is a free, online tool that allows users to assess changes in vegetation growth and moisture content. It provides 35 years of satellite imagery from NASA's Landsat mission for every NC Dataset polygon, local precipitation data, and depth to groundwater measurements from nearby shallow monitoring wells for every NC dataset polygon.

Numerical Groundwater and Surface Water Models

Determine what groundwater levels and gradients are necessary to prevent adverse impacts on legally protected species by inputting measurable hydrological condition targets—such as stream flow requirements along a particular reach, or groundwater levels for associated vegetated areas—into the basin's numerical groundwater model. When establishing sustainable management criteria in the basin, minimum thresholds should consider which groundwater conditions are necessary to prevent adverse impacts on environmental beneficial users, especially those with additional legal protections. Depending on the sustainability goal(s) for the basin, measurable objectives can be established to recover pre-SGMA groundwater conditions that mitigate or restore habitat for protected species.

Table 2. Incorporating listed species, and other species of concern, into Groundwater Sustainability Plans

| GSP Outline ¹⁴ | GSP Regulations ³ | What to include? | |
|---|---|---|--|
| 2.1.5 Notice & Communications | 23 CCR §354.10 | When describing beneficial users of groundwater, explicitly specify which listed species (and others such as Species of Special Concern ¹⁰) are present in the basin. | |
| 2.2.2 Current & Historical Groundwater Conditions | 23 CCR §354.16(g) | When identifying groundwater-dependent ecosystems within the basin, specify whether listed species are present in mapped groundwater-dependent ecosystem areas. When identifying interconnected surface water systems within the basin, specify whether listed species are present in mapped interconnected surface water areas. | |
| 3.3 Minimum Thresholds | 23 CCR §354.28 | Determine what groundwater conditions are necessary to prevent adverse impacts to legally protected species. Describe any differences between the selected minimum thresholds and the state, federal, or local standards relevant to the listed species and their habitats residing in GDEs or aquatic ecosystems dependent on interconnected surface waters. | |
| 3.4 Undesirable Results | 23 CCR §354.26 | Evaluate how the mapped location of listed species in the basin and the measurable hydrological conditions they require relate to groundwater conditions: • Incorporate measurable hydrological conditions into the basin's groundwater models to determine the groundwater levels or water quality conditions that are required to meet the species' needs. • Consult with biological experts by contacting regional staff from state and federal resource agencies or NGOs. | |
| 3.5 Monitoring Network | 23 CCR §354.34(b)(2) & 23 CCR §354.34(c)(6)(D) | Identify appropriate biological and hydrological data that can identify and monitor adverse impacts to listed species dependent on groundwater or surface water. | |
| | 23 CCR §354.34(f)(3) & 23 CCR §354.38(e)(3) | Adjust monitoring frequency and density to provide adequate levels of detail about site-specific surface water and groundwater conditions to assess the effectiveness of management actions of preventing adverse impacts to listed species. | |
| 4.0 Projects and Management Actions | 23 CCR §354.44(b)(6) | If projects or management actions rely on water from outside the agency's jurisdiction, an explanation of the source and reliability of that water should also discuss any listed species that are directly linked to it. | |

¹⁴ In reference to DWR's GSP annotated outline guidance document, available at: https://water.ca.gov/LegacyFiles/groundwater/sgm/pdfs/GD_GSP_Outline_Final_2016-12-23.pdf

Use and Limitations

This document is neither dispensing legal advice nor warranting any outcome that could result from the use of information in this document. The use of this information does not guarantee approval of a GSP or compliance with SGMA, both of which will be determined by the California Department of Water Resources (DWR) and the State Water Resources Control Board.

All references to SGMA relate to California Water Code sections in Division 6, Part 2.74. All references to GSP Regulations relate to Title 23 of the California Code of Regulations (CCR), Division 2, Chapter 1.5, and Subchapter 2 (23 CCR § 350 et seq.).

This document is not a substitute for SGMA, GSP Regulations, or DWR's Best Management Practices and Guidance Documents¹⁵, but rather, is designed to complement these resources. The information contained here represents the best available science on legally protected species likely to be reliant on groundwater in California at the time of publication. This document is best used with the assistance of biological experts, since the functional range of habitat conditions for species may be site- and species-specific and thus may vary by groundwater basin. Sustainable groundwater criteria that meet the needs of listed species should be developed through deliberations among the GSA and federal, state, and biological experts.

Please contact the following agencies for help with reaching an expert in your local area:

Audubon California

Working Lands Program workinglandsCA@audubon.org

California Department of Fish and Wildlife

Groundwater Program groundwater@wildlife.ca.gov

NOAA Fisheries

Rick Rogers

rick.rogers@noaa.gov

The Nature Conservancy

California Water Program

https://groundwaterresourcehub.org/contact-us

¹⁵ DWR's best management practices and guidance documents are available from https://www.water.ca.gov/Programs/Groundwater-Management.

References

Calsbeek R, Thompson JN, Richardson JE. 2003. Patterns of molecular evolution and diversification in a biodiversity hotspot: The California Floristic Province. Molecular Ecology **12**:1021–1029.

Howard JK, Klausmeyer, KR, Fesenmyer KA, Furnish J, Gardali T, Grantham T, et al. 2015. Patterns of freshwater species richness, endemism, and vulnerability in California. PLoS ONE, 10(7): e0130710. doi: 10.137/journal.pone.0130710.

Moyle PB, Williams JE. 1990. Biodiversity loss in the temperate zone: Decline of the native fish fauna of California. Conservation Biology **4**:275–284.

Moyle PB, Leidy RA. 1992. Loss of biodiversity in aquatic ecosystems: Evidence from fish faunas. Pages 127–169 in Fiedler PL, Jain SK, editors. Conservation biology. Springer, Boston, Massachusetts.

Moyle PB, Katz JVE, Quiñones RM. 2011. Rapid decline of California's native inland fishes: a status assessment. Biological Conservation, **144**(10): 2414-2423.

Moyle PB, Kiernan JD, Crain PK, Quiñones RM. 2013. Climate change vulnerability of native and alien freshwater fishes of California: a systematic assessment approach. PLoS ONE, **8**(5): e63883. doi: 10.1371/journal.pone.0063883.

Myers N, Mittermeier RA, Mittermeier CG, da Fonseca GAB, Kent J. 2000. Biodiversity hotspots for conservation priorities. Nature **403**:853–858.

Rohde MM, Matsumoto S, Howard J, Liu S, Riege L, Remson EJ. 2018. Groundwater dependent ecosystems under the sustainable groundwater management act: guidance for preparing groundwater sustainability plans. The Nature Conservancy, San Francisco, California. Available from https://groundwaterresourcehub.org/gde-tools/gsp-guidance-document.

Seavy NE, Gardali T, Golet GH, Griggs FT, Howell CA, Kelsey R, Small SL, Viers JH, Weigand JF. 2009. Why climate change makes riparian restoration more important than ever: Recommendations for practice and research. Ecological Restoration **27**:330–338.

Warner RE, Hendrix KM. 1984. California riparian systems: Ecology, conservation, and productive management. University of California Press, Berkeley.

The LookBook



Amphibians & Reptiles

A-1 | Alameda Whipsnake

Masticophis lateralis euryxanthus

Protected Status

| Federal | State |
|------------|------------|
| Threatened | Threatened |

© Bill Stagnaro

Reliance on Groundwater

Indirect. Alameda whipsnakes rely on native, groundwater-dependent vegetation (e.g.,

Quercus spp.), which they climb into when threatened or pursued by predators.

Distribution in California

The Alameda whipsnake currently inhabits the inner Coast Range primarily in Contra Costa and Alameda Counties, with additional occurrence records from San Joaquin and Santa Clara Counties. The current distribution of this subspecies has been reduced to five separate areas with little or no interchange among them due to habitat loss, alteration, and fragmentation: 1. Sobrante Ridge, Tilden/Wildcat Regional Parks to the Briones Hills, in Contra Costa County (Tilden-Briones population). 2. Oakland Hills, Anthony Chabot area to Las Trampas Ridge, in Contra Costa County (Oakland-Las Trampas population). 3. Hayward Hills, Palomares area to Pleasanton Ridge, in Alameda County (Hayward Pleasanton Ridge population). 4. Mount Diablo vicinity and the Black Hills, in Contra Costa County (Mount Diablo-Black Hills population). 5. Wauhab Ridge, Del Valle area to the Cedar Mountain Ridge, in Alameda County (Sunol-Cedar Mountain population).

Habitat

Alameda whipsnakes use rock outcroppings, stream channels, grasslands, and oak savanna areas; however, they are typically found in chaparral, northern coastal sage scrub, and coastal sage. Recent telemetry data indicate that, although home ranges of Alameda whipsnakes are centered on shrub communities, they have been tracked farther than 500 ft (142 m) into adjacent habitats, including grassland, oak savanna, and occasionally oak-bay woodland.

Associated Vegetation

This species is associated with coastal sage scrub, chaparral, northern coastal scrub, grasslands, oak savanna, and oak-bay woodlands.

Groundwater-Related Threats

The primary threat to these snakes is habitat loss, fragmentation, and degradation due to groundwater conditions that contribute to the loss of native vegetation or its conversion to *Eucalyptus* and other non-native chaparral and shrub communities that do not provide Alameda whipsnake habitat.

Hydrologic Indicators

This species relies on vegetation that may be groundwater-dependent (e.g., oaks). Therefore, monitoring shallow groundwater levels around groundwater-dependent vegetation can help monitor Alameda whipsnake habitat conditions. Additionally, monitoring plant cover with plots or a normalized difference vegetation index (NDVI) can be useful for diagnosing reduced vegetation production and habitat decline over time.

References

Alvarez JA, Shea M, Murphy AC. 2005. A compilation of observations of Alameda whipsnakes outside of typical habitat. Transactions of the Western Section of the Wildlife Society **41**:21–25. Available from https://www.researchgate.net/publication/237615947 A compilation of observations of Alameda whipsnakes outside of typical habitat.

East Contra Costa County. 2006. Species account: Alameda whipsnake. The East Contra Costa County Habitat Conservation Plan/Natural Community Conservation Plan [HCP/NCCP]. Available from http://www.co.contra-costa.ca.us/depart/cd/water/hcp/archive/final-hcp-rev/pdfs/apps/AppD/08a alawhipsnake 9-28-06 profile.pdf. USFWS. 2002. Draft recovery plan for chaparral and scrub community species east of San Francisco Bay, California. Available from https://ecos.fws.gov/docs/recovery_plans/2003/030407.pdf.

USFWS. 2005. Species account: Alameda whipsnake. Available from https://www.fws.gov/sacramento/es-species/Accounts/Amphibians-Reptiles/alameda-whipsnake/documents/alameda-whipsnake.pdf.

A-2 | Arroyo Toad

Anaxyrus californicus

Protected Status

| Federal | State |
|------------|------------|
| Endangered | Endangered |

Reliance on Groundwater

Direct and indirect. Arroyo toads depend directly on groundwater for breeding and indirectly on groundwater-dependent



© William Flaxington

vegetation. This toad's specialized breeding habitat needs are supplied by groundwater through shallow, still pools for breeding and juvenile development, and through the support of riparian vegetation that provides the toad's foraging habitat.

Distribution in California

Arroyo toads are found south of Monterey County to northern Baja California in primarily coastal areas west of the desert.

Habitat

Arroyo toads need exposure to sandy stream banks with stable terraces (e.g., washes, arroyos, and sandy riverbanks) and scattered vegetation, as well as areas of very shallow, still, or low-flow pools with sandy or gravel bottoms free of predatory fishes. Damp areas that have less than 10 percent vegetation cover provide the best conditions for juvenile arroyo toad survival and rapid growth. Lower water and soil temperatures and poor algal mat development make heavily shaded pools generally unsuitable for larval and juvenile arroyo toads.

Associated Vegetation

Arroyo toads are associated with riparian vegetation such as *Salix* spp. (willow), *Platanus* spp. (sycamore), *Quercus* spp. (oak), and *Populus* spp. (cottonwood).

Groundwater-Related Threats

These toads are highly vulnerable to habitat destruction and alterations as a result of changes in groundwater levels (caused by human activities, drought, etc.), as they depend on riparian vegetation for foraging and on perennial still pools during at least two summer months for development and metamorphosis.

Hydrologic Indicators

| Hydrologic Parameter | Functional Range | Biological Rationale | |
|-------------------------|----------------------|---|--|
| Water Quantity | | | |
| Surface Water Depth | 4–6 in (10–15 cm) | Female toads lay their eggs in a single annual breeding effort over a sand, gravel, or cobble substrate in this depth of water. Tadpole development and metamorphosis depends on shallow pools with little current or vegetation. | |

References

California Herps. 2019. Arroyo toad (Anaxyrus californicus). Available from

http://www.californiaherps.com/frogs/pages/a.californicus.html.

USFWS. 2014. Species report: Arroyo toad. Available from

 $\underline{https://www.fws.gov/ventura/docs/species/at/Arroyo\%20Toad\%20Final\%20Species\%20Report.pdf.}$

USFWS. 2019. Arroyo (=arroyo southwestern) toad (Anaxyrus californicus). Available from

 $\underline{https://ecos.fws.gov/ecp0/profile/speciesProfile?spcode=D020.}$

A-3 | Barefoot Gecko

Coleonyx switaki

Protected Status

| Federal | State |
|------------|------------|
| Not Listed | Threatened |

Reliance on Groundwater

This species has no known reliance on groundwater.



© John H. Tashjian, California Academy of Sciences

Distribution in California

Barefoot gecko populations occur along the eastern fringe of the Peninsular Ranges from north of San Diego County south toward the Mexican border.

Habitat

The species lives in rocky, desert areas, especially foothills, volcanic talus and terraces, and canyons. It prefers areas with large rocks and sparse vegetation but has been found on flatlands up to 328 ft (100 m) from rock outcrops. It takes refuge in deep crevices among rocks and subterranean chambers.

Associated Vegetation

Barefoot geckos prefer to live in areas of sparse vegetation, and they do not directly use vegetation.

Groundwater-Related Threats

This species has no known reliance on groundwater. The overall feeding habits and diet of barefoot geckos are not well documented. They may obtain water by eating food with high water content or possibly by drinking dew. This species is more highly dependent on the presence of rock formations and rock rubble than on any other ecological factor.

Hydrologic Indicators

This species has no known reliance on groundwater.

References

DFW. 1987. Barefoot banded gecko: Five-year status report. Available from https://nrm.dfg.ca.gov/FileHandler.ashx?DocumentID=32038.

DFW. 2018. State and federally listed endangered and threatened animals of California. Available from https://nrm.dfg.ca.gov/FileHandler.ashx?DocumentID=109390.

Hollingsworth B, Hammerson GA. 2007. *Coleonyx switaki*. The IUCN Red List of Threatened Species 2007: e.T64038A12738943. Available from http://dx.doi.org/10.2305/IUCN.UK.2007.RLTS.T64038A12738943.en.

Murphy. 1974. Peninsula banded gecko (Coleonyx switaki). Available from

http://www.californiaherps.com/lizards/pages/c.switaki.html#originaldescription.

Nagy KA, Mautz WJ. 2000. Xantusiid lizards have low energy, water, and food requirements. Physiological and Biochemical Zoology **73**(4):851–855.

A-4 | Black Toad

Anaxyrus exsul

Protected Status

| Federal | State | |
|-------------|--------------|--------------------------|
| ESA Listing | CESA Listing | Fish & Game Code 5050 |
| Not Listed | Threatened | Fully Protected |

Reliance on Groundwater

Direct. This species is completely reliant on spring-fed pools.



© California Department of Fish and Wildlife

Distribution in California

With one of the most restricted ranges of all anuran amphibians, the black toad is endemic to Deep Springs Valley, located between the White Mountains and the Inyo Mountains in the high elevation California desert.

Habitat

Black toads have never been reported farther than 39 ft (12 m) from water. Deep Springs Valley is an arid desert environment with several springs in which the toad is found. Colonization of new spring habitats has never been truly demonstrated, and any movement between habitats may be the result of irruptive movements rather than through migration.

Associated Vegetation

This species is associated with spring-fed pools containing open water, *Typha* spp. (cattails), *Schoenoplectus* spp. (bulrush), *Distichlis spicata* (saltgrass), and other aquatic and groundwater-dependent plants.

Groundwater-Related Threats

Groundwater pumping that depletes spring-fed pools can adversely affect this species.

| Hydrologic Parameter | Functional Range | Biological Rationale |
|-------------------------|----------------------|--|
| Water Quantity | | |
| Surface Water Depth | 6–8 in (15–20 cm) | Eggs generally are laid in the shallower parts of the marsh. |

References

DFW. 2019. Amphibian conservation: Black toad. Available from

https://www.wildlife.ca.gov/Regions/6/Conservation/Amphibians/Black Toad.

Livezey RL. 1960. Description of the eggs of *Bufo boreas exsul*. Herpetologica **16**:48.

Murphy JF, Simandle ET, Becker DE. 2003. Population status and conservation of the black toad, *Bufo exsul*. The Southwestern Naturalist **48**(1):54–60. Available from

https://www.jstor.org/stable/3672738?seq=1#metadata info tab contents.

Schulerer FW. 1961. Remarks on the natural history of *Bufo exsul* Myers, the endemic toad of Deep Springs Valley, Inyo County, California. Herpetologica **17**:260–265.

A-5 | Blunt-Nosed Leopard Lizard

Gambelia sila

Protected Status

| Federal | State | |
|-------------|--------------|--------------------------|
| ESA Listing | CESA Listing | Fish & Game Code 5050 |
| Endangered | Endangered | Fully Protected |

Reliance on Groundwater

This species has no known reliance on groundwater.



© California Department of Fish and Wildlife

Distribution in California

The blunt-nosed leopard lizard is a desert-adapted species found throughout the arid habitats of the southern San Joaquin Valley (San Joaquin Desert). This species only has ~2 percent of their historical habitat remaining.

Habitat

This diurnal species primarily occupies arid grasslands and shrublands where their main prey is grasshoppers. They spend most of their time in extensive underground burrowing systems, except during the breeding season (approximately April through July). Their young are born and come above ground from approximately late July through early October.

Associated Vegetation

This lizard is associated with arid grasslands and shrublands in the San Joaquin Desert.

Groundwater-Related Threats

This species has no known reliance on groundwater. Blunt-nosed leopard lizards are a desert-adapted species that prefer sparse grasslands and shrublands (e.g., valley sink and saltbush scrub). This species is mainly affected by habitat loss as a result of human activity.

Hydrologic Indicators

This species has no known reliance on groundwater.

References

Bailey, CV, Germano DJ. 2015. Probability of occupancy of blunt-nosed leopard lizards on habitat patches of various sizes in the San Joaquin Desert of California. Western Wildlife **2**:23–28.

Germano DJ, Williams DF, Tordoff W. 1994. Effect of drought on blunt-nosed leopard lizards (*Gambelia sila*). Northwest Naturalist **75**:11–19.

Richmond JQ, Wood DA, Westphal MF, Leache AD, Vandergast A, Saslaw LR, Butterfield HS, Fisher RN. 2017. Persistence of historical population structure in an endangered species despite near-complete biome conversion in California's San Joaquin Desert. Molecular Ecology **26**(14):3618–3635. Available from https://doi.org/10.1111/mec.14125.

Stewart JAE, Butterfield HS, Richmond JQ, Germano DJ, Westphal MF, Tennant EN, Sinervo B. 2019. Habitat restoration opportunities, climatic niche contraction, and conservation biogeography in California's San Joaquin Desert. PLOS ONE **8**(23). Available from https://doi.org/10.1371/journal.pone.0210766.

Westphal MF, Stewart JE, Tennant EN, Butterfield HS, Sinervo B. 2016. Contemporary drought and future effects of climate change on the endangered blunt-nosed leopard lizard, *Gambelia sila*. PLOS ONE **11**(5). Available from https://doi.org/10.1371/journal.pone.0154838.

Westphal MF. Noble T, Butterfield HS, Lortie CJ. 2018. A test of desert shrub facilitation via radiotelemetric monitoring of a diurnal lizard. Ecology and Evolution **8**(23):12153–12162. Available from https://doi.org/10.1002/ece3.4673.

A-6 | California Red-Legged Frog

Rana draytonii

Protected Status

| Federal | State |
|------------|------------|
| Threatened | Not Listed |

Reliance on Groundwater

Direct. This species relies on surface water (e.g., wetlands, streams, perennial springs, natural or artificial ponds) that may be supported by groundwater.



© Joyce Gross

Distribution in California

California red-legged frogs have lost ~70 percent of their historic range. Today, this species is only found in coastal areas and in the Coast Ranges (e.g., Santa Lucia, Gabilan, and Diablo Mountains) from Los Angeles County through Mendocino County, and a few drainages in the Sierra foothills and northern Transverse Ranges. It has essentially disappeared from most of the Sierra foothills and south of the northern Transverse Ranges in Ventura County. However, individuals have been recently discovered in a Riverside County location. Some populations also persist in Baja California.

Habitat

California red-legged frog habitat includes ponds, wetlands, seeps, and upland dispersal and foraging areas between those aquatic features. Upland habitat may be grasslands and/or woody vegetation, and even intensive croplands. Breeding sites are typically in ponds and low-gradient streams with depths of at least 1–2 ft (30–61 cm), emergent or overhanging vegetation for egg attachment, and ample sun exposure. Low-velocity or still water is required so that egg masses do not wash away. Nonbreeding aquatic sites may be the same as the breeding sites, or individuals may move to other aquatic sites when not breeding. California red-legged frogs can persist in intermittent ponds and streams if they can retreat to seeps, spring boxes, or perennial ponds to remain hydrated during the dry season.

Associated Vegetation

Associated aquatic vegetation includes any riparian, emergent, or floating vegetation. The upland vegetation type does not seem to be important.

Groundwater-Related Threats

Any type of aquatic habitat alteration, including water diversions and channelization, will disrupt this species' ability to persist. Drought and extreme weather patterns can cause habitat loss or egg masses to desiccate or be scoured out. Areas in the lower watersheds of coastal plains and Coast Range streams with lower groundwater tables have substantially reduced or eliminated California red-legged frog populations.

Hydrologic Indicators

There are no reported values for groundwater requirements for this species. However, monitoring shallow groundwater levels near interconnected surface waters can ensure that their habitat is not being adversely affected by groundwater conditions in the basin.

References

USFWS. 2002. Recovery plan for the California red-legged frog. Available from https://ecos.fws.gov/docs/recovery plan/020528.pdf.

USFWS. 2011. California red-legged frog. Available from https://www.fws.gov/arcata/es/amphibians/crlf/crlf.html.

USFWS. 2017. Species account: California red-legged frog. Available from

https://www.fws.gov/sacramento/es species/Accounts/Amphibians-Reptiles/ca red legged frog.

 $\textbf{USFWS.}\ 2018.\ Species\ profile:\ California\ red-legged\ frog.\ Available\ from$

https://ecos.fws.gov/ecp0/profile/speciesProfile?spcode=D02D.

A-7 | California Tiger Salamander

Ambystoma californiense

Protected Status

| Federal | State |
|------------|------------|
| Threatened | Threatened |

Reliance on Groundwater

This species has no known reliance on groundwater.

Distribution in California

The California tiger salamander is limited to central California's foothills and grasslands. Additionally, they can be found in the Coast Range from southern San Mateo County to northwestern Santa Barbara County. However, the Santa Barbara population (Ambystoma californiense "Santa Barbara") is considered to be



© California Department of Fish and Wildlife

endangered and is listed as a separate Distinct Population Segment under the Endangered Species Act, as is the Sonoma County population (*Ambystoma californiense "Sonoma"*).

Habitat

California tiger salamanders inhabit valley and foothill grasslands and the grassy understory of open woodlands, usually within 1 mi (1.6 km) of water. The California tiger salamander is terrestrial as an adult and spends most of its time underground in subterranean refugia. Underground retreats usually consist of ground-squirrel burrows and occasionally human-made structures. Adults emerge from underground to breed, but only for brief periods of time during the first major rainfall events of fall and early winter, returning to upland habitat after breeding. Tiger salamanders breed and lay their eggs primarily in vernal pools and other ephemeral ponds that fill in winter and often dry out in summer. They sometimes use permanent human-made ponds (e.g., stock ponds), reservoirs, and small lakes. During winter, the salamanders will leave their hibernation burrows to feed. They will then migrate up to 1 mi (1.6 km) to vernal breeding pools or seasonal ponds within grasslands to reproduce. The longer the larvae are able to remain in these pools, the more likely they will be to survive and reproduce. During the dry summer and autumn months, the salamanders live in small mammal burrows.

Associated Vegetation

This species is associated with grasslands.

Groundwater-Related Threats

California tiger salamanders have no known reliance on groundwater, unless groundwater depletion reduces the spatial and temporal availability of seasonal ponds, which could prevent larvae from completing their metamorphosis. California tiger salamanders are mainly affected by human-caused habitat loss.

Hydrologic Indicators

This species has no known reliance on groundwater.

References

East Contra Costa County HCP/NCCP. 2005. California tiger salamander. Available from http://www.co.contra-costa.ca.us/depart/cd/water/HCP/archive/hcp_nccp_content/hcp_nccp/app_figs/App%20D%20components/App_D-11a_California_tiger_salamander_06-16-05.pdf.

Holland DC, Hayes MP, McMillan E. 1990. Late summer movement and mass mortality in the California tiger salamander (*Ambystoma californiense*). The Southwestern Naturalist **35**(2):217–220.

Jennings MR, Hayes MP. 1994. Amphibian and reptile species of special concern in California. Page 255. DFW, Inland Fisheries Division, Rancho Cordova.

Orloff SG. 2011. Movement patterns and migration distances in an upland population of California tiger salamander (*Ambystoma californiense*). Herpetological Conservation and Biology **6**:266–276.

Petranka JW. 1998. Salamanders of the United States and Canada. Smithsonian Institution Press, Washington DC and London.

Sacramento Splash. 2019. California tiger salamander. Available

from https://www.sacsplash.org/critter/california-tiger-salamander.

Searcy CA, Shaffer HB. 2008. Calculating biologically accurate mitigation credits: Insights from the California tiger salamander. Conservation Biology **22**(4):997–1005. DOI: 10.1111/j.1523-1739.2008.00971.x.

Trenham PC, Koenig WD, Shaffer HB. 2001. Spatially autocorrelated demography and interpond dispersal in the California tiger salamander, *Ambystoma californiense*. Ecology **82**:3519–3530.

USEPA. 2010. California tiger salamander. Available from https://www.epa.gov/sites/production/files/2013-08/documents/ca-tiger-salamander-0.pdf.

USFWS. 2000. Endangered and threatened wildlife and plants; emergency rule to list the Santa Barbara County distinct population of the California tiger salamander as endangered. Federal Register **65**:3096.

USFWS. 2016. Recovery plan for the Santa Barbara County distinct population segment of the California tiger salamander. Available

from https://www.fws.gov/ventura/docs/recplans/SB%20CTS%20Final%20RP%20Signed.pdf.

USFWS. 2016. Recovery plan for the Santa Rosa Plain. Pages 28–36. Available

from https://www.amphibians.org/wp-content/uploads/2019/04/USFWS-Recovery-Plan-for-the-Santa-Rosa-Plain.pdf.

USFWS. 2017. California tiger salamander. Available

from https://www.fws.gov/sacramento/es species/Accounts/Amphibians-Reptiles/ca tiger salamander.

Wang IJ, Johnson JR, Johnson BB, Shaffer HB. 2011. Effective population size is strongly correlated with breeding pond size in the endangered California tiger salamander, *Ambystoma californiense*. Conservation Genetics **12**(4):911–920. Available from https://doi.org/10.1007/s10592-011-0194-0.

Zeiner DC, Laudenslayer WF, Mayer KE. 1988. Tiger salamander (*Ambystoma tigrinum*). California's Wildlife **1**:2–3.

A-8 | Coachella Valley Fringe-Toed Lizard

Uma inornata

Protected Status

| Federal | State |
|------------|------------|
| Threatened | Endangered |

Reliance on Groundwater

Indirect. The Coachella Valley fringe-toed lizard is reliant on groundwater-dependent vegetation (e.g., mesquite).



© Desert Landscape Conservation Cooperative, some rights reserved (CC BY 2.0)

Distribution in California

This species is endemic to the Coachella Valley in Riverside County, California.

Habitat

The Coachella Valley fringe-toed lizard is restricted to sparsely vegetated arid areas with fine, aeolian (wind-blown) sands. The source of this sand is dry desert washes, where fine sediments accumulate after storms, become wind-borne, and are deposited downwind as desert dunes. This species is also found in washes and in flats with sandy hummocks around vegetation. It requires fine, loose sand to burrow.

Associated Vegetation

This lizard is associated with *Prosopis* spp. (mesquite).

Groundwater-Related Threats

Groundwater changes that are harmful to mesquite can threaten this species' habitat, as can human modifications to waterways that block wind and the aeolian processes that form sand dunes. It is critical to maintain open flood corridors that bring water and sand out of canyons, replenish the wind-blown sand feeding the lizards' dune habitat, and contribute to replenishing groundwater to support mesquite and other vegetation.

Hydrologic Indicators

This species relies on the fine wind-blown sand that accumulates around groundwater-dependent vegetation (e.g., mesquite). Monitoring shallow groundwater levels around mesquite helps monitor the

Critical Species Lookbook

health of this plant community, which is critical for the long-term sand and dune formation that provides habitat for the Coachella Valley fringe-toed lizard.

Reference

USFWS. 2011. Coachella Valley National Wildlife Refuge: Coachella Valley fringe-toed lizard. Available from https://www.fws.gov/saltonsea/Coachella/CV endspecies.html.

A-9 | Desert Tortoise

Gopherus agassizii

Protected Status

| Federal | State |
|------------|------------|
| Threatened | Threatened |

Reliance on Groundwater

Indirect. The desert tortoise may rely on groundwater-dependent vegetation.



© California Department of Fish and Wildlife

Distribution in California

This species lives in the Mojave and Sonoran Deserts of Southern California.

Habitat

The desert tortoise prefers an arid desert climate and can survive in extreme temperatures. It spends up to 95 percent of its life underground and lives in a variety of habitats, from sandy flats and rocky foothills to alluvial fans, washes, and canyons that have enough soil for it to burrow. It is found at elevations ranging from near sea level to around 3,500 ft (1,067 m) or above.

Associated Vegetation

Most of the desert tortoise's water intake comes from its diet of grasses, wildflowers, cactus pads, wild fruit, and herbs.

Groundwater-Related Threats

Groundwater conditions that alter water availability for groundwater-dependent native plant species can threaten the tortoise's food sources, especially if groundwater conditions result in invasive plant species, like *Brassica tournefortii* (Sahara mustard), outcompeting groundwater-dependent native plant species. In addition, groundwater-development projects are proposed to deliver groundwater from the Mojave Desert to residents of Southern California. There are scientific disagreements over whether these projects will or will not have a significant impact on surrounding desert spring ecosystems, which could directly or indirectly affect water supply for tortoises. Although groundwater development projects in the Mojave Desert may jeopardize nearby springs, tortoises obtain most of their water through their diet.

This species relies on vegetation that may rely on groundwater. Monitoring shallow groundwater levels around groundwater-dependent vegetation could help ensure that these levels are not adversely affecting this species' food and habitats. Additionally, monitoring plant cover with plots or a normalized difference vegetation index (NDVI) can be useful for diagnosing reduced vegetation production and habitat decline over time.

References

Cadiz Water Project. 2019. A sustainable new water source for Southern California. Available from http://www.cadizwaterproject.com/the-water-project.

Davidson C. 2016. Desert tortoise. National Park Service. Available from

https://www.nps.gov/jotr/learn/nature/tortoise.htm.

Institute for Wildlife Studies. 2019. Desert tortoise. Available from http://www.iws.org/species tortoise.html.

James I. 2018 (April 14). 'It would likely dry up.' Rare desert spring imperiled by company's plan to pump groundwater, researchers say. Desert Sun. Available from

https://www.desertsun.com/story/news/environment/2018/04/14/research-mojave-desert-spring-cadiz-science-debate/473887002.

USFWS. 2018. Mojave desert tortoise. Available from

https://www.fws.gov/nevada/desert_tortoise/dt/dt_life.html.

Wessells SM. 2010. The heat is on: Desert tortoises and survival. USGS. Available from https://www.usgs.gov/media/videos/heat-desert-tortoises-survival-full-length-part-1-4.

A-10 | Giant Garter Snake

Thamnophis gigas

Protected Status

| Federal | State |
|------------|------------|
| Threatened | Threatened |

Reliance on Groundwater

Direct and indirect. Giant garter snakes rely on groundwater-supported summer wetlands and groundwater-dependent vegetation. This



© California Department of Fish and Wildlife

snake is highly aquatic and needs open water for foraging on fish and frogs, wetland plants for cover, and vegetated banks close to the water for basking in the sun.

Distribution in California

Giant garter snakes are endemic to the Central Valley, including the Sacramento-San Joaquin Delta. They live at elevations up to approximately 400 ft (122 m) from Butte to Kern Counties, but they have been extirpated south of northern Fresno for roughly 30 years. There is an approximately 62-mile (100-km) gap in distribution between San Joaquin and Merced Counties, and the remaining populations in the San Joaquin Valley are sparsely distributed.

Habitat

These snakes are found in natural, restored, and agricultural wetlands and other waterways, including irrigation and drainage canals, ponds, sloughs, low-gradient streams, and adjacent uplands. They are often associated with the rice-growing regions of the Sacramento Valley.

Associated Vegetation

Giant garter snakes use wetland plants (e.g., *Typha* spp. [cattails] and *Schoenoplectus* spp. [bulrush]) for foraging and cover. They also use grassy banks, or banks with at least partial sun and little tall woody vegetation, to bask in the sun, cool down in subterranean refugia, and overwinter.

Groundwater-Related Threats

Giant garter snakes are vulnerable to habitat degradation caused by reduced water availability and quality, which affects their associated vegetation and burrows. Wetland drying in the summer months to promote waterfowl forage and decreased irrigation and rice growing due to water transfers or drought also reduce their available habitat. Substitution of groundwater (with its lower temperature and

sometimes higher concentrations of contaminants like selenium, arsenic, and salts) for surface water could also degrade habitat suitability.

Hydrologic Indicators

| Hydrologic Parameter | Functional Range | Biological Rationale |
|-------------------------|---------------------|---|
| Water Quantity | | |
| Surface Water Depth | >12 in (30 cm) | Giant garter snakes forage on fish and frogs (including tadpoles), so they require standing or slow-flowing water during their active season (April to September) to support prey populations and aquatic vegetation. |
| Water Quality | | |
| Temperature | ~85.6°F (29.8°C) | As ectotherms, giant garter snakes require specific temperatures for bodily functions. |

References

California Herps. 2019. Giant gartersnake (Thamnophis gigas). Available from

http://www.californiaherps.com/snakes/pages/t.gigas.html.

Point Blue Conservation Science. 2017. Giant gartersnake: The role of rice and effects of water transfers. Available from http://www.prbo.org/refs/files/12475 Shuford2017.pdf.

USFWS. 2017. Recovery plan for the giant gartersnake (Thamnophis gigas). Available from

https://www.fws.gov/sacramento/documents/20170928 Signed%20Final GGS Recovery Plan.pdf.

USFWS. 2019. Giant gartersnake (Thamnophis gigas). Available from

https://ecos.fws.gov/ecp0/profile/speciesProfile?spcode=C057.

USGS. 2015. Literature review for the giant gartersnake (*Thamnophis gigas*): Biology and conservation. Available from https://pubs.usgs.gov/of/2015/1150/ofr20151150.pdf.

A-11 | Kern Canyon Slender Salamander

Batrachoseps simatus

Protected Status

| Federal | State |
|--------------|------------|
| Under Review | Threatened |

© Mike Rochford

Reliance on Groundwater

Direct and indirect. This species is directly reliant on groundwater from seeps and indirectly reliant on groundwater via shaded areas provided by groundwater-dependent vegetation.

Distribution in California

The Kern Canyon slender salamander is endemic to California. It occurs in small, discrete patches of suitable habitat in a limited number of sites in the lower Kern River Canyon and Kern River tributary canyons with north-facing slopes.

Habitat

This salamander favors habitat in north-facing riparian zones in narrow canyons shaded with *Platanus* spp. (sycamore), *Salix* spp. (willow) and *Populus* spp. (cottonwood) and wooded hillsides supporting *Quercus* spp. (oak) and *Pinus* spp. (pine), including wet creek margins, seeps, and talus. These areas typically do not get sun in winter and remain damp and cool into the spring. Found in moist leaf litter, under rocks and logs, and within crevices in slopes. During dry years, this species retreats to moist underground or seepage areas. They do not inhabit streams or bodies of water, but they are capable of surviving for a short time if they fall into water.

Associated Vegetation

The Kern Canyon slender salamander is associated with *Platanus* spp., *Salix* spp., *Populus* spp., *Quercus* spp., and *Pinus* spp.

Groundwater-Related Threats

Adequate groundwater levels are necessary to provide perennial discharge from seeps and to support associated groundwater-dependent vegetation. The development of water storage facilities in Kern Canyon could pose an additional threat to the area's groundwater.

There are no reported values for groundwater requirements for this species. However, monitoring discharge to seeps and shallow groundwater levels that support groundwater-dependent vegetation can ensure this species' habitat is not being adversely affected by groundwater conditions. Additionally, monitoring plant cover with plots or a normalized difference vegetation index (NDVI) can be useful for diagnosing reduced vegetation production and habitat decline over time.

References

Brame and Murray. 1968. Kern Canyon slender salamander (*Batrachoseps simatus*). Available from http://californiaherps.com/salamanders/pages/b.simatus.html.

DFW. 2018. State and federally listed endangered and threatened animals of California. Available from https://nrm.dfg.ca.gov/FileHandler.ashx?DocumentID=109390.

Evelyn, CJ, Sweet SS. 2012. Conservation status of amphibians and reptiles on USDA National Forests, Pacific Southwest Region, 2012. Final report for USDA Forest Service, Region 5 Pacific Southwest Region, Santa Barbara, California. Available from

https://www.researchgate.net/profile/Christopher_Evelyn/publication/269995451_Conservation_status_of_amph_ibians_and_reptiles_on_USDA_National_Forests_Pacific_Southwest_Region_2012/links/549db3130cf2d6581ab64_06b/Conservation-status-of-amphibians-and-reptiles-on-USDA-National-Forests-Pacific-Southwest-Region-2012.pdf.

Hammerson G. 2010. *Batrachoseps simatus*. The IUCN Red List of Threatened Species 2010: e.T2647A9464807. Available from https://www.iucnredlist.org/species/2647/9464807.

Krueger PA. 2016. Revision of the Inyo, Sequoia and Sierra National Forests land management plan. USDA. Pages 142–145. Available from https://www.fs.usda.gov/nfs/11558/www/nepa/3403 FSPLT3 3083913.pdf.

Morey S, Basey M. 1990. Kern Canyon slender salamander *Batrachoseps simatus*. California Wildlife Habitat Relationships System. DFW, California Interagency Wildlife Task Group. Available from https://nrm.dfg.ca.gov/FileHandler.ashx?DocumentID=1448.

USFWS. 2019. Kern Canyon slender salamander (*Batrachoseps simatus*). Available from https://ecos.fws.gov/ecp0/profile/speciesProfile?sld=573.

A-12 | San Francisco Garter Snake

Thamnophis sirtalis tetrataenia

Protected Status

| Federal | State | |
|-------------|--------------|--------------------------|
| ESA Listing | CESA Listing | Fish & Game Code 5050 |
| Endangered | Endangered | Fully Protected |



© Natalie McNear, some rights reserved (CC BY-NC 2.0)

Reliance on Groundwater

Direct and indirect. This species is reliant on groundwater-dependent vegetation for habitat and groundwater-fed water features for food sources.

Distribution in California

The San Francisco garter snake is primarily found in marshes, ponds, and land refuges in San Mateo County; however, distribution information is unreliable and lacks private property surveys.

Habitat

These snakes are found in densely vegetated ponds; sloughs; and wetlands with shallow, open water near the shoreline and proximate upland grassland habitat.

Associated Vegetation

San Francisco garter snakes are associated with emergent and bankside vegetation such as *Typha* spp. (cattails), *Schoenoplectus* spp. (bulrush), and *Eleocharis* spp. (spike rushes) as well as floating algal or rush mats.

Groundwater-Related Threats

This species is threatened by reduced habitat quality due to drought or the loss of bankside and emergent vegetation following saltwater inundation. Perennial ponds are also detrimental to these snakes, since they are able to support *Lithobates catesbeianus* (bullfrogs) which pose various threats to the garter snake.

| Hydrologic Parameter | Functional Range | Biological Rationale |
|-------------------------|---------------------|---|
| Water Quantity | | |
| Surface Water Depth | <2 in (5 cm) | This is the water depth the San Francisco garter snake requires for successful hunting. Water levels in frog breeding ponds must have a long enough hydroperiod to allow for metamorphosis and a continuous food supply. This includes a minimum of two months for tree frogs, which are best for juvenile snakes (but cannot sustain adults). Adult snakes also rely on California red-legged frogs, which require approximately four to seven months to metamorphose. |
| Water Quality | | |
| Salinity | >7 ppt | San Francisco garter snakes rely on cattail habitat and tree frogs as prey. Cattails die when exposed to salinities of 10 ppt, and those >7.0 ppt are lethal to tree frogs and their larvae. |

References

DPR. San Francisco gartersnake. Available from

https://www.cdpr.ca.gov/docs/endspec/court order injunction.htm.

Larsen SS. 1994. Life history aspects of the San Francisco gartersnake at the Millbrae habitat site. Unpublished master's thesis. California State University, Hayward.

USEPA. 2013. San Francisco gartersnake. Available from https://www.epa.gov/sites/production/files/2013-08/documents/sf-garter-snake.pdf.

USFWS. 1967. Notices. Federal Register 32(48). Available from http://ecos.fws.gov/docs/federal-register/fr18.pdf.

USFWS. 2006. San Francisco gartersnake. Five-year review. Summary and evaluation available from https://ecos.fws.gov/docs/five-year-review/doc774.pdf.

USFWS. 2017. San Francisco gartersnake. Available from

https://www.fws.gov/sacramento/es_species/Accounts/Amphibians-Reptiles/sf_garter_snake.

A-13 | Santa Cruz Long-Toed Salamander

Ambystoma macrodactylum croceum

Protected Status

| Federal | State | |
|-------------|--------------|--------------------------|
| ESA Listing | CESA Listing | Fish & Game Code 5050 |
| Endangered | Endangered | Fully Protected |

Reliance on Groundwater

Direct. This salamander is reliant on ponds that may be supported by groundwater. It prefers breeding in ephemeral ponds but has also been documented breeding in permanent sites.

© Robin Agarwal, some rights reserved (CC BY-NC 2.0)

Distribution in California

The Santa Cruz long-toed salamander is found in southern Santa Cruz and northern Monterey Counties.

Habitat

Adults live in upland chaparral, riparian areas, and oak woodland forests and migrate to aquatic habitats for breeding at the beginning of the rainy season. Ephemeral ponds are primarily used for breeding. This species prefers these kinds of temporary sites to reduce predation on their young from *Lithobates catesbeianus* (bullfrogs) or fish. Permanent ponds are also more subject to competitors, parasites, and agricultural runoff. Although this species has been documented in permanent ponds, not much information has been found regarding their existence in these habitats.

Associated Vegetation

Adults spend much of their life under leaf litter and among tree roots. Terrestrial habitat can be composed of upland coastal scrub, areas of *Quercus agrifolia* (coast live oak) or *Pinus radiata* (Monterey pine), and riparian vegetation such as *Salix lasiolepis* (arroyo willows). Larvae use submerged root structures such as that of *Schoenoplectus californicus* (California bulrush) and emergent vegetation (i.e., *Polygonum* spp. [knotweeds] and native wetland species) for cover while in aquatic habitats.

Groundwater-Related Threats

Seawater intrusion could potentially turn freshwater aquifers into salt marshes and affect species like the Santa Cruz long-toed salamander. Seawater intrusion into aquifers due to changing groundwater conditions within the basin may also increase salinities within freshwater wetlands, which eliminates reproductive success for this species. In addition, a lowered groundwater table could have a negative impact on this species through degradation or elimination of associated riparian habitats and a reduction in hydrologic recharge, resulting in the loss of functional breeding conditions.

Hydrologic Indicators

| Hydrologic Parameter | Functional Range | Biological Rationale |
|-------------------------|---------------------|--|
| Water Quantity | | |
| Surface Water Depth | <1.6 ft (0.5 m) | This salamander attaches its eggs to vegetation in shallow (<1.6 ft/<0.5 m) ephemeral ponds. |
| Water Quality | | |
| Salinity | Low | This species relies on freshwater systems. It is unknown how tolerant eggs and larvae are, but observations at Bennett Slough/Struve Pond (near Zmudowski State Beach) suggest that high salinity negatively affects reproductive success. |

References

Henson A, Muratore D, Olson A, Burton R. 2015. Some observations of seawater intrusion in surface waters of the Moro Cojo Watershed, Monterey County, California. The Watershed Institute, Seaside. Available from http://ccows.csumb.edu/pubs/reports/CSUMB_ENVS660 ClassReport MCW Salinity 160303.pdf.

Roberson D. 2002. Santa Cruz long-toed salamander. Available from

http://creagrus.home.montereybay.com/CAsczlongtoedsalamander.html.

Savage WK. 2014. Ecology and conservation of the Santa Cruz long-toed salamander (*Ambystoma macrodactylum croceum*): A workshop on the natural history, ecology, and conservation of a critically-endangered species. University of Massachusetts, Amherst. Available from

http://www.elkhornsloughctp.org/uploads/files/1402958826SCLTS%20Workshop%2005%20June%2014.pdf.

USFWS. 2009. Santa Cruz long-toed salamander (*Ambystoma macrodactylum croceum*). Five-year review: Summary and evaluation. Available from https://ecos.fws.gov/docs/five_year_review/doc2630.pdf.

A-14 | Sierra Nevada Yellow-Legged Frog

Rana sierrae

Protected Status

| Federal | State |
|------------|------------|
| Endangered | Threatened |

Reliance on Groundwater

Direct. The Sierra Nevada yellow-legged frog is reliant on groundwater when using shallow-water breeding sites. Groundwater helps sustain these shallow-water habitats in streams, meadows, springs, and small ponds,



© Isaac Chellman, California Department of Fish and Wildlife

which are often used for breeding and larval development.

Distribution in California

This species is found throughout most of the Sierra Nevada, from Kings Canyon National Park up to northern Plumas County. Most populations are found on national forest and national park lands.

Habitat

Sierra Nevada yellow-legged frogs are highly aquatic, preferring lakes, ponds, marshes, meadows, and streams above about 4,900 ft (1,500 m) in elevation. However, these frogs are significantly less likely to occupy these habitats when fish are present. Fish prey on tadpoles and small frogs, and also reduce available food sources, such as benthic macroinvertebrates. These frogs spend the winter months at the bottom of frozen lakes and perennial streams.

Associated Vegetation

This species is associated with montane riparian habitats with *Pinus* spp. (lodgepole, yellow, sugar, and whitebark pine), *Abies concolor* (white fir), and other wet meadow vegetation. Sierra Nevada yellow-legged frogs may be found in areas with near-shore and emergent aquatic vegetation, but are also often found in open areas adjacent to water with little or no vegetation, such as talus piles, rock islands, and sandy shorelines.

Groundwater-Related Threats

This frog depends on a perennial water sources that do not fully freeze in the winter, which may be supported by groundwater. Changes in groundwater levels that reduce the required depth for overwintering tadpoles, or exacerbate oxygen depletion for overwintering adults, may adversely affect

Critical Species Lookbook

this species. Large mortality events can occur if larval habitat dries up, or if overwinter oxygen depletion occurs.

Hydrologic Indicators

| Hydrologic Parameter | Functional Range | Biological Rationale |
|-------------------------|---------------------|---|
| Water Quantity | | |
| Surface Water Depth | ≥6.6 ft (2 m) | Sierra Nevada yellow-legged frogs use a wide array of aquatic habitats of varying depths, from shallow streams, pools, and lake margins only a few inches/centimeters deep to pools and lakes many feet/meters deep. However, this species often requires perennial waters that do not freeze completely during winter. |

References

Brown C, Hayes MP, Green GA, Macfarlane DC. 2014. Mountain yellow-legged frog conservation assessment for the Sierra Nevada mountains of California, USA. R5-TP-038. USDA Forest Service, Pacific Southwest Region, Vallejo, California. Available from https://www.fs.usda.gov/Internet/FSE DOCUMENTS/stelprd3811864.pdf.

California Herps. 2019. Sierra Nevada yellow-legged frog: *Rana sierra*. Available from http://www.californiaherps.com/frogs/pages/r.sierrae.html.

Sierra Forest Legacy. 2012. Sierra Nevada mountain yellow-legged frog (*Rana sierra; Rana muscosa*). Available from https://www.fs.usda.gov/Internet/FSE DOCUMENTS/stelprd3811864.pdf.

https://www.sierraforestlegacy.org/FC SierraNevadaWildlifeRisk/SierraNevadaMountainYellowLeggedFrog.php.

USFWS. 2019. Sierra Nevada yellow-legged frog. Available from

https://www.fws.gov/sacramento/es species/Accounts/Amphibians-Reptiles/sn yellow legged frog.

A-15 | Southern Mountain Yellow-Legged Frog

Rana muscosa

Protected Status

| Federal | State |
|------------|------------|
| Endangered | Endangered |

Reliance on Groundwater

Direct. This frog is reliant on surface water that may be supported by groundwater.



© Isaac Chellman, California Department of Fish and Wildlife

Distribution in California

This species is found mainly on national park and national forest lands. Their current range includes the southern Sierra Nevada, beginning in Kings Canyon National Park. Additional disjunct populations are located farther south in the Transverse Ranges.

Habitat

Southern mountain yellow-legged frogs are highly aquatic, preferring lakes, ponds, marshes, meadows, and streams above about 4,900 ft (1,500 m) in elevation. They are usually found no more than 3 ft (1 m) away from water. Since southern mountain yellow-legged frogs are highly aquatic, they often depend on groundwater for various stages of their life cycle. These frogs are significantly less likely to occupy a habitat when fish are present. Fish prey on tadpoles and small frogs, and fish also reduce the frogs' available food sources, such as benthic macroinvertebrates. These frogs spend the winter months at the bottom of frozen lakes and perennial streams.

Associated Vegetation

This species is associated with montane riparian habitats with *Pinus* spp. (lodgepole, yellow, sugar, and whitebark pine), *Abies concolor* (white fir), and other wet-meadow vegetation. Southern mountain yellow-legged frogs may be found in areas with near-shore and emergent aquatic vegetation, but are also often found in open areas adjacent to water with little or no vegetation, such as talus piles, rock islands, and sandy shorelines.

Groundwater-Related Threats

This frog depends on perennial water sources that do not fully freeze in the winter, which may be supported by groundwater. Changes in groundwater levels that reduce the required depth for overwintering tadpoles, or exacerbate oxygen depletion for overwintering adults, may adversely affect

Critical Species Lookbook

this species. Large mortality events can occur if larval habitat dries up, or if overwinter oxygen depletion occurs.

Hydrologic Indicators

| Hydrologic Parameter | Functional Range | Biological Rationale |
|-------------------------|---------------------|---|
| Water Quantity | | |
| Surface Water Depth | ≥6.6 ft (2 m) | Southern mountain yellow-legged frogs use a wide array of aquatic habitats of varying depths, from shallow streams, pools, and lake margins only a few inches/centimeters deep to pools and lakes many feet/meters deep. However, this species often requires perennial waters that do not freeze completely during winter. |

References

Brown C, Hayes MP, Green GA, Macfarlane DC. 2014. Mountain yellow-legged frog conservation assessment for the Sierra Nevada mountains of California, USA. R5-TP-038. USDA Forest Service, Pacific Southwest Region, Vallejo, California. Available from https://www.fs.usda.gov/Internet/FSE DOCUMENTS/stelprd3811864.pdf.

California Herps. 2019. Southern mountain yellow-legged frog. Available from

http://www.californiaherps.com/frogs/pages/r.muscosa.html.

DFW. 2018. Mountain yellow-legged frog. Available from

https://www.wildlife.ca.gov/Regions/6/Amphibians/Mountain-Yellow-legged-Frog.

USFWS. 2018. Recovery plan for the Southern California distinct population segment of the mountain yellow-legged frog. Available from

https://ecos.fws.gov/docs/recovery_plan/Southern%20CA%20MYLF%20Recovery%20Plan.pdf.

A-16 | Southern Rubber Boa

Charina umbratica

Protected Status

| Federal | State |
|--------------|------------|
| Under Review | Threatened |

Reliance on Groundwater

Indirect. The southern rubber boa is reliant on moist woodland and forested areas that may be groundwater-dependent, and on moist sand near springs, seeps, and streams.



© William Flaxington

Distribution in California

Southern rubber boas are found in the San Bernardino and San Jacinto Mountains. They are apparently absent from the San Gabriel Mountains; the species identity of rubber boas in the Transverse Ranges and southern Sierra Nevada is somewhat unresolved.

Habitat

This snake prefers to live in damp woodland and forest areas; grassy meadows; and moist, sandy areas along streams. Adequate soil moisture appears to be essential. The southern rubber boa uses rodent burrows and seeks cover in rock outcrops, logs, and leaf and pine-needle litter. Riparian corridors are important during warm weather; in the summer months, this species is most frequently observed in damp draws near springs, seeps, and streams.

Associated Vegetation

Mixed conifers and oaks with understories of bracken fern or other herbaceous plants, or chaparral shrubs like *Ceanothus* spp. (California lilac) and *Arctostaphylos* spp. (manzanita).

Groundwater-Related Threats

Groundwater depletion that causes soils and surface water features to dry up during the hot summer months can threaten this species' habitat and associated vegetation.

Shallow groundwater levels near interconnected surface water features should be monitored to ensure that groundwater conditions are not depleting surface water or lowering groundwater levels to the point that woodland and forested areas lose access to groundwater.

References

DFW. 2005. The status of rare, threatened, and endangered plants and animals of California, 2000–2004. Available from https://nrm.dfg.ca.gov/FileHandler.ashx?DocumentID=84014.

Loe SA. 1985. Habitat management guide for southern rubber boa (*Charina bottae umbratica*) on the San Bernardino National Forest. Unpublished report to the San Bernardino National Forest.

Los Padres Forest Watch. 2013. Southern rubber boa. Available from https://lpfw.org/our-region/wildlife/southern-rubber-boa.

Los Padres Forest Watch. 2013. Species account: Southern rubber boa. Available from https://lpfw.org/wp-content/uploads/pdf/SouthernRubberBoa.pdf.

A-17 | Tehachapi Slender Salamander

Batrachoseps stebbinsi

Protected Status

| Federal | State |
|------------|------------|
| Not Listed | Threatened |

Reliance on Groundwater

Indirect. The Tehachapi slender salamander may be reliant on groundwater-dependent vegetation during the dry season.



© Jonathan Hakim, some rights reserved (CC BY-NC-SA 2.0)

Distribution in California

This species is endemic to Kern County, with some reports from Los Angeles County. Two Distinct Population Segments exist in the Tehachapi Mountains and Caliente Canyon (in the Caliente Creek drainage in the Paiute Mountains).

Habitat

This terrestrial species is found in the oak and mixed woodlands that grow in moist canyons and ravines.

Associated Vegetation

This species is associated with *Pinus sabiniana* (foothill pine), *Quercus wislizeni* (interior live oak), *Quercus douglasii* (blue oak), *Populus fremontii* (Fremont's cottonwood), *Platanus racemosa* (western sycamore), and *Aesculus californica* (California buckeye). In Caliente Creek, associated vegetation includes *Juniperus californica* (California juniper), *Yucca* spp. (yucca), *Lupinus* spp. (bush lupine), and *Eriogonum* spp. (buckwheat).

Groundwater-Related Threats

Groundwater overdrafting will likely have a negative impact on associated vegetation, which will jeopardize this salamander's habitat.

Hydrologic Indicators

The Tehachapi slender salamander is a terrestrial species that relies on habitats that receive moisture from precipitation, but it also relies on vegetation that may be groundwater-dependent. Monitoring shallow groundwater levels around this groundwater-dependent vegetation (e.g., oak woodlands, blue oak, Fremont's cottonwood) could help ensure that groundwater levels are not adversely affecting this

Critical Species Lookbook

species' food and habitat. Additionally, monitoring plant cover with plots or a normalized difference vegetation index (NDVI) can be useful for diagnosing reduced vegetation production and habitat decline over time.

References

Central Valley Landscape Conservation Project. 2017. Oak woodlands: Climate change vulnerability assessment. Available from http://climate.calcommons.org/sites/default/files/basic/Oak%20Woodlands%20VA.pdf. DFW. 2018. State and federally listed endangered and threatened animals of California. Available from https://nrm.dfg.ca.gov/FileHandler.ashx?DocumentID=10940.

Dudek & ICF International. 2012. Tehachapi slender salamander (*Batrachoseps stebbinsi*). Draft Appendix B: Species profile. Available from

https://www.drecp.org/documents/docs/baseline biology report/10 Appendix B Species Profiles/10a Reptile Amphibian/Tehachapi%20slender%20salamander.pdf.

Miebach R, Welles J. 2016. Section I: Ecological site characteristics. USDA Natural Resources Conservation Service. Available from

https://esis.sc.egov.usda.gov/ESDReport/fsReport.aspx?approved=yes&rptLevel=all&id=R015XF008CA.

Shafroth PB, Stromberg JC, Patten DT. 2000. Woody riparian vegetation response to different alluvial water table regimens. Western North American Naturalist **60**(1). Available from

https://scholarsarchive.byu.edu/wnan/vol60/iss1/6.

A-18 | Yosemite Toad

Anaxyrus canorus

Protected Status

| Federal | State |
|------------|------------|
| Threatened | Not Listed |

Reliance on Groundwater

Direct. The Yosemite toad relies on surface water that may be supported by groundwater for its breeding habitat.



© California Department of Fish and Wildlife

Distribution in California

Yosemite toads are found at high elevations in the Sierra Nevada.

Habitat

This species is often found in wet mountain meadows, willow thickets, and forest borders, but also uses lakes, small ponds, shallow spring channels, side channels, and sloughs. However, Yosemite toads require shallow pools in wet meadows for reproduction and development. They have been documented traveling up to 0.78 mi (1.26 km) from the nearest breeding site (average 900 ft [275 m]).

Associated Vegetation

This species is associated with montane and subalpine wet meadows and other riparian vegetation.

Groundwater-Related Threats

Yosemite toads are vulnerable to habitat loss through reduced water availability. This species requires shallow pools in wet meadows and the margins of lakes and streams for breeding.

| Hydrologic Parameter | Functional Range | Biological Rationale | |
|-------------------------|---------------------|---|--|
| Water Quantity | | | |
| Surface Water Depth | <3 in (8 cm) | Yosemite toad eggs are deposited in shallow water to accelerate tadpole development during the breeding and rearing season. | |

References


California Herps. 2019. Yosemite toad (*Anaxyrus canorus*). Available from http://www.californiaherps.com/frogs/pages/a.canorus.html.

Karlstrom EL. 1962. The toad genus *Bufo* in the Sierra Nevada of California. University of California Publications in Zoology **62**:1–104.

USDA. 2015. Yosemite toad conservation assessment. Available from

https://www.fs.usda.gov/Internet/FSE DOCUMENTS/stelprd3836426.pdf.

USFWS. 2019. Yosemite toad. Available from https://www.fws.gov/sacramento/es_species/Accounts/Amphibians-Reptiles/yosemite-toad.



Birds

B-1 | Arizona Bell's Vireo

Vireo bellii arizonae

Protected Status

| Federal | State |
|------------|------------|
| Not Listed | Endangered |

Reliance on Groundwater

Indirect. This species prefers groundwaterdependent vegetation for nesting and breeding.



© Dominic Sherony, some rights reserved (CC BY-SA 2.0)

Distribution in California

The Arizona Bell's vireo is seen around Southern California during the summer. It is also apparent along the Colorado River, from Needles in San Bernardino County to Blythe in Riverside County.

Habitat

The species is most common in xeric riparian washes and mesquite forests (bosques). These habitats are dominated by *Salix* spp. (willow) that tend to grow in small patches interspersed among other plants. These habitats also have shrubs like *Baccharis salicifolia* (seep willow). This bird frequents early successional stages of dense, low, shrubby vegetation in riparian areas, brushy fields, young second-growth woodland, *Quercus berberidifolia* (scrub oak), coastal chaparral, and *Prosopis* spp. (mesquite) brushlands. The shrub layer needs to be dense and 2 to 9.8 ft (0.6 to 3 m) above ground. East of the lower Colorado River, the Arizona Bell's vireo is found in higher densities of *Prosopis glandulosa* (honey mesquite) and *Tamarisk* spp. (salt cedar) than of *Salix* spp. habitats at higher elevations. This bird is often found near water in arid regions, and it breeds in large strands of regenerated willows mixed with *Prosopis pubescens* (screwbean mesquite).

Associated Vegetation

The Arizona Bell's vireo is associated with *Salix gooddingii* (Goodding willow), *Salix* spp., *Prosopis pubescens*, *Populus* spp. (cottonwood), *Baccharis* spp., and *Rubus* spp. (wild blackberry), and uses dense shrubby vegetation and woodland edges.

Groundwater-Related Threats

Groundwater depletion can negatively affect this species' steadily shrinking nesting and breeding habitat if groundwater-dependent vegetation (e.g., willows) lose access to this resource.

Monitoring shallow groundwater levels around groundwater-dependent vegetation could help ensure these levels are not adversely affecting this species' habitats. Additionally, monitoring plant cover with plots or a normalized difference vegetation index (NDVI) can be useful for diagnosing reduced vegetation production and habitat decline over time.

References

DFW. 2019. State and federally listed endangered and threatened animals of California. Available from https://nrm.dfg.ca.gov/FileHandler.ashx?DocumentID=109390.

Gaines D. 1990. Life history accounts for species in the California Wildlife Habitat Relationships (CWHR) systems: Bell's vireo, *Vireo bellii*. DFW, California Interagency Wildlife Task Group. Available from https://nrm.dfg.ca.gov/FileHandler.ashx?DocumentID=2091.

Johnston D, Cooper D, Hobbs N. 2011. Relationships between groundwater use, water table, and recovery of willow on Yellowstone's northern range. Ecosphere **2**(2):1–11.

Johnson EA, Unnasch R. 2015. Arizona Bell's Vireo (*Vireo bellii arizonae*) (BEVI) Basic conceptual ecological model for the Lower Colorado River. Submitted to the Bureau of Reclamation, Boulder City, Nevada, by Sound Science, LLC, Boise, Idaho. Available from https://www.lcrmscp.gov/reports/2015/g06 bevi cem 2015.pdf.

Lower Colorado River Multi-Species Conservation Program. 2016. Species accounts for the Lower Colorado River Multi-Species Conservation Program. Pages 91–101. Available from https://www.lcrmscp.gov/species/arizona_bells_vireo.html.

B-2 | Bald Eagle

Haliaeetus leucocephalus

Protected Status

| Federal | State | |
|--------------------------|--------------|--------------------------|
| ESA Listing | CESA Listing | Fish & Game Code 5050 |
| Delisted due to recovery | Endangered | Fully Protected |

Reliance on Groundwater

Indirect. Bald eagles are reliant on surface water that may be supported by groundwater and/or groundwater-dependent vegetation. This species often roosts and nests along lakes and rivers, where they hunt for fish living in surface water bodies that may be supported by groundwater.



© Jack Mills, The Nature Conservancy

Distribution in California

Bald eagles are mostly found in Northern California, but have been seen in the Sierra Nevada foothills, Central Coast, inland Southern California, and the Santa Catalina Islands. They are present throughout the year but more often after breeding months (December to March), particularly in the Klamath Basin.

Habitat

The bald eagle prefers mountainous or wooded areas near lakes, reservoirs, and rivers, especially during the winter. They can be seen in rangelands throughout the state when they are migrating or foraging.

Associated Vegetation

This species needs tall trees to construct nests high in the canopy zone.

Groundwater-Related Threats

Groundwater conditions that have a negative impact on the in-stream flow and water quality of larger bodies of water can adversely affect bald eagle food sources. Groundwater pumping that impairs streamflow and reduces fish populations can push this species to find more suitable habitat elsewhere.

Shallow groundwater levels near interconnected surface water features should be monitored to ensure that groundwater conditions are not depleting surface water and deteriorating water quality within the bald eagle's habitat.

References

DFW. 2018. Bald eagles in California. Available from https://www.wildlife.ca.gov/Conservation/Birds/Bald-Eagle.

DFW. 2018. Bald eagle viewing opportunities in California. Available from

https://www.wildlife.ca.gov/Conservation/Birds/Bald-Eagle/View#317281127-southern-california.

B-3 | Bank Swallow

Riparia riparia

Protected Status

| Federal | State |
|-----------------------------|------------|
| Species of Least Concern | Threatened |

Reliance on Groundwater

Indirect. This species relies on surface water that may be supported by groundwater.



© Christopher L. Christie

Distribution in California

The bank swallow can be found throughout Alaska and Canada, and south into the United States. They migrate through California, and some breed in the northern part of the state. Approximately 70 percent of the state's breeding population is found in alluvial sections of the Sacramento and Feather Rivers.

Habitat

Bank swallows primarily live along bodies of water, such as rivers, streams, ocean coasts, and reservoirs. This species is highly colonial and breeds in nesting burrows that are up to 3.3 ft (1 m) deep and constructed in near-vertical banks that are greater than 6.6 ft (2 m) tall and generally more than 82 ft (25 m) long.

Associated Vegetation

This species' habitat tends to be devoid of vegetation around the burrow itself, but the banks and cliffs are usually characterized by coastal grassland and scrub. Along the Sacramento River, colony persistence was found to be greater at sites that had grasslands at the top of the nesting-cut banks than at colonies with riparian forest, scrub, or orchards above them.

Groundwater-Related Threats

The bank swallows' diet consists of aquatic and terrestrial insects that they catch over nearby water bodies and associated floodplain grasslands. On the Sacramento River, bank swallow reproductive success appears to be positively associated with the previous winter's streamflow, and nesting burrows are more common in actively meandering reaches. This suggests that higher flows in winter (prior to the initiation of nesting) improve nesting habitat and foraging conditions. However, high stream flows or rapid drawdowns during their nesting season (April to June) may increase the risk of nest failure due to

Critical Species Lookbook

inundation, bank slumping, or bank erosion. If groundwater depletion results in reduced streamflow, then breeding habitat may become degraded.

Hydrologic Indicators

Monitoring shallow groundwater levels near interconnected surface water features can help determine changes in bank swallow habitat.

References

Bank Swallow Technical Advisory Committee (BANSTAC). 2013. Bank swallow conservation strategy for the Sacramento River Watershed. Available from

https://www.sacramentoriver.org/bans/bans lib/BANSConsStrat 062813 final.pdf.

Bird Web. 2019. Bank swallow. Available from http://www.birdweb.org/birdweb/bird/bank swallow.

Cornell Lab of Ornithology. 1999. Bank swallow. Available from https://birdsna.org/Species-

Account/bna/species/banswa/introduction.

Garrison BA. 1998. Bank swallow. Available from

http://www.prbo.org/calpif/htmldocs/species/riparian/bank_swallow_acct2.html.

New Hampshire PBS. 2019. Wildlife Journal, Junior: Bank swallow. Available from

https://nhpbs.org/wild/bankswallow.asp.

Stillwater Sciences. 2007. Chapter 7: Bank swallow in Linking biological responses to river processes: Implications for conservation and management of the Sacramento River—A focal species approach. Final Report. Prepared for The Nature Conservancy, Chico, California. Available from

https://nrm.dfg.ca.gov/FileHandler.ashx?DocumentID=92457.

B-4 | Belding's Savannah Sparrow

Passerculus sandwichensis beldingi

Protected Status

| Federal | State |
|------------|------------|
| Not Listed | Endangered |

Reliance on Groundwater

Indirect. This species is reliant on salt marshes that may be supported by groundwater.



© Christopher L. Christie

Distribution in California

The Belding's savannah sparrow is found in Southern California (Santa Barbara, Ventura, Los Angeles, Orange, and San Diego Counties, Mission Bay, San Diego Bay).

Habitat

This species lives in coastal salt marshes.

Associated Vegetation

Most Belding's savannah sparrow nests are found in dense areas of *Salicornia virginica* (pickleweed) and associated upper-marsh plants.

Groundwater-Related Threats

Groundwater depletion can destabilize salinity gradients within salt marshes by causing seawater intrusion or depleting groundwater or surface water inputs. Pickleweed has a high salinity tolerance and generally exists in soils that are about 1 percent salt. Excessive groundwater pumping is believed to diminish pickleweed.

Hydrologic Indicators

Monitoring shallow groundwater levels and interconnecting surface water conditions for tidal wetlands can help determine changes in habitat conditions required by the Belding's savannah sparrow.

References

Landmeyer J. 2011. Introduction to phytoremediation of contaminated groundwater: Historical foundation, hydrologic control, and contaminant remediation. Page 162. Springer Science & Business Media, Dordrecht.

Critical Species Lookbook

Marin Watershed Program. 2019. Plants, wildlife, and fish. Available from https://www.marinwatersheds.org/creeks-watersheds/plants-wildlife-fish.

Wilson AM, Evans T, Moore W, Schutte CA, Joye SB, Hughes AH, Anderson JL. 2015. Groundwater controls ecological zonation of salt marsh macrophytes. Ecology **96**(3):840–849. <u>DOI: 10.1890/13-2183.1.</u>

Zembal R, Hoffman SM. 2010. A survey of the Belding's savannah sparrow (*Passerculus sandwichensis beldingi*) in California. Nongame Wildlife Program Report No. 2010-10. Final report to DFW, Huntington Beach, California.

B-5 | California Black Rail

Laterallus jamaicensis coturniculus

Protected Status

| Federal | State | |
|-------------|--------------|--------------------------|
| ESA Listing | CESA Listing | Fish & Game Code 5050 |
| Not Listed | Threatened | Fully Protected |



© Desert Landscape Conservation Cooperative, some rights reserved (CC BY

Reliance on Groundwater

Direct. The California black rail is reliant on groundwater-fed wetlands and marshes. It is found in areas with saturated soils and

salt marshes, and where the groundwater table is at or above the land surface.

Distribution in California

California black rails are found along the Pacific Coast and the lower Colorado River, as well as in the wet meadows of the Sierra Nevada foothills and parts of the Sacramento-San Joaquin Delta and lower Imperial Valley.

Habitat

These birds prefer wet ground and portions of tidal and freshwater marshes with high plant stem densities, canopy coverage, and shallow water. Wetlands fed by large, reliable springs are among the most likely habitats to be occupied by black rails, regardless of the specific vegetation (with the exception of *Scirpus* spp.). Wetlands, especially those located in foothills, dominated by *Scirpus* spp. (bulrush) almost always lack California black rails.

Associated Vegetation

California black rails are associated with habitats dominated by *Juncus* spp. (rushes), *Typha* spp. (cattails), *Carex* spp.(sedges) and grasses, and other wetland plants, including *Baccharis salicifolia* (seep willow), *Pluchea sericea* (arrowweed), *Distichlis spicata* (saltgrass), *Salicornia* spp. (pickleweed) and *Populus* spp. (cottonwood).

Groundwater-Related Threats

These birds are vulnerable to significant or long-term changes in water levels, which threaten their suitable habitat and prey. During droughts, black rails will rapidly go locally extinct if wetlands lose their connection with groundwater and dry up.

Hydrologic Indicators

| Hydrologic Parameter | Functional Range | Biological Rationale |
|-------------------------|---------------------|--|
| Water Quantity | | |
| Surface Water Depth | <1.2 in (3 cm) | California black rails prefer shallow water marshes with little fluctuation in water levels, which provides a sustainable prey source. |

References

 $\textbf{Lower Colorado River Multi-Species Conservation Program.}\ 2019.\ California\ black\ rail.\ Available\ from$

https://www.lcrmscp.gov/species/california black rail.html.

Solano County Water Agency. 2012. California black rail. Available from

http://www.scwa2.com/Home/ShowDocument?id=720.

B-6 | California Condor

Gymnogyps californianus

Protected Status

| Federal | State | |
|-------------|--------------|--------------------------|
| ESA Listing | CESA Listing | Fish & Game Code 5050 |
| Endangered | Endangered | Fully Protected |



© California Department of Fish and Wildlife, The Nature Conservancy

Reliance on Groundwater

Indirect. California condors rely on groundwater-dependent vegetation for nesting.

Distribution in California

Recent populations occur regularly in San Bernardino, Los Angeles, Ventura, Kern, Santa Barbara, San Luis Obispo, Monterey, San Benito, and possibly Santa Cruz Counties.

Habitat

Condor nesting habitats range from scrubby chaparral to forested mountain regions up to about 6,000 ft (1,829 m). Cliffs, rocky outcrops, or large trees are all used as nest sites. Foraging areas are in open grasslands, savanna habitats supporting *Quercus* spp. (oak), and at Central California coastal sites.

Associated Vegetation

California condors may nest in foothill grasslands, oak savannah habitats, and old-growth *Sequoiadendron giganteum* (giant sequoia) or *Sequoia sempervirens* (coast redwood).

Groundwater-Related Threats

Groundwater depletion can adversely affect California condor nesting sites in groundwater-dependent vegetation (e.g., giant sequoia, coast redwood).

Hydrologic Indicators

Monitoring shallow groundwater levels around groundwater-dependent vegetation could help ensure that these levels are not having a negative impact on this species' habitats. Additionally, monitoring plant cover with plots or a normalized difference vegetation index (NDVI) can be useful for diagnosing reduced vegetation production and habitat decline over time.

References

BirdLife International. 2018. *Gymnogyps californianus*. The IUCN Red List of Threatened Species, 2018: e.T22697636A131043782. Available from http://dx.doi.org/10.2305/IUCN.UK.2018-2.RLTS.T22697636A131043782.en.

Cornell Lab of Ornithology. 2017. California condor life history. Available from

https://www.allaboutbirds.org/guide/California Condor/lifehistory

DFW. 2019. State and federally listed endangered and threatened animals of California. Available from https://nrm.dfg.ca.gov/FileHandler.ashx?DocumentID=109390.

Jobbágy E, Jackson R. 2004. Groundwater use and salinization with grassland afforestation. Global Change Biology, **10(**8):1299–1312.

USFWS. 1996. California condor recovery plan (3rd revision). Portland, Oregon.

USFWS. 2013. California condor (*Gymnogyps californianus*). Five-year review: Summary and evaluation. Available from

https://www.fws.gov/uploadedFiles/Region 8/NWRS/Zone 1/Hopper Mountain Complex/Hopper Mountain/Sections/News/News_Items/PDFs/_California%20Condor%20Five%20Year%20Review_2013%20Final%20Published.pdf.

Walters JR, Derrickson SR, Fry DM, Haig SM, Marzluff JM, Wunderle JM. 2010. Status of the California condor (*Gymnogyps californianus*) and efforts to achieve its recovery. The Auk 127(4):969–1001. DOI: 10.1525/auk.2010.127.4.969.

B-7 | California Least Tern

Sternula antillarum browni

Protected Status

| Federal | State | |
|-------------|---|--------------------------|
| ESA Listing | CESA Listing | Fish & Game Code 5050 |
| Endangered | Endangered (petitioning to list as threatened) | Fully Protected |



Reliance on Groundwater

© Barbara Boethling

Indirect. The California least tern is reliant on food supplies in estuaries that may be supported by groundwater.

Distribution in California

This species is found along the Pacific Coast from San Francisco Bay to Baja California. They have designated nesting habitat in the Port of Los Angeles, where their population is heavily monitored and managed. The tern has concentrated nesting sites in the San Francisco Bay Area, the Sacramento River Delta, and South Coast region (San Luis Obispo County to San Diego County).

Habitat

This species is mostly found living on open beaches in areas free of vegetation along the coast where they feed in shallow estuaries and lagoons. Breeding habitat can also include dried mudflats and sandbars/sandspits.

Associated Vegetation

This tern prefers areas with little to no vegetation.

Groundwater-Related Threats

Groundwater depletion that reduces freshwater discharge to estuaries by altering interconnected surface water regimes can change salinity concentrations in estuaries that are necessary to support key forage species that least terms feed on.

Hydrologic Indicators

Shallow groundwater around interconnected surface water systems, especially estuaries, should be monitored to ensure groundwater conditions are not depleting surface water nor altering salinity gradients within estuaries that support this species.

References

City of Los Angeles. 2018. California least tern biology. Available from

https://www.portoflosangeles.org/environment/biological-resources/california-least-tern.

DPR. 2017. CLT Bio. Available from

 $\frac{https://www.fws.gov/arcata/es/birds/wsp/documents/siteReports/California/2017\%20Oceano\%20Dunes\%20SVR}{A\%20California\%20Least\%20Tern\%20and\%20Western\%20Snowy\%20Plover\%20an....pdf.}$

USFWS. 2017. Species information: California least tern. Available from

https://www.fws.gov/sacramento/es_species/Accounts/Birds/ca_least_tern.

B-8 | California Ridgway's Rail

Rallus obsoletus obsoletus

Protected Status

| Federal | State |
|------------|------------|
| Endangered | Endangered |

Reliance on Groundwater

Direct. This species is reliant on wetland and marsh habitats that may be supported by groundwater.

Distribution in California

Historically, California Ridgway's rails may have been found in salt marshes from Humboldt Bay to Morro Bay. Currently, this species can be found in the marshes of the San Francisco Bay estuary, with



the densest population located in the southern San Francisco Bay and North Bay. Some smaller populations can be found widely distributed in San Pablo Bay and Suisun Marsh.

Habitat

This species' habitat is wetlands; salty and brackish marshlands are preferred.

Associated Vegetation

California Ridgway's rails are associated with *Salicornia virginica* (pickleweed) and *Spartina* spp. (cordgrass).

Groundwater-Related Threats

Wetland loss and habitat degradation are the major threats to the continued existence of this species. For example, San Francisco Bay's tidal wetlands have decreased by 75 percent from their historical extent. Groundwater pumping that depletes wetlands or alters salinity gradients within the rails' habitat area can have an adverse impact on this species.

Hydrologic Indicators

There are no reported values for groundwater requirements for this species. However, monitoring shallow groundwater levels near interconnected surface waters can ensure that this species' habitat is not being negatively affected by groundwater conditions.

References

Cornell Lab of Ornithology. 2017. Ridgway's rail life history. Available from

https://www.allaboutbirds.org/guide/Ridgways_Rail/lifehistory#conservation.

Gallinas Watershed Council. 2019. California ridgway's rail (formerly clapper rail). Available from

https://www.gallinaswatershed.org/explore-your-watershed/the-california-clapper-rail.html.

USFWS. 2017. California Ridgway's rail. Available from

https://www.fws.gov/sfbaydelta/EndangeredSpecies/Species/Accounts/ClapperRail/ClapperRail.htm.

B-9 | Coastal California Gnatcatcher

Polioptila californica californica

Protected Status

| Federal | State |
|------------|------------|
| Threatened | Endangered |

Reliance on Groundwater

This species has no known reliance on groundwater.



© Christopher L. Christie

Distribution in California

The coastal California gnatcatcher is only found in coastal sage scrub along the Southern California coastline (Ventura County to Baja California).

Habitat

This species lives in coastal sage scrub composed of low shrubby habitat (3 to 6 ft / 91 to 183 cm tall).

Associated Vegetation

This gnatcatcher is associated with coastal sage scrub: *Artemisia californica* (California sagebrush), *Eriogonum fasciculatum* (California buckwheat), *Salvia* spp. (sage), and *Opuntia* spp. (prickly pear cactus). It gets nesting materials from *Artemisia californica*, *Eriogonum fasciculatum*, *Encelia californica* (California sunflower), *Baccharis sarothroides* (broom baccharis), and *Malosma laurina* (laurel sumac).

Groundwater-Related Threats

This species has no known reliance on groundwater.

Hydrologic Indicators

This species has no known reliance on groundwater.

References

Audubon. 2019. California gnatcatcher (*Polioptila californica*). Available from https://www.audubon.org/field-guide/bird/california-gnatcatcher.

Center for Biological Diversity. 2019. Coastal California gnatcatcher. Available from https://www.biologicaldiversity.org/species/birds/coastal_California_gnatcatcher/index.html.

Critical Species Lookbook

Meinzer OE. 1927. Plants as indicators of groundwater. Water supply paper 577. USGS. Available from https://pubs.usgs.gov/wsp/0577/report.pdf.

Mock P. 2004. California gnatcatcher (*Polioptila californica*). The coastal scrub and chaparral bird conservation plan: A strategy for protecting and managing coastal scrub and chaparral habitats and associated birds in California. California Partners in Flight. Available from

http://www.prbo.org/calpif/htmldocs/species/scrub/california gnatcatcher.html.

USFWS. 2019. Coastal California gnatcatcher (*Polioptila californica californica*). Available from https://ecos.fws.gov/ecp0/profile/speciesProfile?spcode=B08X.

B-10 | Elf Owl

Micrathene whitneyi

Protected Status

| Federal | State |
|------------|------------|
| Not Listed | Endangered |

Reliance on Groundwater

Indirect. The elf owl is reliant on groundwater-dependent vegetation that provides habitat for itself and for its prey.

Distribution in California

These owls are found along the Lower Colorado River.

Habitat

Elf owls are associated with riparian habitats, wooded habitats, and saguaro deserts.



© Don Getty

Associated Vegetation

This species is associated with *Carnegiea gigantea* (saguaro cactus) and *Prosopis* spp. (mesquite) in deserts, and with *Platanus occidentalis* (sycamore) and *Quercus* spp. (oak) in wooded areas.

Groundwater-Related Threats

Elf owls are vulnerable to the loss of the vegetative communities they depend on for habitat and foraging due to reduction in water availability. Similarly, changes in hydrology that affect insect populations, the elf owl's main prey, can have cascading impacts on this species.

Hydrologic Indicators

This owl relies on riparian and wooded vegetation (e.g., mesquites, sycamores, oaks) that may themselves be reliant on groundwater. Monitoring shallow groundwater levels in these vegetated areas can help monitor elf owl habitat. Additionally, monitoring plant cover with plots or a normalized difference vegetation index (NDVI) can be useful for diagnosing reduced vegetation production and habitat decline over time.

References

Arizona-Sonora Desert Museum. 2019. Animal fact sheet: Elf owl. Available from

https://www.desertmuseum.org/kids/oz/long-fact-sheets/elf%20owl.php.

Audubon. 2019. Elf owl. Available from https://www.audubon.org/field-guide/bird/elf-owl.

Cornell Lab of Ornithology. 1999. Birds of North America: Elf owl. Available from https://birdsna.org/Species-Account/bna/species/elfowl/introduction.

DFW. 2008. California wildlife habitat relationships system: Species account: Elf owl. Available from https://nrm.dfg.ca.gov/FileHandler.ashx?DocumentID=1869.

Lower Colorado River Multi-Species Conservation Program. 2010. System-wide surveys of the elf owl along the Lower Colorado River. Available from https://www.lcrmscp.gov/reports/2009/d06 elfowlsur 2009.pdf.

Lower Colorado River Multi-Species Conservation Program. 2015. Elf owl (*Micrathene whitneyi*) (ELOW): Basic conceptual ecological model for the Lower Colorado River. Available from https://www.lcrmscp.gov/reports/2015/g06 elow cem 2015.pdf.

B-11 | Gila Woodpecker

Melanerpes uropygialis

Protected Status

| Federal | State |
|------------|------------|
| Not Listed | Endangered |

Reliance on Groundwater

Indirect. This woodpecker is reliant on groundwater-dependent vegetation for its habitat.

Distribution in California

Gila woodpeckers are mostly known to occur in southeastern California within the Imperial Valley and Lower Colorado River Valley. Individuals in California have been spotted north of Griffith Park, Los Angeles County; Ontario, San Bernardino County; Coachella Valley, Riverside County; and Corn Springs, Riverside County.



© Bob Griffith, The Nature Conservancy

Habitat

This species is found in arid deserts that have large cactuses or trees suitable for nesting, dry subtropical forests, mesquite bosques, riparian woodlands, and residential areas. It can also be found in habitat dominated by *Populus* spp. (cottonwood), *Salix* spp. (willow), and *Prosopis* spp. (mesquite) near the Lower Colorado River. The woodpecker is primarily seen in areas with high foliage density and diversity, and is associated with high canopy, large trees, and snags.

Associated Vegetation

Gila woodpeckers are associated with *Carnegiea gigantea* (saguaro cactus), *Populus* spp. (cottonwood), *Salix* spp. (willow), and *Prosopis* spp. (mesquite).

Groundwater-Related Threats

Water diversion, groundwater withdrawals, and river channel incision threaten riparian habitats with indirect impacts on Gila woodpecker productivity, abundance, and distribution. Groundwater declines impair recruitment and long-term viability of mesquite bosque and riparian habitat, and can also promote drought-tolerant, non-native *Tamarisk* spp. (saltcedar), leading to reduction of vegetation community biodiversity.

Hydrologic Indicators

Monitoring shallow groundwater levels around groundwater-dependent vegetation could help ensure that these levels are not adversely affecting this species' habitats. Additionally, monitoring plant cover with plots or a normalized difference vegetation index (NDVI) can be useful for diagnosing reduced vegetation production and habitat decline over time.

References

Cornell Lab of Ornithology. 2017. Gila woodpecker life history. Available from

https://www.allaboutbirds.org/guide/Gila Woodpecker/lifehistory.

DFW. 2019. State and federally listed endangered and threatened animals of California. Available from https://nrm.dfg.ca.gov/FileHandler.ashx?DocumentID=109390.

Dudek & ICF International. 2012. Gila woodpecker (*Melanerpes uropygialis*). The Desert Renewable Energy Conservation Plan. Available from

https://www.drecp.org/documents/docs/baseline biology report/10 Appendix B Species Profiles/10b Bird/Gil a Woodpecker.pdf.

Edwards HH, Schnell GD. 2000. Gila woodpecker (*Melanerpes uropygialis*). Cornell Lab of Ornithology. Available from https://doi.org/10.2173/bna.532.

Lower Colorado River Multi-Species Conservation Program. 2016 (updated 2019). Species accounts for the Lower Colorado River Multi-Species Conservation Program: Gila woodpecker. Available from https://www.lcrmscp.gov/steer committee/technical reports species.html.

B-12 | Gilded Flicker

Colaptes chrysoides

Protected Status

| Federal | State |
|------------|--|
| Not Listed | Endangered (listed as Colaptes auratus chrysoides) |

Reliance on Groundwater

Indirect. The gilded flicker may be reliant on groundwater-dependent vegetation for nesting.



© Bryce Bradford, some rights reserved (CC BY-NC-ND 2.0)

Distribution in California

These birds are usually found in very arid regions in the southeastern part of California, adjacent to Arizona and along the Lower Colorado River. Hybrids with northern flickers are found slightly north in riparian regions.

Habitat

Gilded flickers are found in lowlands and desert regions of the southeastern part of the state adjacent to Arizona. In this region, they nest in *Carnegiea gigantea* (giant saguaro cactus) and *Prosopis* spp. (mesquite). In areas adjacent to northern flicker range, gilded flickers will nest in riparian forests and wooded dry washes. The species also nests in *Yucca brevifolia* (Joshua tree) in the northern part of its range.

Associated Vegetation

Associated vegetation is most commonly *Carnegiea gigantea*. The species sometimes nests in riparian woodland and woodled dry washes, where it may excavate nest cavities and build nests in *Prosopis* spp., *Populus* spp. (cottonwood), and *Salix* spp. (willow) trees.

Groundwater-Related Threats

Groundwater depletion that causes dieback of groundwater-dependent riparian vegetation (e.g., cottonwood, willow, and mesquite) can harm nesting sites for this species.

Hydrologic Indicators

Monitoring shallow groundwater levels around groundwater-dependent vegetation could help ensure that these levels are not adversely affecting this species' nesting sites. Additionally, monitoring plant cover with plots or a normalized difference vegetation index (NDVI) can be useful for diagnosing reduced vegetation production and habitat decline over time.

References

Audubon. 2019. Audubon field guide: Gilded flicker. Available from https://www.audubon.org/field-guide/bird/gilded-flicker.

Cornell Lab of Ornithology. 2017. Gilded flicker: Introduction. Available from https://birdsna.org/Species-Account/bna/species/gilfli/introduction.

Cornell Lab of Ornithology. 2017. Gilded flicker: Distribution. Available from https://birdsna.org/Species-Account/bna/species/gilfli/distribution.

B-13 | Great Gray Owl

Strix nebulosa

Protected Status

| Federal | State |
|------------|------------|
| Not Listed | Endangered |

Reliance on Groundwater

Indirect. This species relies on groundwater-dependent vegetation for nesting sites and on foraging habitat in montane meadow wetlands that may be supported by groundwater.

Distribution in California

The great gray owl can be found in the central Sierra Nevada, clustered around Yosemite National Park and surrounding national forests. Small satellite populations occur in El Dorado

National Forest and in the far northeastern portions of California along Modoc Plateau.



Habitat

The great gray owl uses dense, coniferous forest habitat with large-diameter snags for nesting, and open montane meadows for foraging. It is also known to use oak woodland with open understory along riparian corridors at elevations down to 2,500 ft (762 m).

Associated Vegetation

This species is associated with *Pinus* spp. (pine), *Abies* spp. (fir), montane meadow vegetation, and *Quercus* spp. (oak).

Groundwater-Related Threats

Groundwater depletion that causes dieback of groundwater-dependent riparian vegetation (e.g., oaks) and depletes surface water in montane meadow wetlands can harm great gray owl nesting and foraging sites.

Hydrologic Indicators

Monitoring shallow groundwater levels and interconnected surface water conditions for montane meadow wetlands can help track changes in vegetation composition and, more generally, habitat conditions required for quality great gray owl foraging habitat. Additionally, monitoring plant cover with

Critical Species Lookbook

plots or a normalized difference vegetation index (NDVI) can be useful for diagnosing reduced vegetation production and habitat decline over time.

References

Audubon. 2019. Great gray owl. Available from https://www.audubon.org/field-guide/bird/great-gray-owl. **Bull EL,** Duncan JR. 1993. Great gray owl. Available from https://birdsna.org/Species-Account/bna/species/grgowl/introduction.

Kalinowski RS, Johnson MD, Rich AC. 2014. Habitat relationships of great gray owl prey in meadows of the Sierra Nevada Mountains. The Wildlife Society **38**(3):547–556. Available from https://doi.org/10.1002/wsb.436. **New Hampshire PBS.** 2019. Wildlife Journal, Junior: Great gray owl. Available from https://nhpbs.org/wild/GreatGrayOwl.asp.

Ratliff RD. 1985. Meadows in the Sierra Nevada of California: State of knowledge. USFS. Available at: https://www.fs.fed.us/psw/publications/documents/psw gtr084/psw gtr084/psw gtr084/psw https://www.fs.fed.us/psw/publications/documents/psw gtr084/psw https://www.fs.fed.us/psw/publications/documents/psw gtr084/psw https://www.fs.fed.us/psw/publications/documents/psw gtr084/psw https://www.fs.fed.us/psw https://www.fs.fed.us/psw https://www.fs.fed.us/psw https://www.fs.fed.us/psw https://www.fs.fed.us/psw https://www.fs.fed.us/psw <a href="http

B-14 | Greater Sandhill Crane

Antigone canadensis tabida

Protected Status

| Federal | State | |
|-------------|--------------|--------------------------|
| ESA Listing | CESA Listing | Fish & Game Code 5050 |
| Not Listed | Threatened | Fully Protected |



© Idjaffe, some rights reserved (CC BY-NC-SA 2.0)

Reliance on Groundwater

Direct. This species is reliant on freshwater wetlands that may be supported by groundwater for breeding, roosting, and foraging habitat.

Distribution in California

Greater sandhill cranes breed in northeastern California and winter throughout the Central Valley.

Habitat

This species is found in wetlands, hayfields, pastures, and grain fields. It is also often found in open freshwater wetlands, including shallow marshes and wet meadows or agricultural fields. It roosts in shallow ponds, flooded agricultural fields, sloughs, canals, or lakes; nests are generally built in shallow water or on dry land near a wetland. The cranes forage in wetlands, wet meadows, and agricultural land, including pasture, grain crops, and alfalfa.

Associated Vegetation

The cranes consume tubers and the seeds of aquatic plants.

Groundwater-Related Threats

During the winter months, the cranes rely on wetlands and wildlife-friendly managed agricultural lands in the Central Valley. Excessive groundwater pumping is associated with a decrease in wetland habitat. When water tables in alpine meadows are lowered as a result of stream incision caused by overgrazing, riparian vegetation removal, or other means, their breeding habitat is adversely affected.

Hydrologic Indicators

Monitoring shallow groundwater levels and interconnected surface water conditions for wetlands and alpine meadows during the breeding and wintering periods can help detect changes in habitat conditions required by the greater sandhill crane.

References

Audubon. 2019. Sandhill crane. Available from http://ca.audubon.org/birds-0/sandhill-crane.

Cornell Lab of Ornithology. 2017. Sandhill crane identification. Available from

https://www.allaboutbirds.org/guide/Sandhill Crane/id.

Dudek & ICF International. 2012. Greater sandhill crane (*Grus canadensis tabida*). Draft Appendix B: Species profile. Available from

https://www.drecp.org/documents/docs/baseline biology report/10 Appendix B Species Profiles/10b Bird/Grt r-Sandhill-Crane.pdf.

Ivey GL, Herziger CP, Hardt DA, Golet GH. 2016. Historic and recent winter sandhill crane distribution in California. Proceedings of the 13th North American Crane Workshop **13**:54–66. Available from http://www.nacwg.org/proceedings13.html.

The Nature Conservancy. 2014. Groundwater and stream interaction in California's Central Valley: Insights for sustainable groundwater management. Available from

https://www.scienceforconservation.org/assets/downloads/GroundwaterStreamInteraction 2016.pdf.

USFWS. 2016. Greater sandhill crane. Available from

https://www.fws.gov/refuge/Ruby Lake/Greater Sandhill Crane.html.

B-15 | Least Bell's Vireo

Vireo belli pusillus

Protected Status

| Federal | State |
|------------|------------|
| Endangered | Endangered |

Reliance on Groundwater

Indirect. This species relies on groundwater-dependent vegetation in riparian areas, particularly during breeding periods.

Distribution in California

Least Bell's vireos range throughout most of California, from the southern coast north through the Central Valley. They are more frequently found in Southern California, particularly riparian areas in San Diego County, Cleveland and Los Padres National Forests, and the Santa Clara River watershed.



Habitat

These birds require low-elevation riparian areas near water with a dense shrub understory and canopy layer. Such habitats are generated by alluvial river systems. Active river meandering and flooding are highly beneficial to this species because they support riparian vegetation succession, which creates the habitat the birds depend upon.

Associated Vegetation

Least Bell's vireo associate with *Salix* spp. (willow) and dense areas of riparian shrubs, trees, and vines for nesting.

Groundwater-Related Threats

These birds are vulnerable to riparian habitat and vegetation loss due to lowering of groundwater levels and overall reduction in water availability, particularly during breeding and nesting periods.

Disconnecting rivers from their floodplains is detrimental to this species due to the resulting habitat loss. Altered river flows may also contribute to habitat loss by not supporting riparian habitat recruitment.

Hydrologic Indicators

Monitoring shallow groundwater conditions that support riparian vegetation, in particular *Salix* spp., can help track least Bell's vireo habitat conditions. Additionally, monitoring plant cover with plots or a

Critical Species Lookbook

normalized difference vegetation index (NDVI) can be useful in diagnosing reduced vegetation production and habitat decline over time.

References

Kus BE. 1998. Use of restored riparian habitat by the endangered least Bell's vireo (*Vireo bellii pusillus*). Restoration Ecology **6**:75–82. DOI: <u>10.1046/j.1526-100x.1998.06110.x.</u>

Los Padres Forest Watch. 2019. Least Bell's vireo. Available from https://lpfw.org/our-region/wildlife/least-bells-vireo.

National Wildlife Foundation. 2019. Least Bell's vireo. Available from https://www.nwf.org/~/media/PDFs/Wildlife/LeastBellsVireo.ashx.

B-16 | Light-Footed Ridgway's Rail

Rallus obsoletus levipes

Protected Status

| Federal | State | |
|------------|------------|--|
| Endangered | Endangered | |

Reliance on Groundwater

Direct. The light-footed Ridgway's rail is reliant on coastal groundwater discharge areas where interconnections between groundwater and surface water are likely to exist.



© Nigel Voaden

Distribution in California

The species' current range is from Ventura County, California, to the Mexican border. Historically, it ranged from Santa Barbara County to San Quintin Bay, Baja California, Mexico. It is currently absent from Santa Barbara and Los Angeles Counties.

Habitat

This species uses coastal salt marshes, lagoons, and maritime environments for nesting and breeding. Nesting habitat includes tall, dense vegetation in the low littoral zone, wrack deposits in the low marsh, and hummocks of high marsh within the low marsh zone. Fringing areas of high marsh serve as refugia during high tides, helping to reduce predation. Light-footed Ridgway's rails forage in all parts of the salt marsh, including shallow water and mudflats.

Associated Vegetation

This rail is associated with *Spartina* spp. (cordgrass), *Salicornia* spp. (pickleweed), and *Juncus acutus* ssp. *leopoldii* (spiny rush) for their nesting habitat.

Groundwater-Related Threats

Groundwater conditions that deplete surface water discharge or alter salinity gradients within salt marshes can cause salt marshes to recede, thereby reducing this species' habitat and breeding success.

Hydrologic Indicators

This species relies upon interconnected surface waters in coastal environments. Monitoring salinity gradients and interconnected surface waters (e.g., shallow groundwater levels, groundwater gradients)

Critical Species Lookbook

in coastal discharge zones that support salt marshes and lagoons can help track light-footed Ridgway's rail habitat conditions.

References

DFW. 2019. State and federally listed endangered and threatened animals of California. Available from https://nrm.dfg.ca.gov/FileHandler.ashx?DocumentID=109390.

Rosencranz JA, et al. 2018. Rising tides: Assessing habitat vulnerability for an endangered salt marsh-dependent species with sea-level rise. Wetlands:1–16. Available from https://doi.org/10.1007/s13157-018-1112-8. USFWS. 2009. Light-footed clapper rail (*Rallus longirostris levipes*). Five-year review: Summary and evaluation. Available from https://www.fws.gov/carlsbad/SpeciesStatusList/5YR/20090810 5YR LFCR.pdf.

B-17 | Marbled Murrelet

Brachyramphus marmoratus

Protected Status

| Federal | State |
|------------|------------|
| Threatened | Endangered |

Reliance on Groundwater

Indirect. Marbled murrelets rely on oldgrowth coastal tree stands that may rely on groundwater in dense forests to nest.



© tombenson76, some rights reserved (CC BY-NC-ND 2.0)

Distribution in California

The marbled murrelet's California breeding range extends from the Santa Cruz Mountains north to the Oregon border. During the winter, they are found offshore from nesting stands, and a very few may be seen in the waters off Southern California.

Habitat

This species is seen near marine shorelines and sometimes in coastal bays. They spend most of their lives at sea except when nesting. At that time, they travel up to 30 m (48 km) inland to nest on the branches of large, moss-covered trees in old-growth forests, which provide the multiple canopy layers they require to successfully hatch and raise their young. When at sea, they are usually within 2 m (3.2 km) of the shoreline.

Associated Vegetation

The murrelets' nesting stands are predominantly composed of old-growth *Sequoia sempervirens* (coast redwood) and *Pseudotsuga menziesii* (Douglas-fir). During nesting season, their plumage turns a mottled brown to better blend in with their surroundings and avoid detection by predators such as the Steller's jay.

Groundwater-Related Threats

Groundwater conditions that are not supportive of coast redwood and Douglas-fir woodland communities could harm this species' required nesting habitat. Existing habitat is limited because of historical old-growth timber losses.

Hydrologic Indicators

This species spends most of its life on or near the ocean. Since their most crucial life process requires them to go inland to forested areas, marbled murrelets can be influenced by groundwater if it affects their old-growth forest nesting habitats and preferred vegetation. Monitoring shallow groundwater conditions that support large, old coast redwood and Douglas-fir can ensure the persistence of marbled murrelet nesting habitat. Additionally, monitoring plant cover with plots or a normalized difference vegetation index (NDVI) can be useful for diagnosing reduced vegetation production and habitat decline over time.

References

Center for Biological Diversity. 2019. Marbled murrelet. Available from

https://www.biologicaldiversity.org/species/birds/marbled murrelet/index.html.

NPS. 2017. Marbled murrelet: Redwood National and State Parks. Available from

https://www.nps.gov/redw/learn/nature/marbled-murrelet.htm.

USFWS. 2011. Species profile: Marbled murrelet. Available from

https://www.fws.gov/arcata/es/birds/mm/m murrelet.html.

USFWS. 2019. OFWO: Marbled murrelet. Available from https://www.fws.gov/oregonfwo/articles.cfm?id=149489445.

B-18 | Southwestern Willow Flycatcher

Empidonax traillii extimus

Protected Status

| Federal | State | |
|------------|------------|--|
| Endangered | Endangered | |

Reliance on Groundwater

Indirect. This flycatcher is reliant on groundwater-dependent riparian vegetation.



© Kelly Colgan Azar, Audubon

Distribution in California

Southwestern willow flycatchers breed along watercourses and canyon bottoms, as well as interior river bottoms, throughout Southern California and the Lower Colorado River.

Habitat

This species is found in bushes, willow thickets, brushy fields, and upland copses. It breeds in thickets of deciduous trees and shrubs, especially willows, or along woodland edges. Nest sites are typically located near slow-moving streams, or side channels and marshes with standing water and/or wet (surface-saturated) soils.

Associated Vegetation

The Southwestern willow flycatcher is associated with *Salix* spp. (willow), *Artemisia douglasiana* (mugwort), and other riparian vegetation.

Groundwater-Related Threats

These birds are vulnerable to riparian habitat and vegetation loss due to lowering of groundwater levels and overall reduction in water availability, particularly during breeding and nesting periods. Groundwater pumping that depletes surface water flow or disconnects rivers from groundwater is also detrimental to this species, due to the resulting habitat loss.

Hydrologic Indicators

This species relies on riparian vegetation and requires surface water or saturated soils near the nest sites. Monitoring shallow groundwater conditions that support riparian vegetation can help track Southwestern willow flycatcher habitat conditions. Additionally, monitoring plant cover with plots or a

Critical Species Lookbook

normalized difference vegetation index (NDVI) can be useful for diagnosing reduced vegetation production and habitat decline over time.

References

Hatten JR. 2016. A satellite model of Southwestern willow flycatcher (*Empidonax traillii extimus*) breeding habitat and a simulation of potential effects of tamarisk leaf beetles (*Diorhabda* spp.), Southwestern United States. USGS Open-File Report 2016–1120. Available from http://dx.doi.org/10.3133/ofr20161120.

McClure CJW, Johnson EA, Unnasch R. 2016. Southwestern willow flycatcher (*Empidonax traillii extimus*) (SWFL): Basic conceptual ecological model for the Lower Colorado River. Submitted to the Bureau of Reclamation, Boulder City, Nevada, by Sound Science, LLC, Boise, Idaho.

Sedgwick, JA. 2000. Willow flycatcher (*Empidonax traillii*), V2.0 in Poole AF, Gill FB, editors. The birds of North America. Cornell Lab of Ornithology, Ithaca, New York. Available from https://doi.org/10.2173/bna.533. **USFWS.** 2002. Southwestern willow flycatcher recovery plan. Albuquerque, New Mexico.

B-19 | Swainson's Hawk

Buteo swainsoni

Protected Status

| Federal | State |
|------------|------------|
| Not Listed | Threatened |

Reliance on Groundwater

Indirect. Swainson's hawks rely on groundwater-dependent vegetation in riparian woodland areas for nesting.

Distribution in California

The largest breeding population of this species is found in the Central Valley, with another smaller population in the Great Basin area in northeastern California. Isolated breeding populations are also known to occur in Shasta, Owens, and Antelope Valleys, as well as in the Mojave Desert.



Habitat

This species is found in relatively flat and open habitats. It nests in trees within riparian woodlands or small groves, and in scattered or isolated trees. The hawks forage within rangeland, grassland, disturbed fields, open desert, and particularly among low-growing crops in moderately cultivated areas. During the breeding season, this diurnal raptor is heavily reliant on low-growing agricultural crops as foraging habitat, particularly in the Central Valley.

Associated Vegetation

Swainson's hawk nesting trees in the Central Valley commonly include *Populus fremontii* (cottonwood), *Quercus* spp. (oak), *Salix* spp. (willow), *Platanus racemosa* (sycamore), *Juglans* spp. (walnut), and *Eucalyptus* spp. (eucalyptus). Preferred foraging habitat includes alfalfa, perennial grasslands, fallow fields, and dry-land and irrigated pasture.

Groundwater-Related Threats

Groundwater depletion that causes dieback of groundwater-dependent riparian vegetation (e.g., cottonwood, willow, oak, sycamore) can harm this species' nesting sites.

Hydrologic Indicators

Tracking shallow groundwater levels that support groundwater-dependent riparian vegetation can help monitor habitat conditions for this species. Additionally, monitoring plant cover with plots or a normalized difference vegetation index (NDVI) can be useful for diagnosing reduced vegetation production and habitat decline over time.

References

Audubon. 2019. Swainson's hawk. Available from https://www.audubon.org/field-guide/bird/swainsons-hawk#. Cornell Lab of Ornithology. 2017. Swainson's hawk. Available from

https://www.allaboutbirds.org/guide/Swainsons Hawk/id.

DFW. 2018. Swainson's hawks in California. Available from https://www.wildlife.ca.gov/Conservation/Birds/Swainson-Hawks.

B-20 | Tricolored Blackbird

Agelaius tricolor

Protected Status

| Federal | State | |
|------------|------------|--|
| Not Listed | Threatened | |

Reliance on Groundwater

Direct. Tricolored blackbirds rely on emergent vegetation for breeding and roosting in groundwater-dependent wetlands, particularly semipermanent wetlands. Irrigated pasture and some groundwater-dependent crops (especially alfalfa) provide extremely important foraging habitat for breeding colonies of this species.



© tombenson76, some rights reserved (CC BY-NC-ND 2.0)

Distribution in California

This blackbird is nearly endemic to California, and is found in remaining wetlands in Southern California, along the Central Coast, and in the northeastern parts of the state, with the majority of the population relying on Central Valley habitats.

Habitat

This species uses semipermanent and permanent wetlands with dense tracts of tall emergent vegetation for nesting, and upland habitat for both nesting and foraging. Upland nesting habitat includes groundwater-dependent grain crops (primarily silage associated with dairies). Foraging habitat includes groundwater-dependent crops and irrigated pasture.

Associated Vegetation

Tricolor blackbirds are associated with *Typha latifolia* (cattails), *Scirpus acutus* (tules), *Schoenoplectus californicus* (bulrush), *Salix exigua* (sandbar willow), and *Artemisia douglasiana* (mugwort), as well as grasslands and agricultural crops for foraging.

Groundwater-Related Threats

Groundwater conditions that deplete wetlands threaten this species' habitat. Loss of native wetlands and upland foraging habitat to agriculture and urbanization—for example, losses of formerly productive foraging habitats to perennial, woody crops such as nut trees and vines—combined with low

Critical Species Lookbook

reproductive success in native habitats and complete breeding failure in harvested agricultural fields, are the greatest threats. Drought and climate change also pose significant threats to the species because of their reliance on water to support nesting habitat and to enhance insect prey populations.

Hydrologic Indicators

| Hydrologic Parameter | Functional Range | Biological Rationale |
|-------------------------|-----------------------|---|
| Water Quantity | | |
| Surface Water Depth | 8–12 in (20–30 cm) | Colonies tend to form in wetlands when there is water underneath the cattail patches. Standing water of 8–12 in (20–30 cm) discourages predators such as foxes, raccoons, and skunks from entering the colony. Additionally, water underneath the nests helps keep the nestlings cool during hot spring days, giving them a better chance of fledging. |
| Vegetation Cover | >0.4 ha (400 m²) | Islands of cattails, with a stand width of at least 33–49 ft (10–15 m) wide, surrounded by open water to discourage predators from entering the colony. A 50:50 or 60:40 ratio of cattails to open water is desirable for most sites, allowing for larger stands of cattails with some waterways between stands. |
| Water Quality | | |
| Contaminants | <1.05 μg/L | Imidacloprid insecticides have been detected in 89 percent of water samples taken from rivers, creeks, and drains in agricultural regions of California, with 19 percent of samples exceeding the USEPA's guideline concentration of 1.05 μg/L. This suggests that the insecticide moves from treatment areas and may affect non-target aquatic insects. Little is known about the uptake of neonicotinoids from soil and water by non-target plants, or the downstream effect on non-target invertebrates. |

References

Clipperton N. 2018. Report to the Fish and Game Commission: A status review of the tricolored blackbird (*Agelaius tricolor*) in California. Available from https://nrm.dfg.ca.gov/FileHandler.ashx?DocumentID=154287.

Goulson D. 2013. Review: An overview of the environmental risks posed by neonicotinoid insecticides. Journal of Applied Ecology **50**:977-987.

Starner K, Goh KS. 2012. Detections of the neonicotinoid insecticide imidacloprid in surface waters of three agricultural regions of California, USA, 2010–2011. Bulletin of Environmental Contamination and Toxicology **88**:316-321.

B-21 | Western Snowy Plover

Charadrius nivosus nivosus

Protected Status

| Federal | State |
|------------|------------|
| Threatened | Not Listed |

Reliance on Groundwater

Indirect. Western snowy plovers primarily congregate on coastal beaches but can nest near wetlands that may be supported by groundwater.



© Kathy Cline, Audubon

Distribution in California

This species is found along the California coast from Damon Point, Washington, to Bahia Magdalena, Baja California, Mexico.

Habitat

These plovers breed above the high-tide line on coastal beaches, sand spits, dune-backed beaches, sparsely vegetated dunes, beaches at creek and river mouths, and salt pans at lagoons and estuaries. They tend to nest near the shore, but also near freshwater or brackish wetlands (e.g., river mouths, estuaries, and tidal marshes).

Associated Vegetation

The coastal beaches where this species is found usually have sparse vegetation. However, the birds use driftwood, kelp, and dune plants for nest cover.

Groundwater-Related Threats

Groundwater conditions that deplete wetland surface water can reduce the species' nesting habitat area. Groundwater pumping that depletes streamflow can also reduce sand delivery to beaches and degrade water quality.

Hydrologic Indicators

Monitoring shallow groundwater levels and interconnected surface water conditions for wetlands and nearby rivers that deposit sand to beaches can help track changes in the western snowy plover's required habitat conditions.

References

Hornaday K, Pisani I, Warne B. 2007. Recovery plan for the Pacific coast population of the western snowy plover (*Charadrius alexandrines nivosus*). USFWS. Available from

https://www.fws.gov/oregonfwo/documents/RecoveryPlans/Western Snowy Plover RP.pdf.

USFWS. 2007. Recovery plan for the western snowy plover. Federal Register **72**(184):54279–54280. Available from https://www.govinfo.gov/content/pkg/FR-2007-09-24/pdf/FR-2007-09-24.pdf.

USFWS. 2011. Endangered and threatened wildlife and plants; revised critical habitat for the Pacific Coast population of the western snowy plover. Federal Register **76**(55):16046–16145. Available from https://www.govinfo.gov/content/pkg/FR-2011-03-22/pdf/2011-4906.pdf.

B-22 | Western Yellow-Billed Cuckoo

Coccyzus americanus

Protected Status

| Federal | State |
|------------|------------|
| Threatened | Endangered |

Reliance on Groundwater

Indirect. This species is reliant on groundwater-dependent riparian vegetation for habitat.



© USFWS Mountain-Prairie, some rights reserved (CC BY 2.0)

Distribution in California

The western yellow-billed cuckoo is an uncommon-to-rare neotropical migrant species that breeds in deciduous woodlands around rivers and streams. It is found along the Eel River in Humboldt County, throughout large portions of the Sacramento River between Red Bluff and Colusa and in various tributaries, along the south fork of the Kern River upstream of Lake Isabella, and along the lower portion of the Colorado River. It is also occasionally found on the San Joaquin River and various tributaries as well as the Santa Clara, Santa Ana, Amargosa, and San Luis Rey Rivers in Southern California. The current population range is estimated to be approximately 30 percent of its historic extent.

Habitat

This riparian obligate species utilizes riparian evergreen and deciduous woodland and southwestern North American wash/scrub complexes, selecting young stands of colonizing vegetation to mature riparian forests for foraging and nesting.

Associated Vegetation

This cuckoo prefers densely foliated deciduous trees and shrubs in riparian forests and associated bottomland vegetation dominated by *Populus* spp. (cottonwood), *Salix* spp. (willow), or *Prosopis* spp. (mesquite), with *Juglans californica* (California black walnut), *Quercus lobata* (valley oak), *Plantus racemose* (California sycamore), and *Acer negundo* (boxelder) present. It prefers areas with dense understory thickets made up of *Vitus californica* (California grape), *Rubus* spp. (blackberry), *Toxicodendron diversilobum* (poison oak), *Urtica dioica* (stinging nettle), and *Artemisia douglasiana* (mugwort).

Groundwater-Related Threats

Groundwater depletion that causes dieback of groundwater-dependent riparian vegetation (e.g., cottonwood, willow, and valley oak) can fragment and reduce the western yellow-billed cuckoo's habitat.

Hydrologic Indicators

Monitoring shallow groundwater conditions that support riparian vegetation can help track western yellow-billed cuckoo habitat conditions. Additionally, monitoring plant cover with plots or a normalized difference vegetation index (NDVI) can be useful for diagnosing reduced vegetation production and habitat decline over time.

References

Dettling MD, Seavy NE. 2012. Yellow-billed cuckoo survey effort along the Sacramento and Feather Rivers, 2012. A progress report to the DFW, Grant #1182002. PRBO Conservation Science. PRBO Contribution #1915. **Laymon SA,** Halterman MD. 1987. Can the western subspecies of the yellow-billed cuckoo be saved from extinction? Western Birds **18**:19–25.

McClure CJW, Johnson EA, Unnasch R. 2015. Western yellow-billed cuckoo (Coccyzus americanus occidentalis) (YBCU): Basic conceptual ecological model for the Lower Colorado River. Submitted to the Bureau of Reclamation, Boulder City, Nevada, by Sound Science, LLC. Available from

https://www.lcrmscp.gov/reports/2015/g06 ybcu cem 2015.pdf.

USFWS. 2014. Endangered and threatened wildlife and plants; determination of threatened status for the western distinct population segment of the yellow-billed cuckoo (*Coccyzus americanus*). Final rule. Federal Register. Docket No. FWS–R8–ES–2013–0104; 4500030113.

B-23 | Yuma Ridgway's Rail

Rallus obsoletus yumanensis

Protected Status

| Federal | State | |
|-------------|------------------------------------|-----------------|
| ESA Listing | CESA Listing Fish & Game Code 5050 | |
| Endangered | Threatened | Fully Protected |



Reliance on Groundwater

Direct. This rail is reliant on shallow marshes with vegetative communities that may be supported by groundwater.

© Nigel Voaden

Distribution in California

Yuma Ridgway's rails are found in the Imperial Valley near the Salton Sea. They are also present along the Lower Colorado River on the California and Arizona border, and along the Alamo and New Rivers, as well as in seep marshes along the U.S.—Mexico border.

Habitat

Yuma Ridgway's rails depend on freshwater and alkali marshes with a mosaic of early successional emergent marsh vegetation and shallow open water.

Associated Vegetation

These birds are associated with wet substrates dominated by *Typha* spp. (cattails) and *Schoenoplectus* spp. (bulrush).

Groundwater-Related Threats

Groundwater conditions that deplete surface water in shallow marshes can result in a loss of nesting habitat in the surrounding vegetation and loss of shallow-water prey sources.

| Hydrologic Parameter | Functional Range | Biological Rationale |
|-------------------------|---------------------|---|
| Water Quantity | | |
| Surface Water Depth | <12 in (30.4 cm) | Yuma Ridgway's rails depend on habitat that includes interspersed areas of shallow open water for access to aquatic prey. |


References

USFWS. 2019. Yuma clapper rail. Available from

https://www.fws.gov/nevada/protected species/birds/species/yucr.html.

USFWS. 2019. Yuma clapper rail (Rallus longirostris yumanensis). Available from

https://ecos.fws.gov/ecp0/profile/speciesProfile?spcode=B00P.



Fish

F-1 | Chinook Salmon

Oncorhynchus tshawytscha

Protected Status

| Federal | State |
|--------------------------|----------------------------|
| Endangered | |
| (Sacramento River | |
| Winter-run | Endangered (Sacramento |
| Evolutionarily | River Winter-run ESU) |
| Significant Unit [ESU]); | |
| | Threatened |
| Threatened | (Central Valley Spring-run |
| (Central Valley Spring- | ESU) |
| run ESU & California | , |
| Coast ESU) | |



© Michael Jeffries, some rights reserved (CC BY-NC)

Reliance on Groundwater

Direct. Chinook salmon are reliant on groundwater-fed rivers to provide adequate water quality, temperature, and volume for upstream migration in the fall before rainfall elevates river flows, as well as for spawning and freshwater residency.

Distribution in California

These fish are found in larger watersheds from the Oregon border south to, and including, the Sacramento/San Joaquin river systems.

Habitat

Chinook exhibit two major life history patterns: one in which juveniles spend a relatively short time in fresh water, heading to estuaries or marine environments for the bulk of this phase of their lives, and one in which juveniles may spend more than a year maturing in freshwater. In either case, adult Chinook spawn in larger rivers and streams, where they require sufficient flows for migration and largely sediment-free gravel for spawning. Juveniles need deep pools, cool temperatures in warm months, and areas of refuge from high water velocities during the wet season (e.g., floodplains, backwaters, etc.). Water quality, including temperature and dissolved oxygen, is important for juveniles living in estuaries. Groundwater augmentation into streams provides important cold-water refugia, particularly for winterand spring-run juveniles in the Central Valley and foothills during hot, dry summer months.

Associated Vegetation

This species is associated with native riparian vegetation. During winter, submerged floodplain vegetation provides critical cover and food.

Groundwater-Related Threats

Groundwater pumping can have an adverse impact on the survival of this species by depleting surface water flows for upstream migration, impeding migration by disconnecting groundwater and surface water, destabilizing water temperatures by decreasing baseflow at spawning sites, and reducing riparian habitat.

Hydrologic Indicators

Given the large geographic range of Chinook salmon across California, it is best to develop site-specific, quantitative hydrological indicators. Please consult with NOAA Fisheries for more information on this species.

References

Moyle PB. 2002. Inland fishes of California. University of California Press, Berkeley.

NMFS. 2014. Recovery plan for the evolutionarily significant units of Sacramento River winter-run Chinook salmon and Central Valley spring-run Chinook salmon and the distinct population segment of California Central Valley steelhead. California Central Valley Area Office. Available from

https://www.westcoast.fisheries.noaa.gov/protected_species/salmon_steelhead/recovery_planning_and_implementation/california central valley/california central valley recovery plan documents.html.

NMFS. 2016. Final coastal multispecies recovery plan. NOAA Fisheries, West Coast Region, Santa Rosa, California. Available from

https://www.westcoast.fisheries.noaa.gov/publications/recovery planning/salmon steelhead/domains/north central california coast/Final%20Materials/vol. i chapter 1-8 coastal multispecies recovery plan.pdf.

F-2 | Clear Lake Hitch

Lavinia exilicauda chi

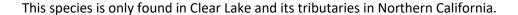
Protected Status

| Federal | State |
|--------------|------------|
| Under Review | Threatened |

Reliance on Groundwater

Direct. Clear Lake hitch are reliant on rivers that may be supported by groundwater.

Distribution in California



Habitat

Clear Lake hitch prefer to live in slow, warm water in lakes or in quiet river stretches.

Associated Vegetation

These fish are associated with aquatic vegetation.

Groundwater-Related Threats

Changing groundwater conditions that alter surface water flow and quality (temperature and salinity) can impair habitat and spawning conditions for this species.

Hydrologic Indicators

| Hydrologic Parameter | Functional Range | Biological Rationale |
|-------------------------|------------------------------|--|
| Water Quality | | |
| Salinity | <9 ppt | N/A |
| Temperature | Approximately 86°F (30°C) | This species is the most heat-tolerant of the Central Valley fish species. |



References

CalFish. 2017. Clear Lake hitch. Available from http://calfish.ucdavis.edu/species/?ds=698&uid=33. Center for Biological Diversity. 2017. Clear Lake hitch. Available from https://www.biologicaldiversity.org/species/fish/Clear_Lake hitch/index.html.

F-3 | Coho Salmon

Oncorhynchus kisutch

Protected Status

| Federal | State |
|--|--|
| Endangered (Central California Coast Evolutionarily Significant Unit [ESU]) | Endangered (Central California Coast ESU) |
| Threatened (Southern Oregon / Northern California Coasts ESU) | Threatened (Southern Oregon / Northern California Coasts ESU) |



© Mike Patterson, some rights reserved (CC BY-NC)

Reliance on Groundwater

Direct. Coho salmon rely on groundwater-fed rivers.

Distribution in California

This species is found in coastal watersheds from the Oregon border south to Aptos Creek (Santa Cruz County), California.

Habitat

Juvenile coho rear for about one year in low-gradient coastal river/stream channels characterized by low water temperatures, deep pools, abundant instream cover, and areas of slow water velocity. Adults spawn in low-gradient coastal rivers and streams, usually in clean gravel at the tails of pools.

Associated Vegetation

Coho are associated with native riparian species.

Groundwater-Related Threats

Groundwater conditions that alter groundwater baseflow into rivers can negatively affect coho salmon habitat. Juvenile salmonids generally require cold, clear, well-oxygenated water and adequate streamflow volume during their time in fresh water. Adult salmon similarly require adequate water quality and volume during their upstream migration. Groundwater pumping can have a negative impact on instream habitat by depleting streamflow volume and interrupting the influx of cold groundwater into the stream environment.

Given the large geographic range of coho salmon across California, it is best to develop site-specific quantitative hydrological indicators. Please consult with NOAA Fisheries for more information on coho salmon.

Reference

NOAA Fisheries. 2012. Final recovery plan for Central California Coast coho salmon evolutionarily significant unit. NOAA Fisheries, Southwest Region, Santa Rosa, California. Available from


https://www.westcoast.fisheries.noaa.gov/protected species/salmon steelhead/recovery planning and implementation/north_central_california_coast/central_california_coast_coho_recovery_plan.html.

F-4 | Colorado Pikeminnow

Ptychocheilus lucius

Protected Status

| Federal | State | |
|-------------|------------------------|--------------------------|
| ESA Listing | CESA Listing | Fish & Game Code 5050 |
| Endangered | Endangered and extinct | Fully Protected |



© J.E. Johnson, U.S. Fish and Wildlife Service

Reliance on Groundwater

Direct. Colorado pikeminnow are reliant on rivers that may be supported by groundwater, especially in river canyons with sandstone or limestone.

Distribution in California

This species is native to the Colorado River Basin. Construction of large dams has restricted its distribution to Utah and Colorado, although it is also believed to occur in San Bernardino County.

Habitat

The Colorado pikeminnow is a migratory species that spends its entire life in medium- to large-sized freshwater rivers. While juveniles prefer small, quiet backwaters, adults use various habitats including deep, turgid, strongly flowing waters, eddies, runs, flooded bottoms, or backwaters, as well as inundated lowlands. After spring runoff, these fish spawn in the fast-flowing rapids of deep canyons, where eggs stick to gravel substrate. The eggs hatch in 3 to 6 days and larvae drift downstream for over 62 m (100 km) to nursery habitat that has low, stable base flows in summer, fall, and winter to provide a supportive, warm, and productive nursery environment.

Associated Vegetation

No information was found on associated vegetation for this species.

Groundwater-Related Threats

Changes in groundwater conditions that alters baseflow to rivers can affect this species. Groundwater contamination is also deteriorating the water quality conditions needed for this species' habitat. For example, the Atlas Mills Tailings Pile on the north bank of the Colorado River near Moab, Utah, is releasing toxic discharges of pollutants (e.g., ammonia, uranium) through groundwater to the Colorado River. This part of the Colorado River was declared as critical habitat because it's one of the few areas that contains known spawning and rearing habitats for the Colorado pikeminnow.

| Hydrologic Parameter | Functional Range | Biological Rationale |
|-------------------------|-------------------------|---|
| Water Quality | | |
| Temperature | 68–71.6°F (20– 22°C) | This species is adapted to warm waters. It spawns during the summer (late June to early August). Eggs hatch at 68–71.6°F (20–22°C), but survival and hatching are best at 68°F (20°C). Spawning occurs after spring flows, in 64.4–73.4°F (18–23°C) temperatures. |

References

Fairchild JF, Allert AL, Poulton BC, Graham RV. 2002. A site-specific assessment for the impacts of ammonia on Colorado pikeminnow and razorback sucker populations in the upper Colorado River, adjacent to the Atlas mill tailings pile, Utah. USGS. Available from https://ecos.fws.gov/ServCat/DownloadFile/21449?Reference=22930.

Miller PS. 2018. Population viability analysis for the Colorado pikeminnow (*Ptychocheilus lucius*). An assessment of current threats to species recovery and evaluation of management alternatives. The Colorado Pikeminnow PVA Technical Team in coordination with Upper Colorado River Endangered Fish Recovery Program, San Juan Basin Recovery Implementation Program, and Conservation Planning Specialist Group. Available from http://www.coloradoriverrecovery.org/documents-publications/technical-reports/rsch/CPM_PVA_SuppInfo.pdf.

CalFish. 2019. Colorado pikeminnow. Available from http://calfish.ucdavis.edu/species/?uid=42&ds=698.

Upper Colorado River Endangered Fish Recovery Program. 2019. Colorado pikeminnow (*Ptychochelius lucius*). Available from: http://www.coloradoriverrecovery.org/general-information/the-fish/colorado-pikeminnow.html. USFWS. 2014. Colorado pikeminnow. Available from

https://www.fws.gov/nevada/protected species/fish/species/colorado pikeminnow.html.

USFWS. 2015. Colorado pikeminnow (=squawfish) (*Ptychocheilus lucius*). Available from https://ecos.fws.gov/ecp0/profile/speciesProfile?spcode=E00.

USFWS. 2019. Colorado pikeminnow. Available from https://www.fws.gov/fisheries/freshwater-fish-of-america/colorado pikeminnow.html.

Valdez R, Ryel R, Carothers S. 2002. Colorado pikeminnow (*Ptychocheilus lucius*) recovery goals. USFWS. Available from http://www.coloradoriverrecovery.org/documents-publications/foundational-documents/recoverygoals/Coloradopikeminnow.pdf.

F-5 | Cottonball Marsh Pupfish

Cyprinodon salinus milleri

Protected Status

| Federal | State |
|------------|------------|
| Not Listed | Threatened |

Reliance on Groundwater

Direct. This species is reliant on groundwaterfed surface water.



© Lonny Holmes, some rights reserved (CC BY-NC)

Distribution in California

Cottonball Marsh pupfish are found in Cottonball Marsh at the bottom of Death Valley, near Salt Creek.

Habitat

Cottonball Marsh pupfish primarily live in vegetation-lined pools surrounded by salt crusts and with highly variable temperature and salinity. These fish may find refuge for reproduction in the deeper water of pools during the high summer temperatures.

Associated Vegetation

These fish are associated with streams and channels bordered by *Distichlis spicata* (saltgrass), *Salicornia* spp. (pickleweed), and *Atriplex* spp. (saltbush).

Groundwater-Related Threats

Conditions that alter groundwater baseflow into streams can impair habitat conditions for this species and reduce the amount of suitable habitat for reproduction in the summer. Groundwater pumping can affect in-stream habitat by depleting streamflow volume, interrupting the influx of cold groundwater into the stream environment, and disrupting the tolerable salinity range for the pupfish, as well as a salinity gradient that supports associated vegetation.

| Hydrologic Parameter | Functional Range | Biological Rationale |
|-------------------------|-----------------------|---|
| Water Quantity | | |
| Surface Water Depth | <9.8 ft (3 m) | This species commonly lives within 6.6 ft (2 m) of water in the shallow marshes but may move to deeper waters (up to 9.8 ft/3 m) for reproductive refuge in the summer. |
| Water Quality | | |
| Salinity | 14–160 ppt | This species is tolerant of a wide range of salinity fluctuations, as its habitat is surrounded by salt crusts. |
| Temperature | 32-104°F (0- 40°C) | This species is highly tolerant of wide temperature fluctuations due to a shallow, variable habitat. |

References

CalFish. 2019. Cottonball Marsh pupfish. Available from http://calfish.ucdavis.edu/species/?uid=45&ds=698. **DFW.** 2019. Cottonball Marsh pupfish (*Cyprinodon salinus milleri*).

NatureServe. 2013. *Cyprinodon salinus.* The IUCN Red List of Threatened Species 2013: e.T62211A15362833. Available from https://www.iucnredlist.org/species/62211/15362833#habitat-ecology.

PICES. 2019. *Cyprinodon salinus milleri*. Available from https://pisces.ucdavis.edu/content/cyprinodon-salinus-milleri. Available from https://pisces.ucdavis.edu/content/cyprinodon-salinus-milleri.

F-6 | Delta Smelt

Hypomesus transpacificus

Protected Status

| Federal | State |
|------------|------------|
| Threatened | Endangered |

Reliance on Groundwater

Direct. This species relies on groundwater discharge to the Delta to the extent groundwater inflow affects freshwater outflow habitat variables important to the



© USFWS Pacific Southwest Region, some rights reserved (CC BY 2.0)

outflow habitat variables important to the species such as temperature, turbidity, and salinity.

Distribution in California

Endemic to California, the Delta smelt primarily lives in or just upstream of the mixing zone between fresh and saltwater in the upper San Francisco Bay-Delta. However, they can be found as high as the southern end of the Yolo Bypass during spawning and rearing season.

Habitat

Delta smelt live in the open waters of bays, tidal rivers, channels, and sloughs of the upper San Francisco Estuary. The majority of the population is migratory, moving in winter from higher salinity waters to spawn in freshwater in the spring, and rear in low salinity zones in summer and fall. A portion of the population resides year-around in freshwater.

Associated Vegetation

Delta smelt have no known specific aquatic plant associations. Their population is threatened by invasive aquatic plant species.

Groundwater-Related Threats

Groundwater management that decreases groundwater discharge to the upstream tributaries and into the Delta can negatively impact temperature and salinity conditions important to Delta Smelt spawning, rearing, and survival.

| Hydrologic Parameter | Functional Range | Biological Rationale |
|-------------------------|---------------------|---|
| Water Quality | | |
| Salinity | 0-7 ppt | Although a few Delta smelt have been detected at high salinities (up to 20 ppt), the majority of the population is found between 0 and 7 ppt, and young smelt are closely associated with 0.2-2 ppt salinity during rearing. High salinity is a species stressor. |
| Temperture | 7-18 C | Delta smelt spawn between 7-18 degrees Celsius, with optimal spawning temperature from 12-18 degrees Celsius. At temperatures above 20 degrees Celsius, Delta Smelt demonstrate physiological stress, and temperatures above 26 degrees Celsius are likely lethal to Delta smelt. |
| Turbidity | > 12 NTU | Delta smelt are generally not present in water with turbidity < 12 NTUs; the species avoids clear water likely as a function of predator avoidance. |

References

Baxter R, et al. 2010. 2010 Pelagic organism decline work plan and synthesis of results. Interagency Ecological Program for the San Francisco Estuary. Available from

https://water.ca.gov/LegacyFiles/iep/docs/FinalPOD2010Workplan12610.pdf.

Baxter R, et al. 2015. An updated conceptual model of Delta Smelt biology: our evolving understanding of an estuarine fish. Interagency Ecological Program for the San Francisco Bay/Delta Estuary Technical Report 90. Available from

https://water.ca.gov/LegacyFiles/iep/docs/Delta Smelt MAST Synthesis Report January%202015.pdf

Bennet, W.A. 2005. Critical assessment of the delta smelt population in the San Francisco Estuary, California. San Francisco Estuary and Watershed Science. Vol. 3, Issue 2 (September 2005), Article 1. Available from http://repositories.cdlib.org/jmie/sfnews/volw/iss2/art1.

CalFish. 2019. Delta smelt. Available from http://calfish.ucdavis.edu/species/?uid=27&ds=241.

Dege, M and Brown, LR. 2004. Effect of outflow on spring and summertime distribution and abundance of larval and juvenile fishes in the upper San Francisco Estuary. American Fisheries Society Symposium 39:49-65.

Jeffries, KM, et al. 2016. Effects of high temperatures on threatened estuarine fishes during periods of extreme drought. Journal of Experimental Biology, 219(11), pp.1705-1716.

Komoroske, LM, et al. 2015. Linking transcriptional responses to organismal tolerance reveals mechanisms of thermal sensitivity in a mesothermal endangered fish. Molecular Ecology 24:4960–4981.

Komoroske, LM, et al. 2016. Sublethal salinity stress contributes to habitat limitation in an endangered estuarine fish. *Evolutionary applications*, 9(8), pp.963-981.

Moyle PB, Brown LR, Durand JR, Hobbs JA. 2016. Delta smelt: Life history and decline of a once-abundant species in the San Francisco Estuary. San Francisco Estuary and Watershed Science. 14(2):1–24. Available from https://doi.org/10.15447/sfews.2016v14iss2art6.

NatureServe. 2014. *Hypomesus transpacificus*. The IUCN Red List of Threatened Species 2014: e.T10722A18229095. Available from http://dx.doi.org/10.2305/IUCN.UK.2014-3.RLTS.T10722A18229095.en. **Olswang M.** 2017. Delta smelt. DFW. Available from https://www.wildlife.ca.gov/Conservation/Fishes/Delta-Smelt.

Critical Species Lookbook

Sommer T, Mejia F. 2013. A place to call home: A synthesis of delta smelt habitat in the upper San Francisco Estuary. San Francisco Estuary and Watershed Science **11**(2). Available from https://escholarship.org/uc/item/32c8t244.

F-7 | Desert Pupfish

Cyprinodon macularius

Protected Status

| Federal | State |
|------------|------------|
| Endangered | Endangered |

Reliance on Groundwater

Direct. The desert pupfish relies on groundwater-fed springs.

Distribution in California



© California Department of Fish and Wildlife

As of 2018, natural populations of this species inhabited three streams, irrigation drains, and shoreline pools and the Salton Sea. Additionally, there were 14 refuge populations. These populations are entirely in California's inland deserts.

Habitat

These pupfish are found in shallow waters of freshwater springs and oases, small streams, outflow/river edge marshes, backwaters, and saline/brackish pools with sand/silt substrates, aquatic plant life, and limited surface flow. They also live in irrigation drains and saline/brackish lakes such as the Salton Sea. Pupfish are well-adapted to limited surface flow, which corresponds to higher salinity, higher temperature, and lower dissolved oxygen.

Associated Vegetation

This species uses aquatic vegetation commonly associated with springs and wetlands.

Groundwater-Related Threats

Groundwater conditions that alter discharge to surface waters can result in habitat loss or alteration for this species. In some waters, this has led to seasonal increases in salinity above the upper limits for desert pupilish and has reduced available spawning habitat.

| Hydrologic Parameter | Functional Range | Biological Rationale | |
|-------------------------|-----------------------|--|--|
| Water Quantity | 1 | | |
| Surface Water Depth | <3.5 ft (1 m) | The water depth identified here is associated with male-established breeding territories. Desert pupfish in the Salton Sea have been found at a depth of 7–8 ft (2.1–2.4 m). Preferred spawning depth for desert pupfish is approximately 7–9 in (18–22 cm). | |
| Water Quality | Water Quality | | |
| Salinity | 15–35 ppt | This salinity range corresponds with optimal growth rates. The lower end of the range is conducive to improved growth rates for older fish, whereas the higher end of the range may be more suitable for younger fish. Pupfish have been observed in waters with salinity as high as 68 ppm; however, high salinity duration tolerance and survival rates are unknown. | |
| Temperature | 70–85°F (22– 30°C) | This water temperature range supports adult fish spawning activities and encompasses optimal growth rates for both young and adult fish. Pupfish can withstand abrupt changes in temperature conditions but have an upper lethal tolerance of 108.3°F (42.4 ±0.2°C). | |
| Dissolved Oxygen | >0.1 ppm | The pupfish has a high tolerance for low dissolved oxygen and has been observed in waters with DO as low as 0.1 ppm; however, low DO duration tolerance and survival rates are unknown. | |

References

Carveth, CJ, Widmar AM, Bonar SA. 2006. Comparison of upper thermal tolerance of native and nonnative fish species in Arizona. Transactions of American Fisheries Society **135**(6):1433–1440.

Courtois LA, Hino S. 1979. Egg deposition of the desert pupfish, *Cyprinodon macularius*, in relation to several physical parameters. DFW **65**:100–105.

DFW. 2004. Salton Sea fisheries long-term monitoring. Quarterly report: Summer.

DFW. 2007. Salton Sea fisheries long-term monitoring. Quarterly report: Summer.

DFW. 2012. Desert pupfish. Available from https://www.wildlife.ca.gov/Regions/6/Desert-Fishes/Desert-Pupfish.

Keeney S. 2019. Annual Report: Pupfish activities under recovery; subpermit FWSCFWO-37-002. Report to the USFWS.

NatureServe. 2014. *Cyprinodon macularius*. The IUCN Red List of Threatened Species 2014: e.T62209A82961225.

http://dx.doi.org/10.2305/IUCN.UK.2019-2.RLTS.T62209A82961225.en.

USFWS. 1986. Endangered and threatened wildlife and plants: Determination of endangered status and critical habitat for the desert pupfish. Federal Register **51**(61):10842–10851. Available from

https://ecos.fws.gov/docs/federal register/fr1102.pdf.

USFWS. 1993. Desert pupfish recovery plan. Available from https://ecos.fws.gov/docs/recovery plan/931208b.pdf. **USFWS.** 2010. Desert pupfish: 5-Year Review:Summary and Evaluation. Available from

https://ecos.fws.gov/docs/five_year_review/doc3573.pdf.

F-8 | Eulachon

Thaleichthys pacificus

Protected Status

| Federal | State |
|------------|------------|
| Threatened | Not Listed |

Reliance on Groundwater

Direct. This species is reliant on estuaries and lower reaches of rivers that are likely to be supported by groundwater.



© Watershed_Watch, some rights reserved (CC BY-NC-ND 2.0)

Distribution in California

The eulachon was historically found from the San Francisco Bay Area north to the Oregon border. Currently, its observed range includes the lower riverine reaches from the Mad River to the Oregon border, although the Klamath River population is considered the only sub-population within the southern Distinct Population Segment. The Klamath, Redwood, and Mad Rivers contain designated critical habitat for the southern Distinct Population Segment.

Habitat

Adult fish inhabit the marine environment (along continental shelves, between 65–656 ft (20–200 m) and return to spawn within estuaries and the lower reaches of rivers. Spawning is initiated by high tides and flows.

Associated Vegetation

Eulachon prefer detritus and habitat containing sand or pea-gravel. They will seldom be found more than a few miles inland.

Groundwater-Related Threats

Groundwater conditions that alter surface water flow and depth can have a negative impact on water quality and quantity requirements for eulachon spawning.

| Hydrologic Parameter | Functional Range | Biological Rationale |
|-------------------------|-------------------------|---|
| Water Quality | | |
| Salinity | <16 ppt | Salinity greater than 16 ppt is lethal to eggs. |
| Temperature | 39.2–42.8°F (4– 6°C) | Spawning migration is initiated when temperatures are above 39.2°F (4°C) but slows or stops outside the range of 39.2–46.4°F (4–8°C); extended temperatures over 42.8°F (6°C) are lethal to eggs. |

References

CalFish. 2018. Eulachon. Available from

https://www.calfish.org/FisheriesManagement/SpeciesPages/Eulachon.aspx.

Natureserve. 2013. *Thaleichthys pacificus*. The IUCN Red List of Threatened Species Red List 2013:

e.T202415A18236183. Available from https://www.iucnredlist.org/species/202415/18236183.

PICES. 2014. Eulachon. Available from https://pisces.ucdavis.edu/content/thaleichthys-pacificus.

NMFS. 2016. Endangered species act recovery plan for the southern distinct population segment of Eulachon (*Thaleichthys pacificus*). NOAA Fisheries, West Coast Region. Available from

https://www.westcoast.fisheries.noaa.gov/publications/protected_species/other/eulachon/draft_eulachon_plan_oct202016.pdf.

F-9 | Green Sturgeon

Acipenser medirostris

Protected Status

| Federal | State |
|------------|------------|
| Threatened | Not Listed |

Reliance on Groundwater

Direct. This species relies on surface water flows that may be supported by groundwater.



© USFWS Pacific Southwest Region, some rights reserved (CC PDM 1.0)

Distribution in California

Green sturgeon can be found in marine and estuarine waters from the Bering Sea in Alaska to Baja California, Mexico. In California, they occur in riverine environments from the Sacramento River northward to the California border. Spawning populations are known to live in both the Klamath and Sacramento River Basins.

Habitat

This anadromous species spends most of its life at sea but returns to freshwater to spawn. Young fish may remain in these freshwater environments for up to two years. Adults spawn in fast, deep water during the first half of the year. Post-spawn adults then move back down the river during the fall and reenter the ocean.

Associated Vegetation

The associated vegetation for this species is unknown.

Groundwater-Related Threats

Groundwater conditions that either temporarily or permanently alter surface water flows can have a negative impact on the spawning capabilities of this fish and decrease its population.

Hydrologic Indicators

There are no reported values for groundwater requirements for this species. However, monitoring shallow groundwater levels near interconnected surface waters can ensure this species' habitat is not being adversely affected by groundwater conditions.

References

CalFish. 2018. Green sturgeon. Available from

 $\underline{https://www.calfish.org/FisheriesManagement/SpeciesPages/GreenSturgeon.aspx.}$

Moyle P. 2002. Inland fishes of California. University of California Press, Berkeley.

NOAA Fisheries. 2017. Green sturgeon. Available from

https://www.westcoast.fisheries.noaa.gov/protected_species/green_sturgeon/green_sturgeon_threats.htm.

USFWS. 2006. Species profile: Green sturgeon. Available from

https://ecos.fws.gov/ecp0/profile/speciesProfile?sId=2329#crithab.

F-10 | Lahontan Cutthroat Trout

Oncorhynchus clarkii henshawi

Protected Status

| Federal | State |
|------------|------------|
| Threatened | Not Listed |

Reliance on Groundwater

Direct. This species is reliant on surface water likely to be supported by groundwater.



© Sean J. Barry

Distribution in California

This fish is found in the Lahontan drainage basin of northeastern California. Its range extends from the Sierra Nevada crest in California northeast to Nevada. In California, the historic range includes Lake Tahoe, and the Carson, Truckee, and Walker River Basins. The only remaining indigenous population in California is in Independence Lake and By-Day Creek, a tributary of the Walker River system.

Habitat

Lahontan cutthroat trout are found in cold water habitats ranging from high-elevation mountain streams to low-elevation desert lakes. Spawning, which depends on stream flow, occurs between February and July.

Associated Vegetation

These trout are found in well-vegetated stream banks and are also associated with cottonwood forests.

Groundwater-Related Threats

Groundwater conditions that alter stream flow and temperature can negatively affect habitat conditions for this species.

| Hydrologic Parameter | Functional Range | Biological Rationale |
|---------------------------|-----------------------------|---|
| Water Quality | | |
| Temperature | <78.8–83.3°F (26–28.5°C) | The maximum daily temperature associated with trout occurrence ranged from 66–83.3°F (18.9–28.5°C), with occurrence more likely at <78.8°F (26°C). This species begins to show acute stress at warm temperatures (>71.6°F/22°C). Their absence from warmer-temperature waters may be due to emigration to cooler sites or mortality from higher temperatures. |
| Alkalinity | <3,000 mg/L | N/A |
| Total Dissolved Solids | <16,000 mg/L | N/A |

References

Bureau of Reclamation. 2011. Environmental impact assessment: Independence Lake spillway fish barrier.

Available from https://www.usbr.gov/mp/nepa/includes/documentShow.php?Doc ID=8221.

CalFish. 2019. Lahontan cutthroat trout. Available from http://calfish.ucdavis.edu/species/?uid=77&ds=698.

DFW. 2019. Lahontan cutthroat trout (*Oncorhynchus clarkii henshawi*). Available from https://www.wildlife.ca.gov/Conservation/Fishes/Lahontan-Cutthroat-Trout.

Dunham J, Schroeter R, Rieman B. 2003. Influence of maximum water temperature on occurrence of Lahontan cutthroat trout within streams. Northern American Journal of Fisheries Management 23:1042–1049. Available from https://www.fs.fed.us/rm/pubs_other/rmrs_2003_dunham_j001.pdf.

USFWS. 2003. Short-term action plan for Lahontan cutthroat trout (*Oncorhynchus clarkii henshawi*) in the Truckee River Basin. Truckee River Basin Recovery Implementation Team. Available from

https://www.fws.gov/lahontannfhc/fish/lahontan cutthroat trout/documents/final trit.pdf.

USFWS. 2013. Lahontan cutthroat trout (*Oncorhynchus clarkii henshawi*). Available from

https://www.fws.gov/lahontannfhc/fish/lahontan cutthroat trout/lct.html.

USFWS. 2014. Lahontan cutthroat trout (*Oncorhynchus clarkii henshawi*). Available from https://www.fws.gov/nevada/protected species/fish/species/lct.html.

Western Native Trout Initiative. 2006. Lahontan cutthroat trout (*Oncorhynchus clarkii henshawi*). Western Native Trout Assessment Report. Available from http://www.westernnativetrout.org/media/trout/lahontan-cutthroat-assessment.pdf.

F-11 | Longfin Smelt

Spirinchus thaleichthys

Protected Status

| Federal | State |
|------------|------------|
| Not Listed | Threatened |



© Jacob Stagg, some rights reserved CC BY-NC

Reliance on Groundwater

Direct. These fish rely directly on groundwater

discharge that supports estuarine wetlands and sloughs used by the species for spawning, feeding and rearing. Positive freshwater outflow in the San Francisco Estuary is associated with increased longfin smelt abundance.

Distribution in California

Longfin smelt are found throughout northern and central California from Moss Landing Harbor up to Lake Earl near the California-Oregon Border. Longfin smelt spawn and rear in the San Francisco Estuary, which encompasses South San Francisco Bay upstream through the Sacramento-San Joaquin Delta, and in Humboldt Bay and the Eel and Klamath River Estuaries.

Habitat

These smelt depend on a diverse range of habitats, including offshore areas, coastal lagoons, bays, estuaries, sloughs, and freshwater rivers and streams. Longfin smelt are euryhaline and able to tolerate a variety of salinity in their habitats, from completely freshwater to marine. Longfin smelt can inhabit the San Francisco Estuary throughout their lives but may also inhabit local coastal areas particularly during warm periods of summer and fall. Nursery habitat in the San Francisco Estuary for young is in low salinity waters (~ 2-4 ppt).

Associated Vegetation

Longfin smelt are associated with aquatic estuarine and tidal marsh vegetation, which may act as a substrate for egg attachment during spawning periods.

Groundwater-Related Threats

Decreased freshwater outflow to the San Francisco Estuary correlates with decreased Longfin Smelt abundance. Groundwater management that decreases groundwater discharge to the San Francisco Estuary can negatively impact temperature and salinity conditions important to Longfin Smelt spawning, rearing, and survival.

| Hydrologic Parameter | Functional Range | Biological Rationale |
|-------------------------|---|---|
| Water Quality | | |
| Temperature | Adults: <64°F (17.8°C) Juveniles: <73°F (22.8°C) | Longfin smelt have a low tolerance for warm waters. Water diversion and drought may lead to increased water temperatures, threatening this species' survival. |
| Salinity | 0-32 ppt | Longfin smelt reside in estuaries of this salinity range, as these smelt are euryhaline and anadromous and can tolerate a range of salinities. Spawning occurs preferentially in freshwater and areas of low salinity. In the San Francisco Estuary, young rear in low salinity and move to higher salinity areas downstream and into the ocean as Bay and Delta water temperatures rise in the summer. |

References

Alaska Department of Fish and Game. 2019. Longfin smelt. Available from

http://www.adfg.alaska.gov/index.cfm?adfg=longfinsmelt.main.

Baxter, R. 1999. Osmeridae. Pages 179-216 in Orsi, J. editor. Report on the 1980-1995 fish, shrimp, and crab sampling in the San Francisco Estuary, California. Interagency Ecological Program for the Sacramento-San Joaquin Estuary. IEP Technical Report 63. Department of Water Resources, Sacramento, California.

Garwood, RS. 2017. Historic and contemporary distribution of Longfin Smelt (Spirinchus thaleichthys) along the California coast. California Fish and Game 103(3):96-117.

Hobbs, JA, et al. 2010. The use of otolith strontium isotopes (87Sr/86SR) to identify nursery habitat for a threatened estuarine fish. Environmental Biology of Fishes 89:557-569.

Kimmerer, WJ, et al. 2009. Is the response of estuarine nekton to freshwater flow in the San Francisco Estuary explained by variation in habitat volume? Estuaries and Coasts 32(2):375-389.

Solano County Water Agency. 2012. Longfin smelt. Available from

http://www.scwa2.com/home/showdocument?id=752.

USFWS. 2017. Longfin smelt. Available from

https://www.fws.gov/sfbaydelta/EndangeredSpecies/Species/Accounts/LongfinSmelt/LongfinSmelt.htm.

USFWS. 2018. Longfin smelt. Available from

https://www.wilhttps://www.fws.gov/cno/es/speciesinformation/longfin.html.

F-12 | Lost River Sucker

Deltistes luxatus

Protected Status

| Federal | State | |
|-------------|--------------|--------------------------|
| ESA Listing | CESA Listing | Fish & Game Code 5050 |
| Endangered | Endangered | Fully Protected |

Reliance on Groundwater

Direct. The Lost River sucker is reliant on shallow surface waters that may be supported by groundwater.



© U.S. Geological Survey

Distribution in California

Regular Lost River sucker spawning occurs only in Clear Lake Reservoir. There have also been sightings in the Klamath Basin in Northern California.

Habitat

The Lost River sucker lives in stream and river, lake, marsh, and shoreline habitats. It spends the spring over gravel substrates in habitats less than 4.3 ft (1.3 m) deep in tributary streams and rivers. Larvae spend relatively little time in streams or rivers before drifting downstream to lakes by mid-summer. Larval habitat is generally along relatively shallow shorelines. Juveniles live in a wide variety of near- and offshore habitats, including emergent wetlands and non-vegetated areas. Adults are usually found in open water habitats.

Associated Vegetation

Emergent vegetation on shorelines provides cover from predators, protection from currents and turbulence, and abundant food, with algae as a known food source.

Groundwater-Related Threats

Groundwater conditions that alter surface water flow and quantity in lakes and rivers can have an adverse impact on the shallow waters and emergent vegetation that this species depends on for protection and food.

| Hydrologic Parameter | Functional Range | Biological Rationale |
|-------------------------|---------------------|--|
| Water Quality | | |
| Dissolved Oxygen | 1.4–1.58 mg/L | Dissolved oxygen below this level can lead to asphyxiation for adults. Oxygen levels are threatened during degrading algal blooms. |

References

NatureServe. 2013. *Deltistes luxatus*. The IUCN Red List of Threatened Species 2013: e.T6338A15362648. Available from http://dx.doi.org/10.2305/IUCN.UK.2013-1.RLTS.T6338A15362648.en.

Saiki MK, Monda DP, Bellerud BL. 1999. Lethal levels of selected water quality variables to larval and juvenile Lost River and shortnose suckers. Environmental Pollution 105(1):37–44. Available from https://doi.org/10.1016/S0269-7491(98)00212-7.

USFWS. 2012. Revised recovery plan for the Lost River sucker (*Deltistes luxatus*) and shortnose sucker (*Chasmistes brevirostris*). Pacific Southwest Region, Sacramento, California. Available from https://www.fwspubs.org/doi/suppl/10.3996/022016-JFWM-011/suppl_file/fwma-08-01-24_ref+s06.pdf.

F-13 | Modoc Sucker

Catostomus microps

Protected Status

| Federal | State | |
|-----------------------------|--------------|--------------------------|
| ESA Listing | CESA Listing | Fish & Game Code 5050 |
| Delisted due to recovery | Endangered | Fully Protected |

71 01 6 8

© USFWS Pacific Southwest Region, some rights reserved (CC BY 2.0)

Reliance on Groundwater

Direct. This species relies in streams that are likely to be supported by groundwater.

Distribution in California

The Modoc sucker's historical range consisted of Northern California streams that crossed into Oregon. Today, they can be found in the Modoc National Forest and bordering waterways.

Habitat

These fish prefer streams with a moderate gradient and extensive muddy or rocky bottoms, which they use to seek refuge from predation. When snowmelt increases water flow, they move to tributaries to begin spawning.

Associated Vegetation

No associated vegetation is listed for the Modoc sucker.

Groundwater-Related Threats

Groundwater conditions that alter streams' high spring flows and low summer flows can adversely affect spawning and survival for this species. A significant amount of groundwater is needed to keep the temperature and flow rates within this species' functional range. Cool water temperatures are required for spawning, so groundwater reliance will increase if snowmelt or surface water conditions change.

| Hydrologic Parameter | Functional Range | Biological Rationale |
|-------------------------|--|---|
| Water Quantity | | |
| Flow | High spring flows and low summer flows are needed at stream headwaters. | These flow conditions are necessary for maintaining spawning and habitat conditions. |
| Water Quality | | |
| Temperature | <77°F (25°C) headwaters are this species' usual habitat. After the snow melts in April, they move into tributary streams (55.4– 60.8°F/13–16°C). | These temperature conditions are necessary for maintaining spawning and habitat conditions. |

References

CalFish. 2019. Fish species: Modoc sucker. Available from http://calfish.ucdavis.edu/species/?uid=93&ds=698. PICES. 2014. Modoc sucker. Available from https://pisces.ucdavis.edu/content/catostomus-microps. USFWS. 2015. Species profile: Modoc sucker (*Catostomus microps*). Available from https://ecos.fws.gov/ecp0/profile/speciesProfile?spcode=E053.

F-14 | Mohave Tui Chub

Gila bicolor mohavensis

Protected Status

| Federal | State |
|------------|------------|
| Endangered | Endangered |

Reliance on Groundwater

Direct. The Mohave tui chub is reliant on surface water that may be supported by groundwater.



© Desert Landscape Conservation Cooperative, some rights reserved (CC BY 2.0)

Distribution in California

While this species was previously found in the Mojave River, the Mohave tui chub can now only be found in highly modified refuge sites in San Bernardino County.

Habitat

This species lives in pools and sloughs.

Associated Vegetation

The chub is associated with *Salicornia* spp. (pickleweed), *Typha* spp.(cattails), *Juncaceae* spp.(rushes), *Distichlis spicata* (saltgrass), and *Tamarisk* spp. (salt cedar).

Groundwater-Related Threats

Groundwater conditions that alter surface water regimes can impact this species' habitat.

Hydrologic Indicators

| Hydrologic Parameter | Functional Range | Biological Rationale |
|-------------------------|----------------------------|---|
| Water Quantity | | |
| Surface Water Depth | Present (>1.6 ft/0.5 m) | Sufficient water is required to support habitat conditions. |

References

DFW. 2018. Mohave tui chub. Available from https://www.wildlife.ca.gov/Regions/6/Desert-Fishes/Mohave-Tui-Chub.

NPS. 2015. Mohave tui chub. Available from https://www.nps.gov/moja/learn/nature/mojave-tui-chub.htm. USFWS. 2014. Species profile for Mohave tui chub (*Gila bicolor mohavensis*). Available from https://ecos.fws.gov/ecp0/profile/speciesProfile?spcode=E00Q.

F-15 | Owens Pupfish

Cyprinodon radiosus

Protected Status

| Federal | State | |
|-------------|--------------|--------------------------|
| ESA Listing | CESA Listing | Fish & Game Code 5050 |
| Endangered | Endangered | Fullly Protected |

© California Department of Fish and Wildlife, some rights reserved (CC BY

2 01

Reliance on Groundwater

Direct. The Owens pupfish relies on spring-fed pools and other surface waters that are likely to be supported to groundwater.

Distribution in California

This species is endemic to the Owens Valley. There are five discrete populations remaining, including those in Fish Slough.

Habitat

The Owens pupfish's historical habitat included spring pools, sloughs, irrigation ditches, swamps, and flooded pastures in the Owens Valley, from Fish Slough in Mono County to Owens Lake near Lone Pine in Inyo County. Remaining populations rely on habitats that are free of non-native predators, aquatic vegetation, and silt- or sand-covered bottom, spring-fed pools.

Associated Vegetation

This species is associated with aquatic vegetation common in springs, sloughs, and swamps.

Groundwater-Related Threats

Groundwater conditions that deplete spring-fed pools and interconnected surface waters threaten this species' habitat.

| Hydrologic Parameter | Functional Range | Biological Rationale |
|-------------------------|-----------------------|--|
| Water Quality | | |
| Temperature | 50–77°F (10– 25°C) | This represents the range of temperatures in which pupfish were historically found in abundance. |

References

CalFish. Owens pupfish. Available from http://calfish.ucdavis.edu/species/?uid=105&ds=698.

DFW. Owens pupfish. Available from https://www.wildlife.ca.gov/Regions/6/Desert-Fishes/Owens-pupfish.

 $\textbf{Nature Serve.}\ 2013.\ \textit{Cyprinodon radiosus}.\ \textit{The IUCN Red List of Threatened Species 2013}: e. T6164A15363754.$

 $Available\ from\ \underline{http://dx.doi.org/10.2305/IUCN.UK.2013-1.RLTS.T6164A15363754.en.}$

USFWS. 1967. Native fish and wildlife: Endangered species. Federal Register **32**(48):4001. Available at: https://ecos.fws.gov/docs/federal register/fr18.pdf.

F-16 | Owens Tui Chub

Siphateles bicolor snyderi

Protected Status

| Federal | State |
|------------|------------|
| Endangered | Endangered |

Reliance on Groundwater

Direct. Groundwater provides water to isolated springs and the headwaters of streams in the Owens Basin.



© Nick Buckmaster, California Department of Fish and Wildlife

Distribution in California

This species is endemic to Owens Basin (Owens, Round, and Long Vallies) of Mono and Inyo Counties. Historically, populations existed in Owens River from Long Valley to Lone Pine; tributaries near Owens River in Long Valley and Owens Valley, Fish Slough; and irrigation ditches and ponds near Bishop, Big Pine, and Lone Pine. Currently, populations exist in Little Hot Creek Pond, Hot Creek Headwaters, Sotcher Lake, Upper Owens Gorge, White Mountain Research Station, and Mule Spring.

Habitat

The Owens tui chub lives in slow-moving waters with lots of submerged vegetation for cover, habitat, and food. Morphology, swimming, and behavior suggest that this species is not adapted to moving through rapid waters. Rather, their movement requires the presence of vegetation beds, so high-velocity areas are encountered only briefly.

Associated Vegetation

The species needs plants for predator avoidance, reproduction, food, and reduced water velocity. Aquatic vegetation is important for plant food and habitat for aquatic invertebrates (their main food). They use *Chara* spp. (muskgrass) and *Typha* spp. (cattails) in Little Hot Creek Pond; *Salix* spp. (willow), *Typha* spp., *Urtica* spp. (stinging nettle), *Rosa californica* (wild rose), *Potamogeton* spp. (pondweed) and grasses in Owens Gorge; and *Populus* spp. (cottonwood) in White Mountain Research Stations. They also use *Nasturtium officinale* (watercress), *Azolla filiculoides* (water fern), *Lemna* spp. (duckweed), pondweed, *Ranunculus aquatilis* (aquatic buttercup), and *Elodea canadensis* (elodea) in Hot Creek Headwaters.

Groundwater-Related Threats

Groundwater conditions that reduce flows to isolated springs and the headwaters of Owens Basin can reduce the aquatic habitat for this species.

Hydrologic Indicators

| Hydrologic Parameter | Functional Range | Biological Rationale |
|-------------------------|---|--|
| Water Quantity | | |
| Base Flow | In 1997, LADWP was ordered to release 40 cfs in lower Owens River. | Release increased habitat (runs, riffles, and pools), which did not benefit the Owens tui chub, and instead, benefited non-native species. |
| Water Quality | | |
| Temperature | Variable: Typically constant at 59°F (15°C); Spring sites (57– 64°F/13.9–17.8°C), hot springs (70– 77°F/21.1–25°C), river (36–78°F/2.2– 25.6°C) | Spawning is triggered by warming water temperatures; eggs hatch earlier in warmer water. |
| рН | 6.6–8.9 | N/A |
| Dissolved Oxygen | 5–9.3 mg/l or ppm | N/A |
| Alkalinity | 68-88.4 ppm | N/A |

References

Dudek & ICF International. 2012. Owens tui chub (*Siphateles bicolor snyderi* = *Gila bicolor snyderi*). Draft Appendix B: Species profile. Available from

https://www.drecp.org/documents/docs/baseline biology report/10 Appendix B Species Profiles/10c Fish/Ow ens Tui Chub.pdf.

USFWS. 2009. Owens tui chub (*Siphateles bicolor snyderi* = *Gila bicolor snyderi*). Five-year review: Summary and evaluation. Ventura Fish and Wildlife Office. Available from https://www.fwspubs.org/doi/suppl/10.3996/022013-jfwm-018.s2.pdf.

F-17 | Paiute Cutthroat Trout

Oncorhynchus clarkii seleniris

Protected Status

| Federal | State |
|------------|------------|
| Threatened | Threatened |

Reliance on Groundwater

Direct. This species is reliant on stream pools that are likely supported by groundwater.

Distribution in California

Paiute cutthroat trout are native to Silver King Creek and tributaries in the headwaters

Nevada and two in the White Mountains.

© California Department of Fish and Wildlife, some rights reserved (CC BY 2.0)

of the East Fork Carson River drainage. There are also two out-of-basin populations in the central Sierra

Habitat

These trout depend on cool, well-oxygenated waters. Stream pool habitat in low-gradient meadows with overhanging banks and abundant vegetation are preferred by adults. Pools are also important as winter refuge and juvenile habitat.

Associated Vegetation

Paiute cutthroat trout are associated with riparian stream vegetation, which provides overhead cover.

Groundwater-Related Threats

Groundwater conditions that deplete surface water in streams can impair juvenile habitat and impede hydrologic connections between populations, which reduce the species' long-term survival.

146 August 2019

| Hydrologic Parameter | Functional Range | Biological Rationale |
|-------------------------|---------------------------|---|
| Water Quality | | |
| Temperature | Less than 35.6°F (2°C) | |
| рН | 6.5–8.5 | Paiute cutthroat trout require high-elevation streams with these specific temperature, pH, and oxygen conditions to support growth and high survival. |
| Dissolved Oxygen | >8 mg/L | |

References

DFW. 2019. Paiute cutthroat trout. Available from https://www.wildlife.ca.gov/Conservation/Fishes/Paiute-Cutthroat-Trout.

Moyle PB. 2002. Inland fishes of California. Available from

https://www.waterboards.ca.gov/water issues/programs/tmdl/records/state board/1998/ref2608.pdf.

USFWS. 2014. Paiute cutthroat trout. Available from

https://www.fws.gov/nevada/protected species/fish/species/pct.html.

F-18 | Razorback Sucker

Xyrauchen texanus

Protected Status

| Federal | State |
|------------|------------|
| Endangered | Endangered |



Reliance on Groundwater

© USFWS Mountain Prairie, some rights reserved (CC BY 2.0)

Direct. This species is reliant on rivers and lakes that may be supported by groundwater.

Distribution in California

Razorback suckers are endemic to the Colorado River Basin and can be found in the backwaters, ponds, impoundments, and mainstem of the lower Colorado River, where it borders California and Arizona. This species remains in this portion of its native range through intensive stocking efforts. No naturally propagating populations are left in California.

Habitat

The razorback sucker occupies freshwater habitats. In general, adults can be found in rivers that include deep runs, eddies, backwater, and flooded off-channel environments in the spring. In the summer, they live in runs and pools, often in shallow water associated with submerged sandbars. In the winter, their habitats include low-velocity runs, pools, and eddies. For spawning, they favor rivers over cobble, gravel, and sand substrates with water temperature typically greater than 57.2°F (14°C). The razorback sucker is also known to occur in reservoirs with rocky shoals and shorelines. Juveniles require areas of quiet, warm, shallow water, such as backwaters and coves or reservoir shoreline areas.

Associated Vegetation

This species can usually be found in areas of sparse vegetation and has no major reliance on or association with any plant species. Frightened juveniles will hide in dense vegetation if living in cove environments, but gradually outgrow that trait.

Groundwater-Related Threats

Groundwater conditions that deplete surface water in rivers and lakes can impair habitat conditions for this species. Groundwater contamination can also affect their growth.

| Hydrologic Parameter | | Functional Range | Biological Rationale |
|-------------------------|----------|---|---|
| Water Quality | | | |
| Temperature | | vae: 50–79.9°F (10– 26.6°C) ults: 71.6–77°F (22– 25°C) | Best suited for spawning; larvae are found in temperatures in this range. |
| рН | | 6–9 | N/A |
| Dissolved Oxygen | 2–6 mg/L | | Dissolved oxygen below 2 mg/L results in more than 50 percent mortality. |
| Salinities | 20 | ,000–23,000 μS/cm | Salinity outside this range leads to at least 50 percent mortality. |

References

CalFish. 2019. Fish species: razorback sucker. Available from http://calfish.ucdavis.edu/species/?ds=698&uid=120. Fairchild JF, Allert AL, Sappington LC, Waddell B. 2005. Chronic toxicity of un-ionized ammonia to early life-stages of endangered Colorado pikeminnow (*Ptychocheilus lucius*) and razorback sucker (*Xyrauchen texanus*) compared to the surrogate fathead minnow (*Pimephales promelas*). Archives of Environmental Contamination and Toxicology 49(3):378-384.

Mueller G, Marsh P. 1998. Post-stocking dispersal, habitat use, and behavioral acclimation of juvenile razorback suckers (*Xyrauchen texanus*) in two Colorado River reservoirs. Open-File Report, USGS. Available from https://pubs.usgs.gov/of/1998/0301/report.pdf.

NatureServe. 2013. *Xyrauchen texanus*. The IUCN Red List of Threatened Species 2013: e.T23162A19032625. Available from http://dx.doi.org/10.2305/IUCN.UK.2013-1.RLTS.T23162A19032625.en.

Stahli J, McAbee K, Chart T, Albrecht B, Kegerries R, Keenan S, Mohn H, Rogers R. 2018. Species status assessment report of the razorback sucker *Xyrauchen texanus*. USFWS. Available from

http://www.coloradoriverrecovery.org/documents-publications/foundational-documents/recoverygoals/Razorbacksucker%20SSA%20FINAL%20Aug%202018.pdf.

Stolberg J. 2008. Salinity tolerances for egg and larval stages of razorback sucker, 2007–2008. Bureau of Reclamation, Lower Colorado River Multi-Species Conservation Program, Boulder City, Nevada. Available from https://www.lcrmscp.gov/reports/2008/c32 sal tol 2007-2008.pdf.

Stolberg J. 2009. Dissolved oxygen tolerances for egg and larval stages of razorback sucker. Bureau of Reclamation, Lower Colorado River Multi-Species Conservation Program, Boulder City, Nevada. Available from https://www.lcrmscp.gov/reports/2010/c32 ox tol 2009.pdf.

F-19 | Rough Sculpin

Cottus asperrimus

Protected Status

| Federal | State | |
|-------------|--------------|--------------------------|
| ESA Listing | CESA Listing | Fish & Game Code 5050 |
| Not Listed | Threatened | Fully Protected |



© Smithsonian Institution, National Museum of Natural History,
Department of Vertebrate Zoology, Division of Fishes, some rights
reserved (CC BY-NC-SA)

Reliance on Groundwater

Direct. The rough sculpin relies on streams that may be supported by groundwater, which provide a certain depth and temperature to carry out its life processes.

Distribution in California

Today, the rough sculpin is found in the Northern California Lower Pit Watershed and in the Pit River in Shasta and Lassen Counties.

Habitat

These sculpin prefer to live in cool, spring-fed streams. These streams usually have clear water, muddy bottoms, and aquatic vegetation. However, the fish have also been found in reservoirs where surface water temperatures are approximately 86°F (30°C).

Associated Vegetation

The fish live in areas where aquatic vegetation grows and there is a sand or gravel substrate.

Groundwater-Related Threats

Groundwater conditions that deplete surface water in rivers and lakes can impair habitat conditions for this species.

| Hydrologic Parameter | Functional Range | Biological Rationale |
|-------------------------|--------------------|--|
| Water Quantity | | |
| Surface Water Depth | 3.3-6.6 ft (1-2 m) | These depths represent general habitat needs within rivers and streams. |
| Water Quality | | |
| Temperature | <59°F (15°C) | Temperatures in this range meet general habitat needs for both the spawning and non-spawning season. |

References

CalFish. 2019. California fish species: Rough sculpin. Available from

http://calfish.ucdavis.edu/species/?uid=79&ds=241.

Fishbase. 2018. *Cottus asperrimus*. Available from https://www.fishbase.se/summary/4063.

PICES. 2014. *Cottus asperrimus*. Available from https://pisces.ucdavis.edu/content/cottus-asperrimus.

F-20 | Santa Ana Sucker

Catostomus santaanae

Protected Status

| Federal | State |
|------------|------------|
| Threatened | Not Listed |

Reliance on Groundwater

Direct. The Santa Ana sucker is reliant on rivers that are likely to be supported by groundwater.



© Jennifer Paretti, California Department of Fish and Wildlife

Distribution in California

This species is found in limited sections of the Los Angeles, San Gabriel, Santa Ana and Santa Clara River Systems.

Habitat

The Santa Ana sucker is primarily found within clear streams containing gravel, cobble, and sand substrates. Stream depth ranges from a few inches to several feet, with currents ranging from slight to swift. Perennial flows with suitable and stable water quality and substrates are necessary for the continued species survival. Groundwater upwelling contributes lower temperature inflows into some streams where the fish live, providing cool water refugia

Associated Vegetation

The Santa Ana sucker uses streamside vegetation and some aquatic vegetation and algae for foraging and refuge.

Groundwater-Related Threats

Groundwater conditions that alter instream flows or degrade water quality can threaten habitat conditions for this species. Changing river inflows where groundwater contributions have decreased over time can decrease water availability and cool water inflows, causing elevated water temperatures less suitable for the Santa Ana sucker.

| Hydrologic Parameter | Functional Range | Biological Rationale |
|-------------------------|---------------------|---|
| Water Quality | | |
| Temperature | <72°F (22.2°C) | This species is most abundant at temperatures <72°F (22.2°C). |

References

Center for Biological Diversity. 2018. Santa Ana sucker. Available from

https://www.biologicaldiversity.org/species/fish/Santa Ana sucker/.

Los Padres Forest Watch. 2013. Santa Ana sucker. Available from https://lpfw.org/our-region/wildlife/santa-ana-sucker/.

USFWS. 2017. Recovery plan for the Santa Ana sucker. Available from

https://ecos.fws.gov/docs/recovery_plan/20170228_Final%20SAS%20RP%20Signed.pdf.

USFWS. 2018. Species profile: Santa Ana sucker. Available from https://ecos.fws.gov/ecp0/profile/speciesProfile?spcode=E07W.

F-21 | Shortnose Sucker

Chasmistes brevirostris

Protected Status

| Federal | State | |
|-------------|--------------|--------------------------|
| ESA Listing | CESA Listing | Fish & Game Code 5050 |
| Endangered | Endangered | Fully Protected |

Reliance on Groundwater

Direct. The shortnose sucker relies on surface waters (e.g., wetlands, rivers, lakes, and reservoirs) that may be supported by groundwater.



© Heather Hendrixson, The Nature Conservancy

Distribution in California

The species is found in the Lost River, Clear Lake, and Klamath River Reservoirs below Keno. Suckers in Clear Lake spawn in the Willow Creek tributary.

Habitat

These fish use large, shallow lakes with high vegetation. Adults and juveniles like shallow, turbid, and highly productive lakes that are cool in the summer. In Upper Klamath Lake, this species prefers vegetated, shallow water, but in Gerber Reservoir and Clear Lake, they prefer shallow, unvegetated areas.

Associated Vegetation

Wetlands around Upper Klamath Lake are probably used to protect larvae from predators, such as non-native *Pimephales promelas* (fathead minnow). Emergent wetlands protect them from currents and turbulence. Emergent vegetation along lakeshore areas provides cover and habitat for shortnose sucker food species (zooplankton, macroinvertebrates, periphyton).

Groundwater-Related Threats

Groundwater conditions that deplete surface water flows or degrade water quality can adversely impact the habitat conditions for this species.

| Hydrologic Parameter | Functional Range | Biological Rationale |
|-------------------------|---|---|
| Water Quantity | | |
| Surface Water Depth | Shallow lakes; 4.3–51.2 in (11– 130 cm) in rivers | Adults and juveniles prefer shallow lakes that are well vegetated. This species spawns at depths of 4.3–51.2 in (11–130 cm) in rivers. |
| Water Quality | | |
| Temperature | 59–77 °F (15– 25°C) | Adults and juveniles prefer cool water in the summer but may survive temperatures up to 87.8–91.4 °F (31–33 °C). Higher water temperatures with emergent vegetation promotes faster growth of larvae. |
| Dissolved Oxygen | 4–9 mg/L | Favors well oxygenated waters, but found in waters as low as 1 mg/L. |

References

CalFish. 2019. Shortnose sucker. Available from http://calfish.ucdavis.edu/species/?uid=91&ds=241.

DFW. 2019. State and federally listed endangered and threatened animals of California. Available from https://nrm.dfg.ca.gov/FileHandler.ashx?DocumentID=109405.

Erdman CS, Hendrixon HA, Rudd NT. 2011. Larval sucker distribution and condition before and after large-scale restoration at the Williamson River Delta, Upper Klamath Lake, Oregon. Western North American Naturalist 71(4):472–480. Available from

https://www.conservationgateway.org/ConservationByGeography/NorthAmerica/UnitedStates/oregon/freshwater/Documents/KB_WRD_Larval%20Sucker%20Distribution%20article.pdf.

USFWS. 2007. Shortnose sucker. Five-year review: Summary and evaluation. Available from https://ecos.fws.gov/docs/five-year-review/doc1063.pdf.

F-22 | Steelhead

Oncorhynchus mykiss

Protected Status

| Federal | State |
|--|------------|
| Threatened (Distinct Population Segments: California Central Valley Northern California Coast, Central California Coast, and South-Central California Coast) Endangered (Southern California Coast Distinct Population Segment) | Not Listed |



© Donna Pomeroy, some rights reserved (CC BY-NC)

Reliance on Groundwater

Direct. Steelhead are reliant on rivers and streams that are likely supported by groundwater.

Distribution in California

This species lives in coastal and inland watersheds throughout the state. Steelhead are the most widely distributed of the native salmonids found in California.

Habitat

While steelhead are generally more adaptable to habitat extremes than either coho or Chinook salmon, they nevertheless require cold water and complex instream habitat during their freshwater juvenile residency, which generally lasts at least one year, including at least one dry season. Estuaries can provide important rearing habitat for steelhead, with opportunities for rapid growth prior to entering the marine environment. For spawning, all adult salmonids require sufficient flow and suitably cool water temperature for upstream migration to spawning grounds, and streambeds with clean gravel, free of excessive fine sediment deposition to spawn in. Unlike coho and Chinook salmon, some adult steelhead will survive to spawn a second or third time; thus, adequate streamflows are required for post-spawn adult steelhead to migrate downstream during spring.

Associated Vegetation

Steelheads are associated with native riparian species.

Groundwater-Related Threats

Groundwater conditions that alter instream flow and water quality can have an adverse impact on steelhead habitat conditions. Juvenile steelhead generally require cold, clear, well oxygenated water and adequate streamflow volume while residing in freshwater. Adult steelhead also require adequate water quality and instream flows during their upstream and downstream migration, which can be limited by streamflow depletion. Cold groundwater inputs can provide local areas of water temperature refugia in which rearing juvenile steelhead are less susceptible to stress or mortality that can otherwise result from elevated water temperatures during warm, dry months when streamflows are typically lowest. Groundwater pumping can affect instream habitat particularly in the summer by depleting streamflow volume and interrupting the influx of cold groundwater into the stream.

Hydrologic Indicators

Given the large geographic range of steelhead across California, it is best to develop site-specific quantitative hydrological indicators. Please consult with NOAA Fisheries for more information on steelhead.

References

Moyle PB, Israel JA, Purdy SE. 2008. Salmon, steelhead, and trout in California: Status of an emblematic fauna. University of California, Davis, Center for Watershed Sciences.

NOAA Fisheries. 2014. Recovery plan for the evolutionarily significant units of Sacramento River winter-run chinook salmon and Central Valley spring-run chinook salmon and the distinct population segment of California Central Valley steelhead. California Central Valley Area Office. Available from

https://www.westcoast.fisheries.noaa.gov/protected species/salmon steelhead/recovery planning and implementation/california central valley/california central valley recovery plan documents.html.

NOAA Fisheries. 2016. Final coastal multispecies recovery plan. NOAA Fisheries, West Coast Region, Santa Rosa, California. Available from

https://www.westcoast.fisheries.noaa.gov/protected_species/salmon_steelhead/recovery_planning_and_implementation/north_central_california_coast/coastal_multispecies_recovery_plan.html.

NOAA Fisheries. [undated]. Steelhead. Available from

https://www.westcoast.fisheries.noaa.gov/protected_species/salmon_steelhead/salmon_and_steelhead_listings/steelhead/steelhead.html.

F-23 | Tidewater Goby

Eucyclogobius newberryi

Protected Status

| Federal | State |
|------------|------------|
| Endangered | Not Listed |



© Pacific Southwest Region USFWS, some rights reserved (CC BY 2.0)

Reliance on Groundwater

Direct. Tidewater gobies rely on surface waters in coastal areas that are likely to be supported by groundwater discharge.

Distribution in California

This native fish occupies cool brackish water in lagoons and estuaries from Del Norte to San Diego Counties.

Habitat

These fish live in lagoons and estuaries with submerged and emergent aquatic vegetation that can provide protection from predators and flooding. They can also be found in backwater marshes and freshwater tributaries to estuarine environments. Their food sources include macroinvertebrates (e.g., amphipods, aquatic insects).

Associated Vegetation

Tidewater gobies are associated with *Potamogeton pectinatus* (sago pondweed), *Ruppia maritima* (beaked tasselweed), *Typha latifolia* (broadleaf catttail), and *Scirpus* spp. (clubrush).

Groundwater-Related Threats

Groundwater conditions that alter surface water flows in coastal lagoons and estuaries can have a negative impact on the species' breeding and foraging activities.

| Hydrologic Parameter | Functional Range | Biological Rationale |
|---------------------------|-----------------------------|---|
| Water Quantity | | |
| Surface Water Depth | <6 ft (2 m) | Recently, tidewater gobies were collected in Big Lagoon in Humboldt County during the breeding season at a water depth of 15 ft (4.6 m). Whether the use of these deeper waters is confined to this locality or is more widespread will require additional sampling at various depths and locations. |
| Surface Water Velocity | <0.5 ft/sec (0.15 m/sec) | High water velocities can flush tidewater gobies out to sea and eliminate them from an area, especially during floods. Although high water velocity can be detrimental to individuals and can wipe out a population, when the mouth of a lagoon is temporarily breached, they can join different populations and recolonize extirpated localities, maintaining their metapopulation structure. It is important that this does not happen too often, but it is an essential part of their natural history. |
| Water Quality | | |
| Salinity | <10 ppt | While larval stages are largely intolerant of high salinities, adults can tolerate them. Spawning tidewater gobies have been documented breeding in water salinities between 1 and 30 ppt, but prefer salinities <10 ppt. |
| Temperature | 46–77°F (8– 25°C) | This water-temperature range supports spawning activities of adult fish or the presence of egg clutches. |

Reference

USFWS. 2013. Endangered and threatened wildlife and plants; designation of critical habitat for tidewater goby: Final rule. Federal Register 78(25):8746–8819. Available from https://www.gpo.gov/fdsys/pkg/FR-2013-02-06/pdf/2013-02057.pdf.

F-24 | Unarmored Threespine Stickleback

Gasterosteus aculeatus williamsoni

Protected Status

| Federal | State | |
|-------------|--------------|--------------------------|
| ESA Listing | CESA Listing | Fish & Game Code 5050 |
| Endangered | Endangered | Fully Protected |

Reliance on Groundwater

Direct. The unarmored threespine stickleback is reliant on rivers and streams that may be supported by groundwater.



© Tim Hovey, California Department of Fish and Wildlife

Distribution in California

Populations of this species in Southern California are limited to the Upper Santa Clara River and its tributaries (San Francisquito, Bouquet Canyon, and Soledad Canyon Creeks) in Los Angeles County, San Antonio Creek on Vandenberg Air Force Base in Santa Barbara County, and the Shay Creek area in San Bernardino County. Introduced populations exist in San Felipe Creek in San Diego County and Fish Canyon Creek in Los Angeles County.

Habitat

These sticklebacks generally, prefer slow-moving, quiet stream and river habitats with constant water flow. They favor habitats that are shaded by dense vegetation, shallow waters with weedy pools and backwaters, or areas with emergent plants at stream edges over bottoms of gravel, sand, and mud.

Associated Vegetation

The unarmored threespine stickleback uses aquatic vegetation, such as *Rorippa* spp. (watercress) and *Cladophora* spp. (filamentous algae). Males build nests with plant debris and algal strands. These fish may also use algal mats, sand bars, floating vegetation, etc. for refuge.

Groundwater-Related Threats

Groundwater conditions that alter instream flow or water quality conditions can adversely impact habitat conditions for this species. Groundwater pumping, especially during droughts, can deplete shallow streams or ponds and increase water temperatures.

| Hydrologic Parameter | Functional Range | Biological Rationale |
|-------------------------|--|---|
| Water Quantity | у | |
| Velocity | <0.05 ft/sec (1.5 cm/sec) and ≤1 ft/sec (30.5 cm/sec) | Slow-moving streams and rivers meet this species' velocity preferences or swimming speed. Water velocities of <0.05 and >2 ft/sec (1.5 cm/sec and 60.9 cm/sec) are not suitable, and water velocities between 1–2 ft/sec (30.5–61 cm/sec) have low suitability. |
| Surface Water Depth | ≥6 in (15.2 cm) and ≤36 in (91.4 cm) | Water depths <1 in (2.5 cm) are not suitable and <6 (15.2 cm) have low suitability. In general, these fish appear to use a variety of depths. Shallow depths along stream margins are likely important as areas of lower velocity, where aquatic vegetation is present that may serve as a nursery for young fish. Stickleback may also exploit deeper habitat, particularly in pools where velocities are low. |
| Water Quality | | |
| Temperature | <77°F (25°C) | Temperatures of <77°F (25°C) are not suitable. High rates of mortality occur when temperatures increase rapidly or exceed the critical thermal maximum of 94.2°F (34.6°C). |
| Dissolved Oxygen | >2.0 ppm | Studies have shown that oxygen concentrations ≤2.0 ppm are not suitable because they increase energy use for respiration. |
| рН | ≥6 and ≤9 | The pH requirements for unarmored threespine stickleback have not been systematically evaluated in existing literature. However, it is assumed that, like most other Southern California freshwater fish, it requires pH ranges from about 6 to 9. |
| Turbidity | ≤40 NTU | Increased water turbidity enhances selection for intense courtship displays in sticklebacks because females pay attention to the male in turbid water only when he displays colors at a very high level. |

References

Aquarium of the Pacific. 2019. Unarmored threespine stickleback. Available from


http://www.aquariumofpacific.org/onlinelearningcenter/species/unarmored threespine stickleback.

DFW. 2015. Unarmored threespine stickleback: Santa Clara River to San Francisquito Creek rescue/relocation.

 $\label{lem:available from $\underline{$https://www.wildlife.ca.gov/Drought/projects/Stickleback.}$}$

DFW. 2019. State and federally listed endangered and threatened animals of California. Available from https://nrm.dfg.ca.gov/FileHandler.ashx?DocumentID=109405.

USFWS. 2009. Unarmored threespine stickleback. Five-year review: Summary and evaluation. Available from https://ecos.fws.gov/docs/five_year_review/doc2629.pdf.



Mammals

M-1 | Amargosa Vole

Microtus californicus scirpensis

Protected Status

| Federal | State |
|------------|------------|
| Endangered | Endangered |

Reliance on Groundwater

Direct. This species is reliant on springs and permanent surface water bodies fed by groundwater. Amargosa voles also rely on



© Don Preisler, University of California Davis

groundwater-dependent freshwater marsh ecosystems and vegetation for habitat and forage.

Distribution in California

The voles are endemic to the Amargosa River Valley in the Tecopa Hot Springs area, Inyo County, California.

Habitat

This species is dependent on the presence of permanent standing water and on groundwater-dependent *Schoenoplectus americanus* (Olney's three-square bulrush) dominated freshwater wetlands for both habitat and food.

Associated Vegetation

The Amargosa vole is dependent on the presence of *Schoenoplectus americanus* for protection from predators, forage, and thermal refuge. Additional associated freshwater marsh vegetation includes *Distichlis spicata* (inland saltgrass), *Anemopsis californica* (lizard tail), *Juncus cooperi* (Cooper's rush), *Juncus balticus* (wire rush), *Nitrophila occidentalis* (Western nitrophila), *Carex* spp. (sedges), *Eleocharis rostellata* (walking sedge), and *Phragmites australis* (common reed).

Groundwater-Related Threats

Changes to groundwater could cause habitat loss, fragmentation, or degradation through reduced groundwater outflows, leading to the loss of standing water or the reduction of native plant cover for forage and habitat needs. Accumulation of plant litter under drought conditions can suppress marsh vegetation even after water is reintroduced. Diversion or management of springflows by humans/landowners also presents a significant threat to Amargosa voles and their habitat. Additional threats include increased fire risk during drought conditions.

Water availability must be sufficient to support the growth of wetland vegetation, especially *S. americanus*, as the vole is highly dependent on this species for its survival. Vole density increases with standing water and marshes with deeper standing water are more robust over time, offering reliable functioning habitat for sustainable vole populations. Monitoring shallow groundwater levels and spring outflows around this vegetation can help track habitat conditions. Additionally, monitoring plant cover with plots or a normalized difference vegetation index (NDVI) can be useful for diagnosing reduced vegetation production and habitat decline over time.

References

Pesapane R, et al. 2018. The biology and ecology of the Amargosa vole (*Microtus californicus scirpensis*). Western Wildlife **5**:43–52. Available from

https://www.researchgate.net/publication/328996879 The Biology and ecology of The amargosa Vole Microtus californicus scirpensis.

DFW. [undated]. Amargosa vole conservation efforts. Available at https://www.wildlife.ca.gov/Regions/Amargosa-Vole-Conservation-Efforts.

DFW. 2017. Science spotlight: Amargosa vole study. Available from https://www.wildlife.ca.gov/Science-lnstitute/News/amargosa-vole-study.

Klinger R, Cleaver M, Anderson S, Maier P, Clark J. 2015. Implications of scale-independent habitat specialization on persistence of a rare small mammal. Global Ecology and Conservation 3:100–114. Available from https://www.sciencedirect.com/science/article/pii/S2351989414000511.

USFWS. [undated]. Species profile: Amargosa vole. Available from https://ecos.fws.gov/ecp0/profile/speciesProfile?spcode=A082.

USFWS. 1997. Amargosa vole (*Microtus californicus scirpensis*) recovery plan. Portland, Oregon. Available from https://ecos.fws.gov/docs/recovery_plan/970915.pdf.

Foley J, Roy A, Clifford D, Crews A, Lindauer A, Godinho A, Beechan A, Vogel J, Klinger R. 2017. Range-wide assessment of the endangered Amargosa vole and analysis of critical habitat stressors. University of California, Davis.

Castle S, Rejmánková E, Foley J, Parmenter S. 2019. Hydrologic alterations impact plant litter decay rate and ecosystem resilience in Mojave wetlands. Restoration Ecology. DOI: 10.1111/rec.12959.

M-2 | Buena Vista Lake Ornate Shrew

Sorex ornatus relictus

Protected Status

| Federal | State |
|------------|------------|
| Endangered | Not Listed |

Reliance on Groundwater

Indirect. This species is reliant on marshland that may be supported by groundwater for its habitat.



© Brian Cypher, California State University

Distribution in California

These shrews are found in the marshes of the southern San Joaquin Valley. The Buena Vista Lake shrew formerly inhabited the interconnected seasonal and permanent lakes, wetlands, sloughs, and marshes around historic Tulare, Kern and Buena Vista Lakes in the Tulare Basin of the San Joaquin Valley. Approximately 95 percent of riparian and wetland habitat in the San Joaquin Valley has been lost, leaving only isolated remnants of suitable habitat where the shrew persists.

Habitat

Buena Vista Lake shrews are most often found in permanent and semipermanent wetlands. They need areas with moist soils and dense cover, and where there is a diversity of insects, which are their primary prey.

Associated Vegetation

These shrews are associated with dense, riparian understories. They are most often detected in locations with moist soils and dense cover consisting of *Juncus* spp. (rushes) or *Typha* spp. (cattails).

Groundwater-Related Threats

This species is vulnerable to marshland and riparian habitat loss and associated prey loss due to droughts and changing groundwater conditions, reducing the availability of water to support these wetland habitats.

Monitoring shallow groundwater conditions that are supportive of marsh and riparian vegetation can help track habitat conditions for the Buena Vista Lake ornate shrew. Additionally, monitoring plant cover with plots or a normalized difference vegetation index (NDVI) can be useful for diagnosing reduced vegetation production and habitat decline over time.

References

Grinnell J. 1932. A relic shrew from central California. University of California Publications in Zoology **38**:389–390. **USFWS.** 2002. Endangered and threatened wildlife and plants: Endangered status for the Buena Vista Lake shrew (*Sorex ornatus relictus*). Federal Register **67**(44):10101–10113. Available from

https://www.federalregister.gov/documents/2002/03/06/02-5274/endangered-and-threatened-wildlife-and-plants-endangered-status-for-the-buena-vista-lake-shrew-sorex.

USFWS. 2011. Buena Vista Lake ornate shrew. Five-year review: Summary and evaluation. Available from https://ecos.fws.gov/docs/five-year-review/doc3889.pdf.

USFWS. 2012. FAQs on the Buena Vista Lake shrew (*Sorex ornatus relictus*): Proposed revised critical habitat. Available from https://www.fws.gov/sacramento/outreach/2012/07-10/Documents/QA-BVLS-pCH-2012Jul05%20FINAL.pdf.

USFWS. 2019. Buena Vista Lake ornate shrew (*Sorex ornatus relictus*). Available from https://ecos.fws.gov/ecp0/profile/speciesProfile?spcode=A0DV.

M-3 | Fresno Kangaroo Rat

Dipodomys nitratoides exilis

Protected Status

| Federal | State |
|------------|------------|
| Endangered | Endangered |

Reliance on Groundwater

This species has no known reliance on groundwater.



© California Department of Fish and Wildlife

Distribution in California

The Fresno kangaroo rat's historical range encompassed grassland and scrub communities on the San Joaquin Valley floor and spread from the marshes of Kings County to Fresno and Selma, and west to the wetlands of the Fresno Slough and the San Joaquin River. As of 1995, there were two populations in Kings County, but further research has not indicated any extant populations. However, small, isolated populations may persist on private lands or in areas that have not been thoroughly surveyed.

Habitat

This desert-adapted species prefers sparse grasslands and shrublands (e.g., valley sink and saltbush scrub communities). They typically occupy herbaceous areas with scattered shrubs and sandy loam soils.

Associated Vegetation

Fresno kangaroo rats are primarily found in arid grasslands and shrublands in the San Joaquin Desert. Associated shrubland vegetation includes *Suaeda* spp. (seepweeds), *Allenrolfea occidentalis* (iodine bush), and *Atriplex* spp. (saltbush).

Groundwater-Related Threats

This species has no known reliance on groundwater, and they are not likely to be threatened by groundwater-related changes. Changes in the San Joaquin Valley hydrology due to droughts, floods, and water management regimes may impact their survival.

Hydrologic Indicators

This species has no known reliance on groundwater.

References

Ahlborn G. 1999. San Joaquin kangaroo rat. Available from http://www.sibr.com/mammals/M11.html. CSU, Stanislaus. 2019. Endangered species recovery program: Fresno kangaroo rat. Available from https://esrp.csustan.edu/speciesprofiles/profile.php?sp=dinie.

Hoffman WM. 1974. The Fresno kangaroo rat study. DFW: Special Wildlife Investigation. Final Report. Project W-54-R. Job II-5.4.

USFWS. 1998. Recovery plan for upland species of the San Joaquin Valley, California. Region 1, Portland, Oregon.

USFWS. 2010. Fresno Kangaroo Rat (*Dipodomys nitratoides exilis*). Five-year review: Summary and evaluation. Sacramento, California.

USFWS. 2010. Species profile: Fresno kangaroo rat. Available from https://ecos.fws.gov/ecp0/profile/speciesProfile?spcode=A080.

M-4 | Giant Kangaroo Rat

Dipodomys ingens

Protected Status

| Federal | State |
|------------|------------|
| Endangered | Endangered |

Reliance on Groundwater

This species has no known reliance on groundwater.

Distribution in California

The giant kangaroo rat is a desert-adapted species that historically occupied thousands of acres of continuous habitat in the western San Joaquin Valley, Carrizo Plain, and Cuyama Valley. Only ~2 percent of the species' historical



© Dagmar Collins, some rights reserved (CC BY-NC-ND 2.0)

habitat currently exists. The six major population units that remain are made up of more than 100 small and isolated populations throughout the southern San Joaquin Valley (San Joaquin Desert) and similar xeric habitats in the inner Coast Ranges.

Habitat

Giant kangaroo rats can primarily be found in the dry grasslands and shrublands of the San Joaquin Desert. They are nocturnal and spend most of their time underground in extensive burrow systems.

Associated Vegetation

This species eats the seeds of a variety of forbs and annual grasses. Green foliage may be an important part of the giant kangaroo rat's diet during lactation.

Groundwater-Related Threats

This desert-adapted species prefers sparse grasslands and shrublands. Due to their ability to collect and store food and the relatively high longevity of adults with established burrow systems, giant kangaroo rats may be able to endure severe drought for one to two years without a great risk of population extinction. They are not likely to be threatened by changes to groundwater unless occupied or potential habitat is used for groundwater recharge.

The species has no known reliance on groundwater.

References

Bean WT, Prugh LR, Stafford R, Butterfield HS, Westphal M, Brashares JS. 2014. Species distribution models of an endangered rodent offer conflicting measures of habitat quality at multiple scales. Journal of Applied Ecology **51**(4):1116–1125. Available from https://doi.org/10.1111/1365-2664.12281.

Prugh LR, Brashares JS. 2011. Partitioning the effects of an ecosystem engineer: Kangaroo rats control community structure via multiple pathways. Journal of Animal Ecology **81**:3(667–678). DOI: 10.1111/j.1365-2656.2011.01930.x.

Prugh LR, Deguines N, Grinath JB, Suding KN, Bean WT, Stafford R, Brashares JS. 2018. Ecological winners and losers of extreme drought in California. Nature Climate Change **8**:819–824.

Williams DF. 1992. Geographic distribution and population status of the giant kangaroo rat, *Dipodomys ingens* (Rodentia, Heteromyidae). Page 388 in William DF, Byrne S, Rado TA, editors. Endangered and sensitive species of the San Joaquin Valley, California. California Energy Commission, Sacramento.

M-5 | Mohave Ground Squirrel

Xerospermophilus mohavensis

Protected Status

| Federal | State |
|------------|------------|
| Not listed | Threatened |

Reliance on Groundwater

Indirect. The Mohave ground squirrel relies on groundwater-dependent vegetation for forage.



© kliewer, some rights reserved CC BY-NC 4.0

Distribution in California

This species is endemic to California's western Mojave Desert.

Habitat

Optimal Mohave ground squirrel habitats are desert scrub and Joshua tree communities between 1,800 and 5,000 ft (548.6 to 1524 m) in elevation. The squirrel also feeds in annual grasslands. This species avoids rocky areas, preferring sandy to gravelly soils, and inhabits flat to moderately hilly terrain.

Associated Vegetation

These ground squirrels are found in association with *Larrea tridentata* (creosote bush), *Ambrosia dumosa* (burrobush), various species of *Atriplex* spp. (saltbush), and *Yucca brevifolia* (Joshua tree).

Groundwater-Related Threats

Changing groundwater levels that results in a decline in the occurrence or status of plant species used by Mohave ground squirrels as forage could affect this species.

Hydrologic Indicators

Monitoring shallow groundwater conditions that are supportive of groundwater-dependent vegetation can help track this species' habitat conditions. Additionally, monitoring plant cover with plots or a normalized difference vegetation index (NDVI) can be useful for diagnosing reduced vegetation production and habitat decline over time.

References

Burt WH. 1936. Notes on the habits of the Mohave ground squirrel. Journal of Mammalogy 17:221–24.

DFW. 2019. Mohave ground squirrel. Available from

https://www.wildlife.ca.gov/Conservation/Mammals/Mohave-Ground-Squirrel.

Laabs D. 2006. Mohave ground squirrel. West Mojave plan species accounts. Bureau of Land Management.

Available from https://www.blm.gov/ca/pdfs/cdd_pdfs/Mgs1.pdf.

Leitner P. 2008. Current status of the Mohave ground squirrel. Transactions of the Western Section of the Wildlife Society **44**:11–29. Available from https://nrm.dfg.ca.gov/FileHandler.ashx?DocumentID=15148&inline.

M-6 | Morro Bay Kangaroo Rat

Dipodomys heermanni morroensis

Protected Status

| Federal | State | |
|-------------|--------------|--|
| ESA Listing | CESA Listing | Fish & Game Code 5050 |
| Endangered | Endangered | Fully Protected (Note: California Department of Fish and Wildlife considers the species as possibly extinct) |



© Pacific Southwest Region USFWS, some rights reserved (CC BY)

Reliance on Groundwater

This species has no known reliance on groundwater.

Distribution in California

This species is endemic to Morro Bay near Los Osos, in western San Luis Obispo County. It has not been observed in the wild since 1986, but some signs (e.g., burrows, tail drag marks, etc.) suggest it might still exist in isolated colonies.

Habitat

This kangaroo rat lives in grassland, coastal shrub, and chaparral provinces. It is adapted to arid habitats with sparse vegetation and loose, sandy soils. Its optimum habitat is early-stage coastal dune scrub.

Associated Vegetation

This species is associated with *Cardionema ramosissimum* (sandcarpet), *Lupinus chammisonis* (bush lupine), (*Artemisia californica* (California sagebrush), *Salvia mellifera* (black sage), *Cirsium occidentale* (cobweb thistle), *Croton californicus* (California croton), *Eriogonum parvifolium* (seacliff buckwheat), *Horkelia cuneata* (wedge-leaved horkelia), and *Lotus scoparius* (deerweed). They typically avoid dense vegetation that may limit movement, preferring the openness of sparse vegetation and sandy soil.

Groundwater-Related Threats

This species has no known reliance on groundwater. They obtain most of their water from their diet. The historical species range occurs within the Los Osos Valley Groundwater Basin, and associated habitat does not appear to have significant groundwater reliance.

This species has no known reliance on groundwater.

References

DFW. 2019. State and federally listed endangered and threatened animals of California. Available from https://nrm.dfg.ca.gov/FileHandler.ashx?DocumentID=109405.

Kofron CP, Villablanca FX. 2016. Decline of the endangered Morro Bay kangaroo rat in California. Journal of Fish and Wildlife Management **7**(1):237–254. Available from https://fwspubs.org/doi/pdf/10.3996/102014-JFWM-078. **USFWS.** 2011. Morro Bay kangaroo rat. Five-year review: Summary and evaluation. Available from https://ecos.fws.gov/docs/five_year_review/doc3641.pdf.

M-7 | Nelson's Antelope Squirrel

Ammospermophilus nelsoni

Protected Status

| Federal | State |
|------------|------------|
| Not listed | Threatened |

Reliance on Groundwater

Indirect. The Nelson's antelope squirrel relies on groundwater to maintain their primary food sources, including nutritious vegetation and small prey species (e.g., insects) in their arid grassland habitat.



© California Department of Fish and Wildlife

Distribution in California

These squirrels are found in the southern San Joaquin valley, Cuyama, and Panoche Valleys and the Carrizo and Elkhorn Plains.

Habitat

Nelson's antelope squirrels depend on relatively arid annual grassland and shrubland communities in areas of low annual precipitation with sparse-to-moderate shrub cover.

Associated Vegetation

This species is associated with *Atriplex* spp. (saltbush), *Ephedra californica* (California ephedra), *Peritoma arborea* (bladderpod), *Gutierrezia californica* (matchweed), and other shrubs.

Groundwater-Related Threats

Nelson's antelope squirrels are vulnerable to the loss of their primary food source due to reduction in water availability. They are highly dependent on the moist, nutritious vegetation that also supports other prey species, such as insects and small vertebrates.

Hydrologic Indicators

Monitoring shallow groundwater levels around groundwater-dependent vegetation can help track habitat conditions for this squirrel species. Additionally, monitoring plant cover with plots or a normalized difference vegetation index (NDVI) can be useful for diagnosing reduced vegetation production and habitat decline over time.

References

Balaji D. 2012. Ammospermophilus nelson: Nelson's antelope squirrel. Animal Diversity Web. University of Michigan Museum of Zoology. Available from https://animaldiversity.org/accounts/Ammospermophilus nelsoni/. California State University, Stanislaus. 2019. San Joaquin antelope squirrel (Ammospermophilus nelson). Endangered Species Recovery Program. Available from https://esrp.csustan.edu/speciesprofiles/profile.php?sp=amne.

M-8 | Pacific Pocket Mouse

Perognathus longimembris pacificus

Protected Status

| Federal | State |
|------------|------------|
| Endangered | Not listed |

Reliance on Groundwater

Indirect. The Pacific pocket mouse relies on groundwater-dependent vegetation as a food source.



© USFWS Pacific Southwest Region, some rights reserved (CC PDM 1.0)

Distribution in California

This species has been documented in the coastal region near El Segundo in Los Angeles County to the vicinity of the Mexican border in San Diego County.

Habitat

This dry-adapted species is most commonly found on gentle slopes or flat terrain with friable soils. Although it prefers loose sandy soils, it tolerates a wide range of soil types, from sandy loam to clay. It typically inhabits open, forb-dominated landscapes interspersed with bare ground, and has been documented up to 2.5 to 3.7 mi (4 to 6 km) from the coast.

Associated Vegetation

Seeds are the mouse's main food source, but it will also eat other vegetation and insects in the spring. Known food species include *Vicia americana* (American vetch), *Croton californicus* (California croton), *Calystegia macrostegia* (morning glory), *Acmispon glaber* (deerweed), *Corethrogyne filaginifolia* (San Diego sand-aster), *Chenopodium* spp. (goosefoot), *Erigonium fasciulatum* (California buckwheat), *Stipa pulcura* (purple needlegrass), *Brassica* spp. (mustard), *Ambrosia* spp. (ragweed), *Phacelia* spp., *Salvia* spp., and *Erodium* spp. (including filarees).

Groundwater-Related Threats

Associated plant species such as *Chryothamnus* spp. (rabbitbush) may depend on groundwater, so changes may indirectly affect the pocket mouse's food sources. Changes in groundwater management regimes may also affect soil substrates of the species' alluvial habitats, potentially having an impact on available forage and/or the distribution of non-native ants, (e.g., Argentine ants) thought to negatively affect the mice.

This species may rely on groundwater-dependent vegetation. Monitoring shallow groundwater levels around groundwater-dependent vegetation could help ensure that these levels are not having an adverse impact on this species' habitat. Additionally, a normalized difference vegetation index (NDVI) can be useful for diagnosing reduced vegetation production and habitat decline over time.

References

Nichols WD. 1994. Groundwater discharge by phreatophyte shrubs in the Great Basin as related to depth to groundwater. Water Resources Research 30(12):3265–3274. DOI: https://doi.org/10.1029/94WR02274.

Tremor S, Stokes D, Spencer W, Diffendorfer J, Thomas H, Chivers S, Philip U. 2017. San Diego County mammal atlas. San Diego Natural History Museum. San Diego, California.

USFWS. 1998. Recovery plan for the Pacific pocket mouse. Available from

https://www.fws.gov/carlsbad/SpeciesStatusList/RP/19980928 RP PPM.pdf.

USFWS. 2010. Pacific pocket mouse (*Perognathus longimembris pacificus*). Five-year review. Available from https://www.fws.gov/carlsbad/SpeciesStatusList/5YR/20100401 5YR PPM.pdf.

M-9 | Peninsular Bighorn Sheep

Ovis canadensis nelsoni

Protected Status

| Federal | State | |
|-------------|--------------|---|
| ESA Listing | CESA Listing | Fish & Game Code 5050 |
| Endangered | Threatened | Fully Protected (except in the area described in subdivision (b) of Section 4902) |



© Christopher L. Christie

Reliance on Groundwater

Indirect. Peninsular bighorn sheep are reliant on groundwater-dependent plants, shrubs, and cacti for sustenance. They also rely on surface water that may be supported by groundwater during the hot summer months.

Distribution in California

The species is found on desert slopes of the Peninsular Ranges in San Diego, Riverside, and Imperial Counties. Their range extends from the San Jacinto Mountains south to the US-Mexico border.

Habitat

These sheep are found in low elevations on rocky slopes, cliffs, canyons, washes, and alluvial fans where they prefer rugged and open habitats.

Associated Vegetation

Bighorn sheep are generalist herbivores that will forage on the most nutritious seasonally available vegetation.

Groundwater-Related Threats

This species relies on groundwater-dependent vegetation such as *Senegalia greggii* (catclaw acacia) and *Prosopis* spp. (mesquite) during the summer. Depletion of interconnected surface waters and groundwater-dependent vegetation can harm these forage species.

Hydrologic Indicators

Monitoring shallow groundwater levels near interconnected surface waters could detect changes in surface water available for this species during the summer. Therefore, monitoring shallow groundwater conditions that support vegetation can help monitor habitat conditions for this species. Additionally, monitoring plant cover with plots or a normalized difference vegetation index (NDVI) can be useful for diagnosing reduced vegetation production and habitat decline over time.

References

Center for Biological Diversity. 2019. Peninsular bighorn sheep. Available from

https://www.biologicaldiversity.org/species/mammals/Peninsular bighorn sheep/index.html.

DFW. 2018. Peninsular desert bighorn sheep. Available from

https://www.wildlife.ca.gov/Conservation/Mammals/Bighorn-Sheep/Desert/Peninsular.

DFW. 2018. Peninsular desert bighorn sheep conservation. Available from

https://www.wildlife.ca.gov/Conservation/Mammals/Bighorn-Sheep/Desert/Peninsular/Conservation.

USFWS. 2019. Species profile: Peninsular bighorn sheep. Available from

https://ecos.fws.gov/ecp0/profile/speciesProfile?spcode=A0DR.

M-10 | Point Arena Mountain Beaver

Aplondontia rufa nigra

Protected Status

| Federal | State |
|------------|------------|
| Endangered | Not listed |

Reliance on Groundwater

Indirect. The Point Arena mountain beaver relies on groundwater only to the extent that it supports the herbaceous vegetation the beaver needs for forage. This mountain beaver sub-species needs water from vascular plants to maintain its metabolic levels and offset its limited ability to concentrate urine.



© Kim Fitts, BioConsultant

Distribution in California

This sub-species is only found in the coastal grasslands and forests of southern Mendocino County, between the community of Elk and the Gualala River.

Habitat

Point Arena mountain beaver live in underground burrow systems, but they forage on vegetation aboveground that they cache underground. Inhabited sites are mainly found on moist, steep, north-facing slopes with well-drained and friable soil.

Associated Vegetation

Due to the general lack of available water in occupied sites, Point Arena mountain beaver are reliant on abundant herbaceous vegetation that may be groundwater-dependent. This subspecies is not associated with a particular vegetation type but is often found in coastal scrub, coastal grasslands, coastal dunes, deciduous riparian areas, and coniferous forest. Vegetation associated with these communities typically thrive in a Mediterranean maritime climate.

Groundwater-Related Threats

Changes in groundwater conditions may adversely impact the herbaceous vegetation that the Point Arena mountain beaver relies for water intake. In addition to affecting vegetation, changes in groundwater conditions can also affect the humidity and moisture content in burrows and need to

preserve cached vegetation, which can degrade the suitability of habitat within this mountain beaver's limited range.

Hydrologic Indicators

This species may rely on groundwater-dependent vegetation. Monitoring shallow groundwater conditions that support groundwater-dependent vegetation can help monitor habitat conditions for this species. Additionally, monitoring plant cover with plots or a normalized difference vegetation index (NDVI) can be useful for diagnosing reduced vegetation production and habitat decline over time.

References

USFWS. 2018. Point Arena mountain beaver. Available from

https://www.fws.gov/arcata/es/mammals/mtnbeaver/mtnbeaver.html.

USFWS. 2018. Species profile: Point Arena mountain beaver. Available from

https://ecos.fws.gov/ecp0/profile/speciesProfile?spcode=A0BJ.

Zielinski WJ, Schlexer FV, Dunk JR, Lau MJ, Graham JJ. 2015. A range-wide occupancy estimate and habitat model for the endangered Point Arena mountain beaver (*Aplodontia rufa nigra*). Journal of Mammalogy **96**(2):380–393. Available from https://www.fs.fed.us/psw/publications/zielinski/psw 2015 zielinski003.pdf.

M-11 | Riparian (San Joaquin Valley) Woodrat

Neotoma fuscipes riparia

Protected Status

| Federal | State |
|------------|------------|
| Endangered | Not listed |

Reliance on Groundwater

Indirect. This riparian woodrat is reliant on groundwater-dependent vegetation and surface water that may be supported by groundwater for its habitat.



© California Department of Fish and Wildlife

Distribution in California

This species was historically found along the San Joaquin, Stanislaus, and Tuolumne Rivers and in Corral Hollow in San Joaquin, Stanislaus, and Merced Counties. It is currently found in Caswell Memorial State Park and riparian areas along San Joaquin and Stanislaus Rivers in San Joaquin and Stanislaus Counties.

Habitat

These woodrats inhabit areas with *Quercus lobata* (valley oaks) and few live oaks, areas with dense shrub cover, and willow thickets with oak overstory in riparian areas. They also sometimes nest in tree cavities. They require access to perennial water to satisfy their daily minimum water needs.

Associated Vegetation

The riparian woodrat is associated with dense-canopied riparian oak forests dominated by *Quercus lobata* (valley oaks), with thick shrub layers composed of *Salix* spp. (willow), *Rosa* spp. (wild rose), *Rubus* spp. (blackberry), *Vitis californica* (wild grape), *Baccharis pilularis* (coyote bush), and *Ribes aureum* (golden currant).

Groundwater-Related Threats

Changing groundwater conditions in riparian areas with groundwater-dependent vegetation (e.g., valley oaks, willows, and wild grapes) that increases exposure to drought stress or causes dieback can compromise woodrat habitat. Similarly, groundwater conditions that alter conditions in interconnected surface waters can adversely affect woodrats, since they require access to surface water to meet their daily metabolic needs.

Hydrologic Indicators

This species relies on groundwater-dependent vegetation (e.g., valley oaks, willows) in riparian areas. Monitoring shallow groundwater conditions that support this vegetation and surface water bodies can help track woodrat habitat conditions. Additionally, monitoring plant cover with plots or a normalized difference vegetation index (NDVI) can be useful for diagnosing reduced vegetation production and habitat decline over time.

References

Carraway LN, Verts BJ. 1991. *Neotoma fuscipes*. Mammalian Species **386**:1–10. Available from https://doi.org/10.2307/3504130.

Central Valley Landscape Conservation Project. 2017. Climate change vulnerability assessment: Valley oak. Available from http://climate.calcommons.org/sites/default/files/basic/Valley%20Oak%20VA.pdf.

DFW. 2019. State and federally listed endangered and threatened animals of California. Available from https://nrm.dfg.ca.gov/FileHandler.ashx?DocumentID=109405.

Kelly PA, Edgarian TK, Lloyd MR, Phillips SE. 2011. Conservation principles for the riparian brush rabbit and riparian woodrat. Unpublished report prepared for the USFW, Bay-Delta Fish and Wildlife Office, the DFW, and the California Department of Water Resources. California State University, Stanislaus: Endangered Species Recovery Program, Turlock. Available from

https://www.waterboards.ca.gov/waterrights//water issues/programs/bay delta/california waterfix/exhibits/exhibits/exhibits/docs/Public_Draft_BDCP_Appendix_3E_-

Conservation Principles for the Riparian Brush Rabbit and Riparian Woodrat.sflb.pdf.

M-12 | Riparian Brush Rabbit

Sylvilagus bachmani riparius

Protected Status

| Federal | State |
|------------|------------|
| Endangered | Not listed |

Reliance on Groundwater

Indirect. This species may rely on groundwater-dependent vegetation for cover and forage.



© USFWS Pacific Southwest Region, some rights reserved (CC BY 2.0)

Distribution in California

The extant riparian brush rabbit population

includes two disjunct areas, one in the southeast San Joaquin Delta in the area roughly bound by a triangle between Tracy, Manteca, and French Camp (San Joaquin County), and the other along the San Joaquin River from Durham Ferry State Recreation Area in the north to Grayson (Stanislaus County) in the south, and up the Stanislaus River through Caswell Memorial State Park.

Habitat

These rabbits depend on large areas of dense, brushy riparian vegetation that contain mats of low-growing vines and shrubs ideal for building tunnels in close proximity to herbaceous forbs and grasses. Areas of suitable habitat elevated above the flood zone are necessary for rabbit populations to persist through periodic flood events.

Associated Vegetation

Riparian brush rabbits are associated with extensive thickets of *Rosa* spp. (wild rose), *Rubus* spp. (Himalayan and California blackberries), *Baccharis pilularis* (coyote bush), and *Salix* spp. (willow), as well as other herbaceous vegetation for food, such as *Poaceae* spp. (grasses), *Trifolium* spp. (clover), *Helianthus* spp. (forbs), *Artemisia douglasiana* (mugwort), and leaves of woody plants.

Groundwater-Related Threats

Changing groundwater conditions in riparian areas with groundwater-dependent vegetation that increases exposure to drought stress or causes dieback can compromise riparian brush rabbit habitat.

Hydrologic Indicators

This species may be reliant on groundwater-dependent vegetation (e.g., willows, blackberries) in riparian areas. Monitoring shallow groundwater conditions that support riparian vegetation can help track brush rabbit habitat conditions. Additionally, monitoring plant cover with plots or a normalized difference vegetation index (NDVI) can be useful for diagnosing reduced vegetation production and habitat decline over time.

References

California State University, Stanislaus, Endangered Species Recovery Program. 2019. Riparian brush rabbit Sylvilagus bachmani riparius. Available from http://esrp.csustan.edu/speciesprofiles/profile.php?sp=syba.
University of Michigan Museum of Zoology. 2002. Brush rabbit. Available from https://animaldiversity.org/accounts/Sylvilagus_bachmani/.

Kelly PA, Edgarian TK, Lloyd MR, Phillips SE. 2011. Conservation principles for the riparian brush rabbit and riparian woodrat. Unpublished report prepared for the USFW, Bay-Delta Fish and Wildlife Office, the DFW, and the California Department of Water Resources. California State University, Stanislaus: Endangered Species Recovery Program, Turlock. Available from

https://www.waterboards.ca.gov/waterrights//water issues/programs/bay delta/california waterfix/exhibits/exhibits/exhibits/docs/Public Draft BDCP Appendix 3E -

Conservation Principles for the Riparian Brush Rabbit and Riparian Woodrat.sflb.pdf.

M-13 | Saltmarsh Harvest Mouse

Reithrodontomys raviventris

Protected Status

| Federal | State | | |
|-------------|--------------|--------------------------|--|
| ESA Listing | CESA Listing | Fish & Game Code 5050 | |
| Endangered | Endangered | Fully Protected | |



© Katie Smith, California Department of Fish and Wildlife

Reliance on Groundwater

Direct. The saltmarsh harvest mouse is reliant on San Francisco Bay Area tidal wetlands or diked managed wetlands that are flooded with saline waters and that may be supported by groundwater discharge.

Distribution in California

This species is endemic to the San Francisco, San Pablo, and Suisun Bays.

Habitat

The saltmarsh mouse lives in tidal or diked wetlands of mixed halophyte or *salicornia*-dominated vegetation that includes tall, nonsubmerged vegetation or adjacent upland areas for escape during high tides.

Associated Vegetation

This species is associated with most halophyte vegetation, including Salicornia spp. (pickleweed).

Groundwater-Related Threats

Changing groundwater table elevations and subsidence may have an impact on the extent of wetland habitats used by the saltmarsh harvest mouse. Groundwater depletion can also destabilize salinity gradients within tidal wetlands by causing seawater intrusion or by depleting groundwater or surface water inputs. Pickleweed has a high salinity tolerance and generally exists in soils that are about 1 percent salt. However, excessive groundwater pumping is believed to diminish pickleweed.

Hydrologic Indicators

| Hydrologic Parameter | Functional Range | Biological Rationale |
|-------------------------|-----------------------|---|
| Water Quantity | | |
| Depth to Groundwater | 1–6 ft (0.3–1.8 m) | Pickleweed, as one type of associated vegetation, is most abundant in areas with a shallow depth to groundwater of 1–6 ft (0.3–1.8 m); the saltmarsh harvest mouse is known to thrive in areas with mixed halophyte vegetation, including pickleweed. |

References

DFW. Salt marsh harvest mouse. Available from

https://nrm.dfg.ca.gov/FileHandler.ashx?DocumentID=2497&inline=1.

Smith KR, Barthman-Thompson L, Gould WR, Mabry KE. 2014. Effects of natural and anthropogenic change on habitat use and movement of endangered salt marsh harvest mice. PLOS ONE. Available from https://doi.org/10.1371/journal.pone.0108739.

Smith KR, Riley MK, Barthman-Thompson L, Woo I, Statham MJ, Estrella S, Kelt DA. 2018. Toward salt marsh harvest mouse recovery: A review. San Francisco Estuary & Watershed Science **16**:2. Available from https://doi.org/10.15447/sfews.2018v16iss2art2.

Sustaita D, Quickert P, Estrella S, Patterson L. Salt marsh harvest mouse demography and habitat use in the Suisun Marsh, California. Journal of Wildlife Management **75**(6):1498–1507.

USEPA. 2013. Salt marsh harvest mouse. Available from https://www.epa.gov/sites/production/files/2013-08/documents/salt-marshharvest-mouse.pdf.

USFWS. 2010. Salt marsh harvest mouse: Five-year review: Summary and evaluation. Available from https://ecos.fws.gov/docs/five-year-review/doc3221.pdf.

Whitaker Jr JO, NatureServe. 2018. *Reithrodontomys raviventris*. The IUCN Red List of Threatened Species 2018: e.T19401A22385344. Available at http://dx.doi.org/10.2305/IUCN.UK.2018-1.RLTS.T19401A22385344.en.

M-14 | San Bernardino Kangaroo Rat

Dipodomys merriami parvus

Protected Status

| Federal | State |
|------------|------------|
| Threatened | Not listed |

Reliance on Groundwater

Indirect. The San Bernardino kangaroo rat may rely on groundwater-dependent vegetation.



Distribution in California

The species is limited to three extant isolated populations found in San Bernardino and Riverside Counties, specifically within the San Jacinto River, Santa Ana River, and Lytle and Cajon Creeks areas.

Habitat

These kangaroo rats live in burrow networks typically found within alluvial fan systems that support alluvial fan scrub vegetation. Highly dynamic alluvial fans comprise a braided network of stream channels and terraces that are often reworked during storm events. Sandy or gravelly soils within the floodplain and in adjacent terrace/upland areas provide suitable habitat for burrowing. There are three phases of alluvial fan sage scrub: pioneer, intermediate, and mature. These phases are influenced by a number of factors, including flooding. The pioneer and intermediate phases support less than 50 percent canopy cover and have been observed to support the highest densities of kangaroo rats. These phases also experience more frequent flooding, which supports more open vegetation. The mature phase rarely experiences flooding and therefore supports dense vegetative cover and lower densities of kangaroo rats. However, the mature phase provides important refugia habitat that supports recolonization of areas that are flooded during storm events.

Associated Vegetation

Seeds and green vegetation provide important food and water sources for this species. Seed caching may enable them to endure temporary shortages of food. Alluvial fan systems and their processes support the habitat the species requires, including associated alluvial fan sage scrub vegetation such as *Eriogonum fasciculatum* (California buckwheat), *Lepidospartum squamatum* (scalebroom), *Eriodictyon crassifolium* (woolly yerba santa), *Eriodictyon trichocalyx* (hairy yerba santa), *Yucca whipplei* (our Lord's candle), *Rhus ovata* (sugar bush), *Rhus integrifolia* (lemonadeberry), *Malosma laurina* (laurel sumac), *Juniperus californicus* (California juniper), *Baccharis salicifolia* (mulefat), *Penstemon spectabilis* (showy penstemon), *Heterotheca villosa* (golden aster), *Eriogonum elongatum* (tall buckwheat), *Encelia farinosa*

(brittle bush), *Opuntia* spp. (prickly pear and cholla), *Adenostoma fasciculatum* (chamise), *Prunus ilicifolia* (holly-leaf cherry), *Quercus* spp. (oak), *Salvia apiana* (white sage), annual forbs, and native or nonnative grasses.

Groundwater-Related Threats

Changing groundwater conditions for groundwater-dependent vegetation that increases exposure to drought stress or causes vegetation dieback can compromise habitat conditions for this species. Lowered groundwater elevations can also reduce flooding, which is necessary for maintaining pioneer and intermediate phases of alluvial fan sage scrub. Periodic flooding maintains open-canopy habitat and associated suitable food resources.

Hydrologic Indicators

This species may be reliant on groundwater-dependent vegetation (e.g., mulefat, oak). Monitoring shallow groundwater levels around groundwater-dependent vegetation could help track this species' habitat condition. Additionally, monitoring plant cover with plots or a normalized difference vegetation index (NDVI) can be useful for diagnosing reduced vegetation production and habitat decline over time.

References

CDFW. 2018. State and federally listed endangered and threatened animals of California. Available from https://nrm.dfg.ca.gov/FileHandler.ashx?DocumentID=109390.

USFWS. 2007. Endangered and threatened wildlife and plants; Revised critical habitat for the San Bernardino kangaroo rat (*Dipodomys merriami parvus*). Proposed rule. Federal Register **72**:33807–33842. Available from https://www.federalregister.gov/documents/2007/06/19/07-2823/endangered-and-threatened-wildlife-and-plants-revised-critical-habitat-for-the-san-bernardino.

M-15 | San Joaquin Kit Fox

Vulpes macrotis mutica

Protected Status

| Federal | State |
|------------|------------|
| Endangered | Threatened |

Reliance on Groundwater

This species has no known reliance on groundwater.



© USFWS Endangered Species, some rights reserved (CC BY 2.0)

Distribution in California

San Joaquin kit foxes are found in the San Joaquin Desert, primarily on the valley floor and surrounding foothills as well as the interior valleys of the coastal ranges. Only ~5 percent of their historical habitat remains.

Habitat

These kit foxes primarily occupy dry grasslands and scrublands/shrublands in the San Joaquin Desert and similar habitats in the interior valleys of the Central California Coastal Ranges. They are a desert-adapted species that prefers sparse grasslands and scrublands/shrublands. Kit foxes are active year-round, are primarily nocturnal, and lives in underground dens. Their prey (kangaroo rats, rabbits, ground squirrels, and insects) is their primary water source.

Associated Vegetation

The San Joaquin kit fox primarily occupies dry grasslands and desert scrub communities in the San Joaquin Desert.

Groundwater-Related Threats

This species has no known reliance on groundwater.

Hydrologic Indicators

This species has no known reliance on groundwater.

References

Cypher BL, Philips SE, Kelly PA. 2013. Quantity and distribution of suitable habitat for endangered San Joaquin kit foxes: conservation implications. Canid Biology & Conservation **16**(7):25–31.

Schwartz MK, Ralls K, Williams DF, Cypher BL, Pilgrim KL, Fleischer RC. 2005. Gene flow among San Joaquin kit fox populations in a severely changed ecosystem. Conservation Genetics **6**:25–37.

USFWS. 1998. Recovery plan for upland species of the San Joaquin Valley, California. Region 1, Portland, Oregon. **Warrick GD,** Cypher BL. 1998. Factors affecting the spatial distribution of a kit fox population. Journal of Wildlife Management **62**:707–717.

Williams DF, Kilburn KS. 1992. The conservation and status of the endemic mammals of the San Joaquin faunal region, California. Pages 329–345 in Williams DF, Byrne S, Rado TA, editors. Endangered and sensitive species of the San Joaquin Valley, California: Their biology, management, and conservation. California Energy Commission, Sacramento.

M-16 | Sierra Nevada Bighorn Sheep

Ovis canadensis sierrae

Protected Status

| Federal | State |
|------------|------------|
| Endangered | Endangered |

Reliance on Groundwater

Indirect. This species is adapted to living in arid climates but relies on groundwater-dependent herbaceous plants and shrubs for sustenance.



© California Department of Fish and Wildlife

Distribution in California

These sheep are found exclusively in the Sierra Nevada. Historically, they inhabited a range that extended from Sonora Pass to Olancha Peak, and westward to the Mineral King region inside Sequoia National Park. Currently, the northernmost populations lie along the eastern boundary of Yosemite National Park, while other herds are found at the southeastern boundary of Sequoia National Park.

Habitat

The species prefers open terrain with rough, rocky, and steep ground. This includes alpine meadows, summit plateaus, and hanging meadows fed by springs. They can thrive in arid conditions and are well-adapted to snowy environments. Segments of all the California populations spend 12 months a year in alpine habitats.

Associated Vegetation

Sierra Nevada bighorn sheep are ruminant herbivores. They forage herbaceous plants and shrubs and will eat the most nutritious food available (usually new plant growth). The specific plant species they eat depends on the season and the location of the sheep.

Groundwater-Related Threats

This species may rely on groundwater-dependent vegetation. Conditions that cause that vegetation to become drought-stressed or die back can adversely affect their forage needs, especially during the dry summer months.

Hydrologic Indicators

Monitoring shallow groundwater levels around groundwater-dependent vegetation could help ensure that these levels are not having an adverse impact on this species' habitat. Additionally, monitoring plant cover with plots or a normalized difference vegetation index (NDVI) can be useful for diagnosing reduced vegetation production and habitat decline over time.

References

DFW. 2018. Sierra Nevada bighorn sheep recovery program. Available from

https://www.wildlife.ca.gov/Conservation/Mammals/Bighorn-Sheep/Sierra-Nevada/Recovery-Program.

DFW. 2019. Sierra Nevada bighorn sheep facts. Available from http://www.dfg.ca.gov/snbs/SheepFacts.html.

M-17 | Sierra Nevada Red Fox

Vulpes vulpes necator

Protected Status

| Federal | State |
|-----------------------|------------|
| Candidate for listing | Threatened |

Reliance on Groundwater

Indirect. The Sierra Nevada red fox is reliant on groundwater-dependent vegetation for its habitat. Groundwater-dependent vegetation within this species' subalpine and alpine meadow habitats, along with other



© Pacific Southwest Region USFWS, some rights reserved (CC BY 2.0)

herbaceous dominated systems, provides critical resources for its prey species (e.g., small mammals and lagomorphs), and thus provides the foxes with critical foraging opportunities.

Distribution in California

This species can be found in two small, distinct populations in California: the eastern slope of the southern Sierra Nevada, and Lassen Volcanic National Park in the southern Cascades.

Habitat

The fox's preferred habitat is *Abies magnifica* (red fir), *pinus contorta* (lodgepole pine), and *Pinus albicaulus* (white bark pine) forests in the subalpine zone and alpine fell-fields of the Sierra Nevada.

Associated Vegetation

This species is associated with Abies magnifica, pinus contorta, and Pinus albicaulus tree types.

Groundwater-Related Threats

Groundwater conditions that do not support groundwater-dependent vegetation within riparian areas and wetlands can threaten this species' habitat.

Hydrologic Indicators

Monitoring shallow groundwater conditions that support riparian- and wetland-associated vegetation can help monitor red fox habitat conditions. Additionally, monitoring plant cover with plots or a normalized difference vegetation index (NDVI) can be useful for diagnosing reduced vegetation production and habitat decline over time.

References

DFW. 2018. Sierra Nevada red fox. Available from https://www.wildlife.ca.gov/conservation/mammals/sierra-nevada-red-fox.

NPS. 2018. Sierra Nevada red fox in Yosemite National Park. Available from

https://www.nps.gov/yose/learn/nature/redfox.htm.

Perrine JD. 2005. Ecology of red fox (*Vulpes vulpes*) in the Lassen Peak region of California, USA. PhD dissertation. University of California, Berkeley. Available at

https://www.sierraforestlegacy.org/Resources/Conservation/SierraNevadaWildlife/SierraNevadaRedFox/RF-Perrine05.pdf.

Sierra Forest Legacy. 2012. Sierra Nevada red fox. Available from

https://www.sierraforestlegacy.org/FC SierraNevadaWildlifeRisk/SierraNevadaRedFox.php#3.

USFWS. 2017. Species profile: Sierra Nevada red fox (*Vulpes vulpes necator*). Available from https://ecos.fws.gov/ecp0/profile/speciesProfile?sld=4252.

M-18 | Stephens' Kangaroo Rat

Dipodomys stephensi

Protected Status

| Federal | State |
|------------|------------|
| Endangered | Threatened |

Reliance on Groundwater

This species has no known reliance on groundwater.

Distribution in California

This species is found in Riverside County and western and central San Diego County. Within



© USFWS Pacific Southwest Region, some rights reserved (CC PDM 1.0)

Riverside County, it lives at Lake Matthews, Lake Skinner/Domenigoni Valley, Motte Rimrock, Potrero Valley, San Jacinto/Lake Perris, Steele Peak, Sycamore Canyon/March Air Force Base, Corona/Norco, and Anza/Cahuilla. Within San Diego County, it can be found at Lake Henshaw, Ramona Grasslands, Rancho Guejito, MCBCP (Camp Pendleton), and Fallbrook.

Habitat

These kangaroo rats live in sparsely vegetated habitats such as open grasslands and scant coastal sage scrub with less than 30 percent perennial cover.

Associated Vegetation

This kangaroo rat is generally found in habitat comprised of herbs such as *Lasthenia* sp. (gold fields) and *Erodium cicutarium* (filaree) and grasses, such as *Vulpea megalura* (foxtail fescue) and *Bromus rubens* (foxtail chess). This species is also found in coastal sage scrub habitat that may include perennial species such as *Encelia farinosa* (encelia), *Artemisia californica* (coastal sagebrush), and *Eriogonum fasciculatum* (California buckwheat). It seems to prefer communities dominated by herbaceous plants with lowdensity grasses.

Groundwater-Related Threats

This species has no known reliance on groundwater.

Hydrologic Indicators

This species has no known reliance on groundwater.

References

DFW. 2019. State and federally listed endangered and threatened animals of California. Available from https://nrm.dfg.ca.gov/FileHandler.ashx?DocumentID=109405.

USFWS. 1997. Draft recovery plan for the Stephens' kangaroo rat. Available from https://ecos.fws.gov/docs/recovery plan/970623.pdf.

USFWS. 2010. Endangered and threatened wildlife and plants; 12-month finding on a petition to remove the Stephens' kangaroo rat from the federal list of endangered and threatened wildlife. Federal Register **75**(160):51204–51223. Available from https://www.federalregister.gov/documents/2010/08/19/2010-20518/endangered-and-threatened-wildlife-and-plants-12-month-finding-on-a-petition-to-remove-the-stephens.

M-19 | Tipton Kangaroo Rat

Dipodomys nitratoides nitratoides

Protected Status

| Federal | State |
|------------|------------|
| Endangered | Endangered |

Reliance on Groundwater

This species has no known reliance on groundwater.



© USFWS Headquarters, some rights reserved (CC BY 2.0)

Distribution in California

Tipton kangaroo rats are found in the San Joaquin Desert, specifically, in approximately a dozen sites in the Tulare Basin. Only about <5 percent of its historical habitat remains.

Habitat

This species, which lives underground in burrow systems, prefers sparse, dry grasslands and arid scrublands/shrublands.

Associated Vegetation

Tipton kangaroo rats are often associated with *Atriplex* spp. (saltbush), *Allenrolfea occidentalis* (iodine bush), and *Suaeda nigra* (bush seepweed).

Groundwater-Related Threats

This species has no known reliance on groundwater.

Hydrologic Indicators

This species has no known reliance on groundwater.

References

Germano DJ, Saslaw LR, Smith PT, Cypher BL. 2013. Survivorship and reproduction of translocated Tipton kangaroo rats in the San Joaquin Valley, California. Endangered Species Research **19**:265–276. DOI: 10.3354/esr00470. **Uptain CE,** Williams DF, Kelley PA, Hamilton LP, Potter MC. 1999. The status of Tipton kangaroo rats and the potential for their recovery. Transactions of the Western Section of the Wildlife Society **35**:1–9. **USFWS.** 1998. Recovery plan for upland species of the San Joaquin Valley, California. USFS, Region 1, Portland, Oregon.

USFWS. 2010. Tipton kangaroo rat (*Dipodomys nitratoides nitratoides*). Five-year review: Summary and evaluation. Available from https://ecos.fws.gov/docs/five-year review/doc3228.pdf

Appendix I. Other Threatened or Endangered Species Relevant to SGMA

Table A1. Crustacean species found within California groundwater basins with state or federal status

| Scientific Name | Common Name | Federal Status | State Status |
|-----------------------------|------------------------------|----------------|--------------|
| Branchinecta conservatio | conservancy fairy shrimp | Endangered | Special |
| Branchinecta longiantenna | longhorn fairy shrimp | Endangered | Special |
| Branchinecta lynchi | vernal pool fairy shrimp | Threatened | Special |
| Branchinecta sandiegonensis | San Diego fairy shrimp | Endangered | Special |
| Lepidurus packardi | vernal pool tadpole shrimp | Endangered | Special |
| Pacifastacus fortis | Shasta crayfish | Endangered | Endangered |
| Streptocephalus woottoni | Riverside fairy shrimp | Endangered | Special |
| Syncaris pacifica | California freshwater shrimp | Endangered | Endangered |

Table A2. Insect species found within California groundwater basins with state or federal status

| Scientific Name | Common Name | Federal Status | State Status |
|-----------------------------------|--|----------------|--------------|
| Apodemia mormo langei | Lange's metalmark butterfly | Endangered | None |
| Callophrys mossii bayensis | San Bruno elfin butterfly | Endangered | None |
| Cicindela ohlone | Ohlone tiger beetle | Endangered | None |
| Desmocerus californicus dimorphus | valley elderberry longhorn beetle Threatened | | None |
| Dinacoma caseyi | Casey's June beetle | Endangered | None |
| Elaphrus viridis | Delta green ground beetle | Threatened | None |
| Euphilotes enoptes smithi | Smith's blue butterfly | Endangered | None |
| Euphydryas editha bayensis | bay checkerspot butterfly Threatened | | None |
| Euphydryas editha quino | Quino checkerspot butterfly Endangered | | None |
| Euproserpinus euterpe | Kern primrose sphinx moth | Threatened | None |

| Scientific Name | Common Name | Federal Status | State Status |
|-------------------------------------|-------------------------------------|----------------|--------------|
| Plebejus icarioides missionensis | mission blue butterfly | Endangered | None |
| Plebejus idas lotis | lotis blue butterfly | Endangered | None |
| Polyphylla barbata | Mount Hermon (=barbate) June beetle | Endangered | None |
| Pseudocopaeodes eunus obscurus | Carson wandering skipper | Endangered | None |
| Rhaphiomidas terminatus abdominalis | Delhi Sands flower-loving fly | Endangered | None |
| Speyeria callippe callippe | callippe silverspot butterfly | Endangered | None |
| Speyeria zerene behrensii | Behren's silverspot butterfly | Endangered | None |
| Speyeria zerene hippolyta | Oregon silverspot butterfly | Threatened | None |
| Speyeria zerene myrtleae | Myrtle's silverspot butterfly | Endangered | None |
| Trimerotropis infantilis | Zayante band-winged grasshopper | Endangered | None |

Table A3. Plant species found within California groundwater basins with state or federal status

| Scientific Name | Common Name | Federal Status | State Status |
|---|-------------------------------|----------------|--------------|
| Acanthomintha ilicifolia | San Diego thorn-mint | Threatened | Endangered |
| Acanthoscyphus parishii var. goodmaniana | Cushenbury oxytheca | Endangered | None |
| Allium munzii | Munz's onion | Endangered | Threatened |
| Alopecurus aequalis var. sonomensis | Sonoma alopecurus | Endangered | None |
| Ambrosia pumila | San Diego ambrosia Endangered | | None |
| Arctostaphylos glandulosa ssp. crassifolia | Del Mar manzanita | Endangered | None |
| Arctostaphylos hookeri ssp. hearstiorum | Hearsts' manzanita | None | Endangered |
| Arctostaphylos morroensis | Morro manzanita | Threatened | None |
| Arctostaphylos myrtifolia | Ione manzanita | Threatened | None |
| Arenaria paludicola | marsh sandwort | Endangered | Endangered |
| Astragalus albens | Cushenbury milk-vetch | Endangered | None |
| Astragalus brauntonii | Braunton's milk-vetch | Endangered | None |

| Scientific Name | Common Name | Federal Status | State Status |
|--|------------------------------------|----------------|--------------|
| Astragalus claranus | Clara Hunt's milk-vetch Endangered | | Threatened |
| Astragalus jaegerianus | Lane Mountain milk-vetch | Endangered | None |
| Astragalus lentiginosus var. coachellae | Coachella Valley milk-vetch | Endangered | None |
| Astragalus lentiginosus var. piscinensis | Fish Slough milk-vetch | Threatened | None |
| Astragalus lentiginosus var. sesquimetralis | Sodaville milk-vetch | None | Endangered |
| Astragalus magdalenae var. peirsonii | Peirson's milk-vetch | Threatened | Endangered |
| Astragalus pycnostachyus var. Ianosissimus | Ventura Marsh milk-vetch | Endangered | Endangered |
| Astragalus tener var. titi | coastal dunes milk-vetch | Endangered | Endangered |
| Astragalus tricarinatus | triple-ribbed milk-vetch | Endangered | None |
| Atriplex coronata var. notatior | San Jacinto Valley crownscale | Endangered | None |
| Atriplex tularensis | Bakersfield smallscale | None | Endangered |
| Berberis nevinii | Nevin's barberry | Endangered | Endangered |
| Blennosperma bakeri | Baker's blennosperma | Endangered | Endangered |
| Brodiaea filifolia | thread-leaved brodiaea | Threatened | Endangered |
| Brodiaea pallida | Chinese Camp brodiaea | Threatened | Endangered |
| Camissonia benitensis | San Benito evening-primrose | Threatened | None |
| Carex lemmonii | Lemmon's sedge | Endangered | |
| Castilleja campestris succulenta | fleshy owl's-clover | Threatened | Endangered |
| Castilleja campestris var. succulenta | succulent owl's-clover | Threatened | Endangered |
| Castilleja cinerea | ash-gray paintbrush | Threatened | None |
| Caulanthus californicus | California jewelflower | Endangered | Endangered |
| Ceanothus ferrisiae | coyote ceanothus Endangered | | None |
| Ceanothus ophiochilus | Vail Lake ceanothus Threatened | | Endangered |
| Chlorogalum purpureum var. purpureum | Santa Lucia purple amole | Threatened | None |
| Chlorogalum purpureum var. reductum | Camatta Canyon amole | Threatened | Rare |

| Scientific Name | Common Name | Federal Status | State Status |
|--------------------------------------|------------------------------------|------------------------|--------------|
| Chloropyron maritimum ssp. maritimum | salt marsh bird's-beak | Endangered | Endangered |
| Chloropyron molle ssp. molle | soft salty bird's-beak | Endangered | Rare |
| Chloropyron palmatum | palmate-bracted bird's-beak | Endangered | Special |
| Chorizanthe howellii | Howell's spineflower | Endangered | Threatened |
| Chorizanthe parryi var. fernandina | San Fernando Valley spineflower | Proposed Threatened | Endangered |
| Chorizanthe pungens var. hartwegiana | Ben Lomond spineflower | Endangered | None |
| Chorizanthe pungens var. pungens | Monterey spineflower | Threatened | None |
| Chorizanthe robusta var. hartwegii | Scotts Valley spineflower | Endangered | None |
| Chorizanthe robusta var. robusta | robust spineflower | Endangered | None |
| Chorizanthe valida | Sonoma spineflower | Endangered | Endangered |
| Cirsium fontinale var. fontinale | fountain thistle | Endangered | Endangered |
| Cirsium fontinale var. obispoense | Chorro Creek bog thistle | Endangered | Endangered |
| Cirsium hydrophilum var. hydrophilum | Suisun thistle | Endangered | Special |
| Cirsium rhothophilum | surf thistle | None | Threatened |
| Cirsium scariosum var. loncholepis | La Graciosa thistle | Endangered | Threatened |
| Clarkia speciosa ssp. immaculata | Pismo clarkia | Endangered | Rare |
| Cordylanthus rigidus ssp. littoralis | seaside bird's-beak | None | Endangered |
| Deinandra conjugens | Otay tarplant | Threatened | Endangered |
| Deinandra increscens ssp. villosa | Gaviota tarplant | Endangered | Endangered |
| Deinandra mohavensis | Mojave tarplant | None | Endangered |
| Delphinium bakeri | Baker's larkspur Endangered | | Endangered |
| Delphinium luteum | golden larkspur Endangered | | Rare |
| Diplacus vandenbergensis | Vandenberg monkeyflower Endangered | | None |
| Dithyrea maritima | beach spectaclepod None | | Threatened |
| Dodecahema leptoceras | slender-horned spineflower | Endangered | Endangered |
| Dudleya abramsii ssp. setchellii | Santa Clara Valley dudleya | Endangered | None |

| Scientific Name | Common Name | Federal Status | State Status |
|--|--|----------------------------|--------------|
| Enceliopsis nudicaulis var. corrugata | Ash Meadows daisy | Threatened | None |
| Eremalche parryi ssp. kernensis | Kern mallow | Endangered | None |
| Eremogone ursina | Big Bear Valley sandwort | Threatened | None |
| Eriastrum densifolium ssp. sanctorum | Santa Ana River woollystar | Endangered | Endangered |
| Erigeron parishii | Parish's daisy | Threatened | None |
| Eriogonum apricum var. apricum | lone buckwheat | Endangered | Endangered |
| Eriogonum kennedyi var. austromontanum | southern mountain buckwheat | Threatened | None |
| Eriogonum ovalifolium var. vineum | Cushenbury buckwheat | Endangered | None |
| Eryngium racemosum | Delta coyote-thistle | None | Endangered |
| Erysimum capitatum var. angustatum | Contra Costa wallflower | Endangered | Endangered |
| Erysimum menziesii | Menzies' wallflower | Endangered | Endangered |
| Erysimum teretifolium | Santa Cruz wallflower | Endangered | Endangered |
| Euphorbia hooveri | Hoover's spurge Threatened | | None |
| Fremontodendron mexicanum | Mexican flannelbush | Endangered | Rare |
| Fritillaria roderickii | Roderick's fritillary | Roderick's fritillary None | |
| Gilia tenuiflora ssp. arenaria | Monterey gilia | Endangered | Threatened |
| Gratiola heterosepala | Boggs Lake hedge-hyssop | None | Endangered |
| Grindelia fraxinipratensis | Ash Meadows gumplant | Threatened | None |
| Helianthus niveus ssp. tephrodes | Algodones Dunes sunflower | None | Endangered |
| Helminthoglypta walkeriana | Morro shoulderband (=banded dune) snail Endangered | | None |
| Hesperocyparis abramsiana var. abramsiana | Santa Cruz cypress Threatened | | Endangered |
| Hesperolinon congestum | Marin western flax Threatened | | Threatened |
| Hesperolinon didymocarpum | Lake County western flax None | | Endangered |
| Holocarpha macradenia | Santa Cruz tarplant | Threatened | Endangered |

| Scientific Name | Common Name | Federal Status | State Status |
|---|---------------------------------|----------------|--------------|
| Lasthenia burkei | Burke's goldfields | Endangered | Endangered |
| Lasthenia conjugens | Contra Costa goldfields | Endangered | Special |
| Layia carnosa | beach layia | Endangered | Endangered |
| Lessingia germanorum | San Francisco lessingia | Endangered | Endangered |
| Lilium occidentale | western lily | Endangered | Endangered |
| Lilium pardalinum ssp. pitkinense | Pitkin marsh lily | Endangered | Endangered |
| Limnanthes floccosa californica | Shippee meadowfoam | Endangered | Endangered |
| Limnanthes floccosa ssp. californica | Butte County meadowfoam | Endangered | Endangered |
| Limnanthes vinculans | Sebastopol meadowfoam | Endangered | Endangered |
| Lupinus milo-bakeri | Milo Baker's lupine | None | Threatened |
| Lupinus nipomensis | Nipomo Mesa Iupine | Endangered | Endangered |
| Lupinus tidestromii | Tidestrom's lupine | Endangered | Endangered |
| Monardella viminea | willowy monardella | Endangered | Endangered |
| Monolopia congdonii | San Joaquin woollythreads | Endangered | None |
| Nasturtium gambelii | Gamble's yellocress | Endangered | Threatened |
| Navarretia fossalis | spreading navarretia | Threatened | Special |
| Navarretia leucocephala ssp. pauciflora | few-flowered navarretia | Endangered | Threatened |
| Navarretia leucocephala ssp. plieantha | many-flowered navarretia | Endangered | Endangered |
| Neostapfia colusana | Colusa grass | Threatened | Endangered |
| Nitrophila mohavensis | Amargosa niterwort | Endangered | Endangered |
| Oenothera californica ssp. eurekensis | Eureka Dunes evening-primrose | Endangered | Rare |
| Oenothera deltoides ssp. howellii | Antioch Dunes evening-primrose | Endangered | Endangered |
| Opuntia basilaris var. treleasei | Bakersfield cactus | Endangered | Endangered |
| Orcuttia californica | California orcutt grass | Endangered | Endangered |
| Orcuttia inaequalis | San Joaquin Valley orcutt grass | Threatened | Endangered |
| Orcuttia pilosa | hairy orcutt grass | Endangered | Endangered |

| Scientific Name | Common Name | Federal Status | State Status |
|---------------------------------|--|----------------|--------------|
| Orcuttia tenuis | slender orcutt grass Threatened | | Endangered |
| Orcuttia viscida | Sacramento orcutt grass | Endangered | Endangered |
| Pentachaeta bellidiflora | white-rayed pentachaeta | Endangered | Endangered |
| Pentachaeta lyonii | Lyon's pentachaeta | Endangered | Endangered |
| Physaria kingii ssp. bernardina | San Bernardino Mountains bladderpod | Endangered | None |
| Piperia yadonii | Yadon's rein orchid | Endangered | None |
| Plagiobothrys strictus | Calistoga popcornflower | Endangered | Threatened |
| Pleuropogon hooverianus | North Coast false semaphore grass | None | Threatened |
| Poa atropurpurea | San Bernardino blue grass | Endangered | None |
| Poa napensis | Napa blue grass | Endangered | Endangered |
| Pogogyne nudiuscula | Otay mesamint | Endangered | Endangered |
| Pseudobahia bahiifolia | Hartweg's golden sunburst | Endangered | Endangered |
| Pseudobahia peirsonii | San Joaquin adobe sunburst Threatened | | Endangered |
| Rorippa subumbellata | Tahoe yellowcress Candidate | | Endangered |
| Sedella leiocarpa | Lake County mock stonecrop Endangered | | Endangered |
| Sidalcea covillei | Owens Valley checkerbloom None | | Endangered |
| Sidalcea keckii | Keck's checkerbloom | Endangered | None |
| Sidalcea oregana ssp. valida | Kenwood Marsh checkerbloom | Endangered | Endangered |
| Sidalcea oregana valida | Kenwood Marsh checker-mallow | Endangered | Endangered |
| Sidalcea pedata | pedate checker-mallow | Endangered | Endangered |
| Suaeda californica | California sea-blite | Endangered | Special |
| Swallenia alexandrae | Eureka Valley dune grass | Endangered | Rare |
| Taraxacum californicum | California dandelion Endangered | | None |
| Thelypodium stenopetalum | slender-petaled thelypodium Endangered | | Endangered |
| Trifolium amoenum | two-fork clover Endangered | | None |
| Tuctoria greenei | Green's awnless orcutt grass | Endangered | Rare |

| Scientific Name | Common Name | Federal Status | State Status |
|--------------------|------------------------|----------------|--------------|
| Tuctoria mucronata | mucronate orcutt grass | Endangered | Endangered |

Appendix II. Species of Special Concern

| Colombia Nome | Common None | Protected Status | | Groundwater- |
|---------------------------------------|--------------------------------------|------------------|-------------------------|--------------|
| Scientific Name | Common Name | Federal | State | Dependent |
| | Amphib | ians | | |
| Ambystoma macrodactylum sigillatum | southern long-toed salamander | None | None | |
| Anaxyrus californicus | arroyo toad | Endangered | None | |
| Anaxyrus canorus | Yosemite toad | Threatened | None | |
| Aneides flavipunctatus niger | Santa Cruz black salamander | None | None | |
| Ascaphus truei | Pacific tailed frog | None | None | |
| Batrachoseps campi | Inyo Mountains slender salamander | None | None | |
| Batrachoseps minor | lesser slender salamander | None | None | |
| Batrachoseps relictus | relictual slender salamander | None | None | |
| Dicamptodon ensatus | California giant salamander | None | None | |
| Incilius alvarius | Sonoran Desert toad | None | None | |
| Lithobates pipiens | northern leopard frog | None | None | |
| Lithobates yavapaiensis | lowland leopard frog | None | None | |
| Rana aurora | northern red-legged frog | None | None | |
| Rana boylii | foothill yellow-legged frog | None | Candidate Threatened | |
| Rana cascadae | Cascades frog | None | Candidate Endangered | |
| Rana draytonii | California red-legged frog | Threatened | None | |
| Rana pretiosa | Oregon spotted frog | Threatened | None | |
| Rhyacotriton variegatus | southern torrent salamander | None | None | |
| Scaphiopus couchii | Couch's spadefoot | None | None | |
| Spea hammondii | western spadefoot | None | None | |

| | | Protecte | Protected Status | |
|---|--|------------|------------------|-----------|
| Scientific Name | Common Name | Federal | State | Dependent |
| Taricha rivularis | red-bellied newt | None | None | |
| Taricha torosa | Coast Range newt | None | None | |
| | Birds | | , | |
| Accipiter gentilis | northern goshawk | None | None | |
| Agelaius phoeniceus aciculatus | Kern red-winged blackbird | None | None | |
| Agelaius tricolor | tricolored blackbird | None | Threatened | |
| Aimophila ruficeps obscura | Santa Cruz Island rufous- crowned sparrow | None | None | |
| Ammodramus savannarum | grasshopper sparrow | None | None | |
| Anser albifrons elgasi | tule greater white-fronted goose | None | None | |
| Antigone canadensis canadensis | lesser sandhill crane | None | None | |
| Artemisiospiza belli clementeae | San Clemente sage sparrow | Threatened | None | |
| Asio flammeus | short-eared owl | None | None | |
| Asio otus | long-eared owl | None | None | |
| Athene cunicularia | burrowing owl | None | None | |
| Aythya americana | redhead | None | None | |
| Branta bernicla | brant | None | None | |
| Bucephala islandica | Barrow's goldeneye | None | None | |
| Callipepla californica catalinensis | Catalina California quail | None | None | |
| Campylorhynchus brunneicapillus sandiegensis | coastal cactus wren | None | None | |
| Centrocercus urophasianus | greater sage-grouse | None | None | |
| Chaetura vauxi | Vaux's swift | None | None | |

| Coloral Co Albana | Common Norma | Protected Status | | Groundwater- |
|------------------------------------|-------------------------------------|------------------|-------|--------------|
| Scientific Name | Common Name | Federal | State | Dependent |
| Charadrius alexandrinus nivosus | western snowy plover | Threatened | None | |
| Charadrius montanus | mountain plover | None | None | |
| Chlidonias niger | black tern | None | None | |
| Circus hudsonius | northern harrier | None | None | |
| Cistothorus palustris clarkae | Clark's marsh wren | None | None | |
| Contopus cooperi | olive-sided flycatcher | None | None | |
| Coturnicops noveboracensis | yellow rail | None | None | |
| Cypseloides niger | black swift | None | None | |
| Dendragapus fuliginosus howardi | Mount Pinos sooty grouse | None | None | |
| Dendrocygna bicolor | fulvous whistling-duck | None | None | |
| Fratercula cirrhata | tufted puffin | None | None | |
| Gavia immer | common loon | None | None | |
| Gelochelidon nilotica | gull-billed tern | None | None | |
| Geothlypis trichas sinuosa | saltmarsh common yellowthroat | None | None | |
| Histrionicus histrionicus | harlequin duck | None | None | |
| Icteria virens | yellow-breasted chat | None | None | |
| Ixobrychus exilis | least bittern | None | None | |
| Lanius ludovicianus | loggerhead shrike | None | None | |
| Lanius ludovicianus anthonyi | island loggerhead shrike | None | None | |
| Lanius ludovicianus mearnsi | San Clemente loggerhead shrike | Endangered | None | |
| Melospiza melodia | song sparrow ("Modesto" population) | None | None | |
| Melospiza melodia graminea | Channel Island song sparrow | None | None | |
| Melospiza melodia maxillaris | Suisun song sparrow | None | None | |

| | | Protected Status | | | Groundwater- |
|--|--------------------------------|------------------|-------|-----------|--------------|
| Scientific Name | Common Name | Federal | State | Dependent | |
| Melospiza melodia pusillula | Alameda song sparrow | None | None | | |
| Melospiza melodia samuelis | San Pablo song sparrow | None | None | | |
| Mycteria americana | wood stork | None | None | | |
| Oceanodroma furcata | fork-tailed storm-petrel | None | None | | |
| Oceanodroma homochroa | ashy storm-petrel | None | None | | |
| Oceanodroma melania | black storm-petrel | None | None | | |
| Oreothlypis luciae | Lucy's warbler | None | None | | |
| Passerculus sandwichensis alaudinus | Bryant's savannah sparrow | None | None | | |
| Passerculus sandwichensis rostratus | large-billed savannah sparrow | None | None | | |
| Pelecanus erythrorhynchos | American white pelican | None | None | | |
| Phoebastria albatrus | short-tailed albatross | Endangered | None | | |
| Pipilo maculatus clementae | San Clemente spotted towhee | None | None | | |
| Piranga rubra | summer tanager | None | None | | |
| Polioptila californica californica | coastal California gnatcatcher | Threatened | None | | |
| Pooecetes gramineus affinis | Oregon vesper sparrow | None | None | | |
| Progne subis | purple martin | None | None | | |
| Ptychoramphus aleuticus | Cassin's auklet | None | None | | |
| Pyrocephalus rubinus | vermilion flycatcher | None | None | | |
| Rynchops niger | black skimmer | None | None | | |
| Setophaga petechia | yellow warbler | None | None | | |
| Setophaga petechia sonorana | Sonoran yellow warbler | None | None | | |
| Strix occidentalis occidentalis | California spotted owl | None | None | | |
| Thryomanes bewickii leucophrys | San Clemente Bewick's wren | None | None | | |

| 0.1 100 11 | | Protected Status | | Groundwater- |
|---|-------------------------------|------------------|-------|--------------|
| Scientific Name | Common Name | Federal | State | Dependent |
| Toxostoma bendirei | Bendire's thrasher | None | None | |
| Toxostoma crissale | Crissal thrasher | None | None | |
| Toxostoma lecontei | Le Conte's thrasher | None | None | |
| Tympanuchus phasianellus columbianus | Columbian sharp-tailed grouse | None | None | |
| Vireo huttoni unitti | Catalina Hutton's vireo | None | None | |
| Vireo vicinior | gray vireo | None | None | |
| Xanthocephalus xanthocephalus | yellow-headed blackbird | None | None | |
| | Fish | | , | |
| Acipenser medirostris | green sturgeon | Threatened | None | |
| Acipenser transmontanus | white sturgeon | None | None | |
| Archoplites interruptus | Sacramento perch | None | None | |
| Catostomus fumeiventris | Owens sucker | None | None | |
| Catostomus occidentalis lacusanserinus | Goose Lake sucker | None | None | |
| Catostomus platyrhynchus | mountain sucker | None | None | |
| Catostomus snyderi | Klamath largescale sucker | None | None | |
| Cottus gulosus | riffle sculpin | None | None | |
| Cottus klamathensis klamathensis | Upper Klamath marbled sculpin | None | None | |
| Cottus klamathensis macrops | bigeye marbled sculpin | None | None | |
| Cottus klamathensis polyporus | Lower Klamath marbled sculpin | None | None | |
| Cyprinodon nevadensis amargosae | Amargosa pupfish | None | None | Yes |
| Cyprinodon nevadensis nevadensis | Saratoga Springs pupfish | None | None | Yes |

| 0 1 115 11 | | Protected Status | | (arn) | Groundwater- |
|-------------------------------------|--------------------------------------|------------------|-------|-----------|--------------|
| Scientific Name | Common Name | Federal | State | Dependent | |
| Cyprinodon nevadensis shoshone | Shoshone pupfish | None | None | Yes | |
| Cyprinodon salinus salinus | Salt Creek pupfish | None | None | Yes | |
| Entosphenus folletti | Northern California brook lamprey | None | None | | |
| Entosphenus hubbsi | Kern brook lamprey | None | None | | |
| Entosphenus lethophagus | Pit-Klamath brook lamprey | None | None | | |
| Entosphenus similis | Klamath River lamprey | None | None | | |
| Entosphenus tridentatus | Pacific lamprey | None | None | | |
| Entosphenus tridentatus ssp. | Goose Lake lamprey | None | None | | |
| Eucyclogobius newberryi | tidewater goby | Endangered | None | | |
| Gila coerulea | blue chub | None | None | | |
| Gila orcuttii | arroyo chub | None | None | | |
| Hysterocarpus traskii lagunae | Clear Lake tule perch | None | None | | |
| Hysterocarpus traskii pomo | Russian River tule perch | None | None | | |
| Lampetra ayresii | river lamprey | None | None | | |
| Lavinia exilicauda exilicauda | Sacramento hitch | None | None | | |
| Lavinia exilicauda harengus | Pajaro/Salinas hitch | None | None | | |
| Lavinia symmetricus mitrulus | pit roach | None | None | | |
| Lavinia symmetricus navarroensis | Navarro roach | None | None | | |
| Lavinia symmetricus parvipinnis | Gualala roach | None | None | | |
| Lavinia symmetricus ssp. 1 | San Joaquin roach | None | None | | |
| Lavinia symmetricus ssp. 2 | Tomales roach | None | None | | |
| Lavinia symmetricus ssp. 3 | Red Hills roach | None | None | | |
| Lavinia symmetricus ssp. 4 | Russian River roach: Clear Lake | None | None | | |

| | | Protected Status | | Groundwater- |
|--|---|------------------|-------------------------|--------------|
| Scientific Name | Common Name | Federal | State | Dependent |
| Lavinia symmetricus subditus | Monterey roach | None | None | |
| Mylopharodon conocephalus | hardhead | None | None | |
| Oncorhynchus clarkii clarkii | coast cutthroat trout | None | None | |
| Oncorhynchus mykiss aguabonita | California golden trout | None | None | |
| Oncorhynchus mykiss aquilarum | Eagle Lake rainbow trout | None | None | |
| Oncorhynchus mykiss gilberti | Kern River rainbow trout | None | None | |
| Oncorhynchus mykiss irideus pop. 1 | steelhead: Klamath Mountains Province Distinct Population Segment | None | None | |
| Oncorhynchus mykiss irideus pop. 36 | summer-run steelhead trout | None | None | |
| Oncorhynchus mykiss ssp. 1 | Goose Lake redband trout | None | None | |
| Oncorhynchus mykiss ssp. 2 | McCloud River redband trout | None | None | |
| Oncorhynchus tshawytscha pop. 13 | Chinook salmon: Central Valley fall/late fall-run ESU | None | None | |
| Oncorhynchus tshawytscha pop. 30 | Chinook salmon: upper Klamath and Trinity Rivers ESU | None | Candidate Endangered | |
| Pogonichthys macrolepidotus | Sacramento splittail | None | None | |
| Prosopium williamsoni | mountain whitefish | None | None | |
| Rhinichthys osculus ssp. 1 | Amargosa Canyon speckled dace | None | None | Yes |
| Rhinichthys osculus ssp. 2 | Owens speckled dace | None | None | Yes |
| Rhinichthys osculus ssp. 3 | Santa Ana speckled dace | None | None | |
| Rhinichthys osculus ssp. 5 | Long Valley speckled dace | None | None | Yes |
| Siphateles bicolor pectinifer | Lahontan Lake tui chub | None | None | |
| Siphateles bicolor ssp. 1 | Eagle Lake tui chub | None | None | |
| Siphateles bicolor thalassinus | Goose Lake tui chub | None | None | |

| | | Protected Status | | | Groundwater- |
|---------------------------------------|--|------------------|-------|-----------|--------------|
| Scientific Name | Common Name | Federal | State | Dependent | |
| Siphateles bicolor vaccaceps | Cow Head tui chub | None | None | | |
| | Mamm | als | | | |
| Antrozous pallidus | pallid bat | None | None | | |
| Aplodontia rufa californica | Sierra Nevada mountain beaver | None | None | | |
| Aplodontia rufa nigra | Point Arena mountain beaver | Endangered | None | | |
| Aplodontia rufa phaea | Point Reyes mountain beaver | None | None | | |
| Arborimus albipes | white-footed vole | None | None | | |
| Arborimus pomo | Sonoma tree vole | None | None | | |
| Brachylagus idahoensis | pygmy rabbit | None | None | | |
| Chaetodipus californicus femoralis | Dulzura pocket mouse | None | None | | |
| Chaetodipus fallax fallax | Northwestern San Diego pocket mouse | None | None | | |
| Chaetodipus fallax pallidus | pallid San Diego pocket mouse | None | None | | |
| Choeronycteris mexicana | Mexican long-tongued bat | None | None | | |
| Corynorhinus townsendii | Townsend's big-eared bat | None | None | | |
| Dipodomys californicus eximius | Marysville California kangaroo rat | None | None | | |
| Dipodomys merriami parvus | San Bernardino kangaroo rat | Endangered | None | | |
| Dipodomys nitratoides brevinasus | short-nosed kangaroo rat | None | None | | |
| Dipodomys venustus elephantinus | big-eared kangaroo rat | None | None | | |
| Euderma maculatum | spotted bat | None | None | | |
| Eumetopias jubatus | Steller (=northern) sea-lion | Delisted | None | | |
| Eumops perotis californicus | western mastiff bat | None | None | | |

| Colombia Norma | Common Name | Protected Status | | | Groundwater- |
|--|---|------------------|------------|-----------|--------------|
| Scientific Name | Common Name | Federal | State | Dependent | |
| Glaucomys oregonensis californicus | San Bernardino flying squirrel | None | None | | |
| Lasiurus blossevillii | western red bat | None | None | | |
| Lasiurus xanthinus | western yellow bat | None | None | | |
| Leptonycteris yerbabuenae | lesser long-nosed bat | Delisted | None | | |
| Lepus americanus klamathensis | Oregon snowshoe hare | None | None | | |
| Lepus americanus tahoensis | Sierra Nevada snowshoe hare | None | None | | |
| Lepus californicus bennettii | San Diego black-tailed jackrabbit | None | None | | |
| Lepus townsendii townsendii | western white-tailed jackrabbit | None | None | | |
| Lontra canadensis sonora | Southwestern river otter | None | None | | |
| Macrotus californicus | California leaf-nosed bat | None | None | | |
| Martes caurina humboldtensis | Humboldt marten | None | Endangered | | |
| Microtus californicus mohavensis | Mohave river vole | None | None | | |
| Microtus californicus sanpabloensis | San Pablo vole | None | None | | |
| Microtus californicus stephensi | south coast marsh vole | None | None | | |
| Microtus californicus vallicola | Owens Valley vole | None | None | | |
| Myotis occultus | Arizona myotis | None | None | | |
| Myotis velifer | cave myotis | None | None | | |
| Neotoma fuscipes annectens | San Francisco dusky-footed woodrat | None | None | | |
| Neotoma fuscipes riparia | riparian (=San Joaquin Valley) woodrat | Endangered | None | | |
| Neotoma lepida intermedia | San Diego desert woodrat | None | None | | |

| 0.1 | | Protected Status | | Ground | Groundwater- |
|---|---|------------------|------------|-----------|--------------|
| Scientific Name | Common Name | Federal | State | Dependent | |
| Neotoma macrotis luciana | Monterey dusky-footed woodrat | None | None | | |
| Nyctinomops femorosaccus | pocketed free-tailed bat | None | None | | |
| Nyctinomops macrotis | big free-tailed bat | None | None | | |
| Onychomys torridus ramona | southern grasshopper mouse | None | None | | |
| Onychomys torridus tularensis | Tulare grasshopper mouse | None | None | | |
| Pekania pennanti | fisher: West Coast Distinct Population Segment | None | Threatened | | |
| Perognathus alticola alticola | white-eared pocket mouse | None | None | | |
| Perognathus alticola inexpectatus | Tehachapi pocket mouse | None | None | | |
| Perognathus inornatus psammophilus | Salinas pocket mouse | None | None | | |
| Perognathus longimembris bangsi | Palm Springs pocket mouse | None | None | | |
| Perognathus longimembris brevinasus | Los Angeles pocket mouse | None | None | | |
| Perognathus longimembris internationalis | Jacumba pocket mouse | None | None | | |
| Perognathus longimembris pacificus | Pacific pocket mouse | Endangered | None | | |
| Peromyscus maniculatus anacapae | Anacapa Island deer mouse | None | None | | |
| Peromyscus maniculatus clementis | San Clemente deer mouse | None | None | | |
| Puma concolor browni | Yuma mountain lion | None | None | | |
| Scapanus latimanus parvus | Alameda Island mole | None | None | | |
| Sigmodon arizonae plenus | Colorado River cotton rat | None | None | | |
| Sigmodon hispidus eremicus | Yuma hispid cotton rat | None | None | | |

| | | Protected Status | | Groundwater- |
|--|---|------------------|-------|--------------|
| Scientific Name | Common Name | Federal | State | Dependent |
| Sorex lyelli | Mount Lyell shrew | None | None | |
| Sorex ornatus relictus | Buena Vista Lake ornate shrew | Endangered | None | |
| Sorex ornatus salarius | Monterey shrew | None | None | |
| Sorex ornatus salicornicus | Southern California saltmarsh shrew | None | None | |
| Sorex ornatus sinuosus | Suisun shrew | None | None | |
| Sorex ornatus willetti | Santa Catalina shrew | None | None | |
| Sorex vagrans halicoetes | salt-marsh wandering shrew | None | None | |
| Spilogale gracilis amphiala | Channel Islands spotted skunk | None | None | |
| Taxidea taxus | American badger | None | None | |
| Xerospermophilus tereticaudus chlorus | Palm Springs round-tailed ground squirrel | None | None | |
| Zapus trinotatus orarius | Point Reyes jumping mouse | None | None | |
| | Reptil | es | | |
| Anniella alexanderae | Temblor legless lizard | None | None | |
| Anniella campi | Southern Sierra legless lizard | None | None | |
| Anniella grinnelli | Bakersfield legless lizard | None | None | |
| Anniella pulchra | Northern California legless lizard | None | None | |
| Anniella sp. | California legless lizard | None | None | |
| Anniella stebbinsi | Southern California legless lizard | None | None | |
| Arizona elegans occidentalis | California glossy snake | None | None | |
| Aspidoscelis tigris stejnegeri | coastal whiptail | None | None | |
| Coleonyx variegatus abbotti | San Diego banded gecko | None | None | |
| Crotalus ruber | red-diamond rattlesnake | None | None | |
| Diadophis punctatus regalis | regal ringneck snake | None | None | |

| Scientific Name | Common Name | Protected Status | | | Groundwater- |
|-----------------------------------|---------------------------------------|------------------|-------|-----------|--------------|
| Scientific Name | Common Name | Federal | State | Dependent | |
| Elgaria panamintina | Panamint alligator lizard | None | None | | |
| Emys marmorata | western pond turtle | None | None | Yes | |
| Gambelia copeii | Cope's leopard lizard | None | None | | |
| Heloderma suspectum cinctum | banded Gila monster | None | None | | |
| Kinosternon sonoriense | Sonoran mud turtle | None | None | | |
| Masticophis flagellum ruddocki | San Joaquin coachwhip | None | None | | |
| Masticophis fuliginosus | Baja California coachwhip | None | None | | |
| Phrynosoma blainvillii | coast horned lizard | None | None | | |
| Phrynosoma mcallii | flat-tailed horned lizard | None | None | | |
| Salvadora hexalepis virgultea | coast patch-nosed snake | None | None | | |
| Thamnophis hammondii | two-striped garter snake | None | None | | |
| Thamnophis sirtalis pop. 1 | south coast garter snake | None | None | | |
| Uma notata | Colorado desert fringe-toed lizard | None | None | | |
| Uma scoparia | Mojave fringe-toed lizard | None | None | | |
| Xantusia gracilis | sandstone night lizard | None | None | | |
| Xantusia vigilis sierrae | Sierra night lizard | None | None | | |

